



Solihull Accessibility Mapping

Methodology Report

Solihull Metropolitan Borough Council

September 2020





Notice

This document and its contents have been prepared and are intended solely as information for Solihull Metropolitan Borough Council and use in relation to Solihull Accessibility Mapping.

Atkins Limited assumes no responsibility to any other party in respect of or arising out of or in connection with this document and/or its contents.

This document has 105 pages including the cover.

Document history

Revision	Purpose	Originated	Checked	Reviewed	Authorised	Date
Rev 1.0	Draft Report	CR	TR	TC	TC	31/07/20
Rev 2.0	Final Report	CR	TR	TC	TC	07/09/20

Client signoff


Client	SMBC
Project	Solihull Accessibility Mapping
Job number	5168886
Client signature / date	





Contents

Chap	oter		Page
1. 1.1. 1.2. 1.3.	'	pund	5 5 8 8
2. 2.1. 2.2. 2.3. 2.4. 2.5. 2.6. 2.7.	Introduc Walking Prepara Access Access	Network ation of Isochrones to Local Amenities to Bus Services to Rail Services	9 9 9 10 10 11
3. 3.1. 3.2. 3.3. 3.4.	Introduc Prepara	nal Bus Services Criteria	12 12 12 12 13
4. 4.1. 4.2. 4.3. 4.4.	 Introduction Points of Access Accessibility Assessment 		14 14 14 14 15
5. 5.1. 5.2.	Summa Summa Conclus		17 17 17
Appel A.1. A.2. A.3. A.4. A.5.	-	geries Schools Stations	19 19 24 26 29 31
Appe	ndix B.	2013 SLP Map Outputs	61
Appe	ndix C.	Relaxation Map Outputs	69
Appe	ndix D.	Points of Access Map	83
Appe	ndix E.	Accessibility Summary Spreadsheet	85
Apper F.1. F.2.		Accessibility Assessment Maps Banding of Accessibility Scores g of Accessibility Scores	101 101 103



Tables

Table 1-1 - SMBC Sites (2020)	5
Table 2-1 - Isochrone Bands for Each Facility	10
Table 2-2 - Criteria for Data Extracted from TRACC	11
Table 3-1 - Isochrone Bands for Each Facility	12
Table 3-2 - Criteria for Data Excluded from TRACC	12
Table 4-1 - Scoring for Accessibility to Local Facilities	14
Table 4-2 - Scoring for Accessibility to Public Transport Services	15





1. Introduction

1.1. Background

The Solihull Local Plan (SLP), adopted in December 2013, sets out a long-term spatial vision for how the Borough of Solihull will develop sustainably between 2011 and 2028. It focuses on twenty-one core policies to deliver the spatial strategy. Policy P7 (Accessibility and Ease of Access) identifies a range of accessibility criteria that new developments are expected to meet, in order to focus development in the most accessible locations, enhance existing levels of accessibility and promote ease of access. The accessibility criteria for proposed housing developments are set out as follows:

- Within an 800m walk distance of a primary school, doctor's surgery and food shop offering a range of fresh food; and
- Within a 400m walk distance of a bus stop served by a commercial high frequency bus services (daytime frequency of 15 minutes or better) providing access to local and regional employment and retail centres; and/or
- Within an 800m walk distance of a rail station providing high frequency services (three or more per hour during peak periods) to local and regional employment or retail centres.

Atkins was commissioned by Solihull Metropolitan Borough Council (SMBC) in 2015 to review the accessibility criteria in relation to accessibility to local facilities and public transport infrastructure. The purpose of this work was to inform the evidence base for the SLP review. A systematic approach was adopted whereby consideration was given initially to areas of the Borough which met the Policy P7 criteria set out in the 2013 SLP. A further assessment was undertaken whereby relaxations to the Policy P7 criteria were also considered.

In 2019, SMBC commissioned Atkins to undertake a review of 294 sites put forward as part of the SLP 'call for sites' against the Policy P7 criteria. In July 2020, SMBC commissioned Atkins to update the 2019 assessment, taking into account new sites which have been put forward for review and changes to some of the 294 sites assessed previously. The 2020 commission assesses 30 new sites and 23 amended sites from the previous commission (2019) against the Policy P7 criteria. These sites have then been compared against the 271 sites which have remained unchanged from the 2019 assessment. Therefore, a total of 324 sites have been included within the overall assessment.

The 30 new sites and 23 amended sites which SMBC have commissioned Atkins to assess are outlined in Table 1-1.

Table 1-1 - SMBC Sites (2020)

Site Reference	Site Name	Site Type
500	Land at Balsall Common	New Site
501	Land to the north Lugtrout Lane	New Site
503	Land off Stratford Road	New Site
506	227 Lugtrout Lane	New Site
507	40 Houndsfield Lane	New Site
508	Rear 571 Tanworth Lane	New Site
509	44 Houndsfield Lane	New Site





Site Reference	Site Name	Site Type
510	160 Tilehouse Lane	New Site
511	Stoneycroft Wootton Green Lane	New Site
514	52 Houndsfield Lane	New Site
515	573/ rear of 575 Tanworth Lane	New Site
516	Land off Arden Drive	New Site
517	166 Tilehouse Lane	New Site
518	Nevin 136 Dorridge Road	New Site
519	168 Tilehouse Lane	New Site
520	46 Houndsfield Lane	New Site
521	158 Tilehouse Lane	New Site
522	Land SE of Meriden	New Site
523	Land rear 32 Creynolds Lane	New Site
525	Land Darley Green Road	New Site
531	Land at Braggs Farm Lane	New Site
533	Land adj. 237 Tythe Barn Lane	New Site
535	Cleobury Lane - WM21924	New Site
536	Cleobury Lane - WM12915	New Site
537	Cleobury Lane - WM47626	New Site
538	The Yew Tree	New Site
539	Land West of Church Lane	New Site
552	Land at Warwick Road	New Site
558	Blossomfield Sports Club	New Site





Site Reference	Site Name	Site Type
564	Land West of Four Ashes Road	New Site
502	Land off Jacobean Lane	Amended Site
513	Land east of Grange Road (1)	Amended Site – Removed Site 344 (2019 Report)
524	Land east Nailcote Farm	Amended Site
526	Land incl 15 Jacobean Lane	Amended Site – Removed Sites 324 and 68 (2019 Report)
527	Land at Four Ashes Road	Amended Site - Removed Site 247 (2019 Report)
528	Revised site 195 - Damson Parkway	Amended Site - Removed Site 195 (2019 Report)
529	Revised site 196 Bickenhill Road	Amended Site – Removed Site 196 (2019 Report)
530	Revised site 197 Berkswell Road	Amended Site - Removed Site 197 (2019 Report)
542	Mayfield & Melbourne	Amended Site
543	Land to the rear of 74-108 Colehill Road	Amended Site – Removed Site 341 (2019 Report)
544	Broad Lane, Hawkhurst	Amended Site - Removed Site 426 (2019 Report)
545	Land at Tidbury Golf Club	Amended Site - Removed Site 209 (2019 Report)
548	Land at rear of Stratford Road	Amended Site – Removed Sites 13 and 121 (2019 Report)
549	Land at Three Maypoles	Amended Site – Removed Site 340 (2019 Report)
551	Land East Widney Manor Road	Amended Site - Removed Site 407 (2019 Report)
553	Land South of J4 M42	Amended Site
554	Land off Rumbush Lane	Amended Site – Removed Site 141 (2019 Report)
556	Land North of Main Road	Amended Site – Removed Sites 420 and 211 (2019 Report)
557	Barratts Farm - new sub	Amended Site – Removed Sites 30, 33, 169, and 236 (2019 Report)
559	Land off Four Ashes Road, BH	Amended Site
561	Damson Parkway	Amended Site – Removed Site 195 (2019 Report)





Site Reference	Site Name	Site Type
562	Land at Berkswell Road, Meriden	Amended Site - Removed Site 197 (2019 Report)
563	Land off Meriden Road	Amended Site - Removed Site 129 (2019 Report)

1.2. Report Purpose

This report provides details of the methodology used to inform the assessment and provides SMBC with additional analysis to include within the evidence base for the review of the 2013 SLP.

This report will assess the accessibility of the 30 new sites and 23 amended sites from the previous commission (2019) against the Policy P7 criteria. This report will then compare these sites against the 271 sites which have remained unchanged from the 2019 assessment. The 53 new or amended sites will be assessed using an updated database based on local facilities and public transport data from 2020. The remaining 271 sites from the 2019 Solihull Accessibility Mapping Report will be based on the previous database from 2018 as per SMBC instruction.

1.3. Report Structure

This report comprises the following:

- **Section 2** sets out the methodology used to produce isochrones for the accessibility criteria set out in the 2013 SLP (P7);
- **Section 3** describes the methodology for producing isochrones demonstrating relaxations of the accessibility criteria set out in the 2013 SLP (P7);
- **Section 4** details the methodology for assessing the relative accessibility of 324 potential residential sites against the accessibility criteria set out in the 2013 (P7); and
- Section 5 summarises the findings and conclusions of the report.





2. Access to Local Facilities

2.1. Introduction

The section of the report sets out the methodology used for the first part of the accessibility study, which produced a set of isochrones to demonstrate areas which fall within the 2013 SLP criteria for maximum walking distances to local facilities and public transport infrastructure.

2.2. Walking Network

The distances set out in the accessibility criteria provided in Policy P7 of the 2013 SLP relate to walking distances to the given facilities. In order to examine access to local amenities and bus/rail services, a comprehensive network of walking routes had to be assembled in ArcMap (GIS Software). This layer was created using road network, shared cycle routes and public rights of way information. For off-road routes, further criteria were applied which required the route had to be surfaced and lit.

The following provides details of the methodology used to obtain a comprehensive network of suitable walking routes:

- Ordnance Survey (OS) Integrated Transport Network (ITN) Road Network Layer provided by SMBC and includes all classifications of road including minor access roads. This was edited to remove roads which were unsuitable for walking along, including motorways e.g. M42 (and slip roads) and dual carriageways with no pedestrian facilities e.g. A452. It was assumed that where there is no specific infrastructure for pedestrians on country/rural roads that these would still most likely be used by pedestrians in these areas.
- Shared Use Cycle Routes SMBC provided data for shared use cycle routes. These were classified as 'suitable' for the purposes of this study, if the route was lit. This was assessed using data provided by SMBC which gave the location of lamp posts. The selection of these routes was further verified using Google StreetView to make sure that this condition was met. Unlit routes which ran through parks in dense urban areas, were kept in the dataset as it could be considered that during the majority of the day (when most of the facilities would be accessed) and summer months (when there are longer daylight hours and walking is more likely) they would be useable. For the purposes of this study, any shared cycle routes which ran directly alongside the road were removed to avoid duplication of the road network.
- Public Rights of Way (PRoW) SMBC provided data for PRoWs. These were assumed to be suitable if they had a metalled surface and lighting. Those PRoW which satisfied this criteria were then manually verified using satellite imagery. PRoW routes which were blocked or obstructed were also removed from the dataset. Unlit routes which ran through parks in dense urban areas, were kept in the dataset as it could be considered that during the majority of the day (when most of the facilities would be accessed) they would be useable. For the purposes of this study, any shared cycle routes which ran directly alongside the road were removed to avoid duplication of the road network.

These three datasets identified above were then merged to create the comprehensive walking network for use in the assessment. Walking Routes were included for up to 800m outside of the Solihull Borough Boundary, as this allowed the study to account for facilities which were outside of the Borough boundary, but within acceptable walking distances of areas within the Borough.

The existing infrastructure included in the walking network is considered to be up to date at the time of undertaking the study. It does not allow for proposed infrastructure that would be delivered as part of any future development within the Borough.

2.3. Preparation of Isochrones

Isochrones were created using the Network Analyst extension of ArcMap (GIS software). This used the walking network to create isochrones in 100m bands, up to the maximum acceptable distance for each facility set out in the 2013 SLP. The bands used for each facility are shown in Table 2-1.





Table 2-1 - Isochrone Bands for Each Facility

Facility	2013 SLP Criteria (m)
Bus Stops	100, 200, 300, 400
Food Shops	100, 200, 300, 400, 500, 600, 700, 800
Primary Schools	100, 200, 300, 400, 500, 600, 700, 800
GP Surgeries	100, 200, 300, 400, 500, 600, 700, 800
Rail Services	100, 200, 300, 400, 500, 600, 700, 800

2.4. Access to Local Amenities

To examine access to local amenities, the following criteria were assessed:

- The primary schools which were included in this study were state primary schools within Solihull Borough Boundary only. This data was obtained from the SMBC website, which was considered to be up to date and therefore required no further verification¹. Special Educational Needs schools were not included because they tend to have much wider catchment areas. A full list of primary schools used in the study is included in **Appendix A**.
- The GP surgeries which were included in this study were NHS GP facilities which fell within the Borough and up to 800m beyond the Solihull Borough Boundary. This data obtained from the NHS website and verified using Google Streetview². A full list of GP Surgeries used in the study is included in **Appendix A**.
- The food shops which were included in this study were all permanent, fresh fruit and vegetable retailers within the Borough and up to 800m beyond the Solihull Borough Boundary. This includes major supermarkets, discount food shops, and chain convenience stores including Spar, Co-Op and Costcutter. The food store database used in previous commissions of this work was reviewed to check that stores were still open and any which we not in operation anymore were removed from the database. An Internet search was then performed to identify any new food shops within the study area since the last commission. A full list of food shops, used in this study is included in **Appendix A.** Two retailers located in Birmingham Airport were included in the analysis, however, it is important to the note that these may not be viable food shops for members of the public to access on a regular basis.

2.5. Access to Bus Services

The 2013 SLP indicates that new residential developments should be located within a 400m walking distance of a bus stop served by a commercial high frequency bus service (daytime frequency of 15 minutes or better) and/or within an 800m walking distance of a rail station providing high frequency services (three or more per hour during peak periods) to local/regional employment and retail centres. Therefore, bus stops which provided a cumulative daytime frequency of 15 minutes or better which provide access to local/regional employment and retail centres, have been considered as part of the assessment.

TRACC³ was used to extract bus stops which satisfied this criteria. The coordinates of each bus stop were then mapped in GIS software. Table 2-2 details the conditions which were used to extract data from TRACC.

¹ Primary Schools – data from July 2020 from SMBC website http://www.solihull.gov.uk/Resident/Schools-learning/findschool/infant-and-primary

² GP surgeries – data from July 2020 from NHS website www.nhs.uk

³ TRACC – software used to assess multi-modal transport accessibility





Table 2-2 - Criteria for Data Extracted from TRACC

Time of Day/Week	Dataset	Criteria
Daytime Frequency	Date: January 2020, Area: Solihull Borough Boundary and up to 400m beyond Solihull Borough Boundary	

Bus stops within the Borough and up to 400m beyond the Solihull Borough Boundary, were included in the study. The number of services at each bus stop per hour between the hours of 7am-7pm was then extracted from TRACC. In line with the 2013 SLP criteria, those bus stops with a daytime frequency of 15 minutes or better were included within the assessment.

A full list of the bus stops and associated service frequency used within this assessment is included in **Appendix A**.

2.6. Access to Rail Services

To examine access to Rail Services, Railway Stations within the Borough and up to 800m beyond the Solihull Borough Boundary were included in the study. Policy P7 states that proposed housing developments should be located within an 800m walking distance of a Railway Station providing high frequency services (three or more per hour during peak periods) to local/regional employment and retail centres.

Following instruction from SMBC, only those Railway Stations which had at least three services per hour (07:00-08:00, 08:00-09:00, 16:00,17:00, and 17:00-18:00) in at least one direction during the peak periods (07:00-09:00 and 16:00 to 18:00) were included within this assessment.

It should be noted that Berkswell, Hampton in Arden, and Tile Hill Railway Stations have also been included because there are at least three services per hour to any destination regardless of direction. This was agreed with SMBC.

For the purpose of this commission, the TRACC database was used to extract train frequencies at each of the Railway Stations within the study area. TRACC data was obtained from the January 2020 dataset. TRACC data only provides the number of services at each Railway Station within the peak periods and does not include the direction of travel. Therefore, to determine the frequency of trains travelling in each direction per peak hour, Railway Station data from the 2019 Solihull Accessibility Mapping Report alongside National Rail Data from July 2020 and average journey frequency data from the Traveline website was used. This process identified minor changes to rail frequency by direction at each of the Railway Stations assessed. However, it was not considered that these changes would have a significant impact on the Railway Stations included within this commission.

The TRACC output is included in **Appendix A**.

2.7. Map Outputs

Maps outlining the services and amenities which meet the 2013 SLP criteria are provided in **Appendix B** (see Figures 1A -1F). Isochrones demonstrating those areas which satisfy the local facility, bus and rail criteria set out within the 2013 SLP (overlaid with the 324 residential sites) are provided in Figure 1G.

A summary of the Figures provided in **Appendix B** is provided below:

- A. Isochrone of up to 800m walk distance to primary schools in 100m bands;
- B. Isochrone of up to 800m walk distance to GP Surgeries in 100m bands;
- C. Isochrone of up to 800m walk distance to food shops in 100m bands;
- D. Isochrone of up to 400m walk distance to bus stops served by commercial bus services with a cumulative daytime frequency of 15 minutes or better;
- E. Isochrone of up to 800m walk distance to a rail station which is served by at least three services per hour in at least one direction during peak periods (07:00-09:00 and 16:00 to 18:00);
- F. Aggregated isochrone of all areas meeting all local facility, bus and rail criteria in the 2013 SLP; and
- G. Aggregated isochrone of all areas meeting all local facility, bus and rail criteria in the 2013 SLP overlaid with 324 housing sites from SLP review call for sites.





3. Relaxation of 2013 SLP Criteria

3.1. Introduction

Due to the modest coverage of all Policy P7 criteria, relaxations of these criteria and additional public transport criteria were also mapped, as part of the SLP review. This section of the report sets out the methodology used for this part of the assessment. The same datasets were used as outlined in Section 2.

3.2. Preparation of Isochrones

Isochrones were created using the Network Analyst extension of ArcMap GIS software. This used the walking network to create 100m isochrones up to the maximum acceptable distance for each facility in accordance with the 2013 SLP. The relaxation bands used for each facility are outlined in Table 3-1.

Table 3-1 - Isochrone Bands for Each Facility

Facility	2013 SLP Criteria (m)	Relaxation of 2013 SLP Criteria (m)
Bus Stops	100, 200, 300, 400	500, 600
Food Shops	100, 200, 300, 400, 500, 600, 700, 800	1000, 1200
Primary Schools	100, 200, 300, 400, 500, 600, 700, 800	1000, 1200
GP Surgeries	100, 200, 300, 400, 500, 600, 700, 800	1000, 1200
Rail Services	100, 200, 300, 400, 500, 600, 700, 800	1000, 1200

3.3. Additional Bus Services Criteria

In addition to the bus criteria set out in the 2013 SLP, Atkins was commissioned by SMBC to consider the following additional criteria:

- Cumulative daytime frequency of 30 minutes or better which provide access to local/regional employment and retail centres;
- Cumulative evening and weekend frequency of 60 minutes or better;
- Cumulative daytime frequency of 15 minutes or better and evening/weekend frequency of 60 minutes or better; and
- Cumulative daytime frequency of 30 minutes or better and evening/weekend frequency of 60 minutes or better.

The TRACC dataset from January 2020 was used to extract bus stops which met these criteria, whose coordinates were then mapped in GIS software. Table 3-2 details the conditions which were used to extract data from TRACC.

The number of services at each bus stop per hour were extracted from TRACC. For each bus stop, the average number of services per hour was calculated for each of the time periods, rounded to the nearest whole number. This value was then utilised to identify which bus stops met the 2013 SLP criteria and subsequent relaxations. For example, to identify bus stops with a daytime frequency of 30 minutes or better, bus stops with an average of two or more services per hour on a Monday between 7am and 7pm were included.

Table 3-2 - Criteria for Data Excluded from TRACC

Time of Day/ Week	Criteria
Daytime Frequency	Monday, 7am – 7pm
Evening Frequency	Monday, 7am – 11pm
Weekend Frequency	Saturday, 7am – 7pm

Bus stops within the Borough and up to 400m beyond the Solihull Borough Boundary were included.





3.4. Map Outputs

Maps demonstrating the relaxations of the 2013 SLP criteria for the SLP review are provided in **Appendix C** (see Figures 2A - 2F). Additional maps demonstrating the public transport criteria not set out in the 2013 SLP are provided in **Appendix C** (Figures 3A - 3D). Maps demonstrating aggregate plans using additional public transport criteria are provided in **Appendix C** (see Figures 4A - 4B).

A map showing the 324 residential sites overlaid with the relaxed SLP criteria is provided in **Appendix C** (see Figure 2G).

Figures 2A to F - Relaxation of criteria set out in 2013 SLP

- A. Isochrone of up to 1.2km walk distance to primary schools banded by 2013 SLP compliant (up to 800m), +200m and +400m beyond the 2013 SLP criteria;
- B. Isochrone of up to 1.2km walk distance to GP Surgeries banded by 2013 SLP compliant (up to 800m), +200m and +400m beyond the 2013 SLP criteria;
- C. Isochrone of up to 1.2km walk distance to food shops banded by 2013 SLP compliant (up to 800m), +200m and +400m beyond the 2013 SLP criteria;
- D. Isochrone of up to 600m walk distance to bus stops served by commercial bus services with a cumulative daytime frequency of 15 minutes or better banded by 2013 SLP compliant (up to 400m), +100m and +200m beyond the 2013 SLP criteria);
- E. Isochrone of up to 1.2km walk distance to a rail station which is served by at least three services per hour in at least one direction during peak periods (07:00-09:00 and 16:00 to 18:00) banded by 2013 SLP compliant (up to 800m). +200m and +400m beyond the 2013 SLP criteria; and
- F. Aggregate isochrone of all areas meeting all local facility, bus and rail criteria in the 2013 SLP banded by 2013 SLP compliant and two further relaxations (up to 200m and 400m for local facilities and rail services and up to 100m and 200m for bus services) beyond the 2013 SLP criteria.
- G. Aggregate isochrone of all areas meeting all local facility, bus and rail criteria in the 2013 SLP banded by SLP compliant and two further relaxations (up to 200m and 400m for local facilities and rail services and up to 100m and 200m for bus services) beyond the 2013 SLP criteria overlaid with 324 housing sites from SLP review call for sites.

Figure 3A to D - Additional Public Transport Criteria (not set out in 2013 SLP)

- A. Isochrone of up to 600m walk distance to bus stops served by commercial bus service with a cumulative daytime frequency of 30 minutes or better in 100m bands;
- B. Isochrone of up to 600m walk distance to bus stops served by a commercial bus service within a cumulative daytime frequency of 30 minutes or better and evening/weekend frequency of 60 minutes or better in 100m bands;
- C. Isochrone of up to 600m walk distance to bus stops served by a commercial bus service within a cumulative evening and weekend frequency of 60 minutes or better in 100m bands; and
- D. Isochrone of up to 600m walk distance to bus stops served by a commercial bus service within a cumulative daytime frequency of 15 minutes or better and evening/weekend frequency of 60 minutes or better in 100m bands.

Figure 4A to B – Aggregate Plans for Additional Public Transport Criteria (not set out in 2013 SLP)

- A. Aggregate isochrone of all areas meeting all 2013 SLP facility criteria, 2013 SLP rail and/or additional Public Transport Criteria (Bus stops served by cumulative daytime frequency of 30 minutes or better) banded by 2013 SLP compliant and two further relaxations (up to 200m and 400m for facilities and rail services and up to 100m and 200m for bus services) beyond the 2013 SLP criteria.
- B. Aggregate isochrone of all areas meeting all 2013 SLP facility criteria, rail and/or additional Public Transport Criteria (Bus stops served by a service with a cumulative daytime frequency of 30 minutes or better an evening/weekend frequency of 60 minutes or better) banded by 2013 SLP compliant and two further relaxations (up to 200m and 400m for facilities and rail services and up to 100m and 200m for bus services) beyond the 2013 SLP criteria.





4. Housing Site Accessibility

4.1. Introduction

This section provides a summary of the methodology used to undertake a relative assessment of the 324 residential sites (identified as part of the SLP 'call for sites') from an accessibility perspective. This assessment is based on existing infrastructure and facilities.

The assessment was undertaken based on walking accessibility and does not consider accessibility for other modes. The local facilities and public transport infrastructure identified in the first part of the assessment have been utilised for the 53 new or amended sites presented in Table 1-1. The remaining 271 sites have been assessed using the local facilities and public transport infrastructure identified in the 2019 Solihull Accessibility Mapping Report, as requested by SMBC. Sites defined as 'employment' or 'educational' land uses have not been included in this assessment.

4.2. Points of Access

Potential site access points have been identified in order to assess each of the 324 residential sites against the accessibility criteria set out in policy P7 of the 2013 SLP. The potential site access points have not been subject to a technical review for their feasibility and are intended solely to provide an indication of accessibility.

For each site, a point of access was located at the mid-point of every section of public highway or Public Right of Way (PRoW) bordering the site. This resulted in some sites having multiple points of access. These coordinates were plotted in GIS software (see Figure 5 in **Appendix D**).

The accessibility score provided for each local amenity/ public transport facility to a residential site represents the highest score provided by a single point of access for each residential site. Therefore, sites with multiple points of access were awarded a minimum and a maximum accessibility score. For robustness, the minimum accessibility score has been used to inform the assessment (see **Appendix E**).

For those sites which do not border a public highway or PRoW, a point of access has been assumed on the nearest road. In some cases, it has been assumed that the point of access would have to be provided via another site. Details of the access assumptions are provided in the summary spreadsheet provided in **Appendix E**.

4.3. Accessibility Assessment

4.3.1. Access to Local Facilities

To calculate an accessibility score for each site, GIS software has been used to calculate the distance from each assumed point of access to the nearest facility. The distance to the nearest facility for each site was then identified. Each site was assigned an accessibility score, as shown in Table 4-1. The accessibility to these facilities is based only on distance and does not consider the available capacity at each of these facilities.

Those sites which were fully compliant with the 2013 SLP criteria, or compliant within one or two relaxations were given a defined score. Those which were beyond the greatest relaxation (*), were banded and given a score within the bands defined in Table 4-1, based on distance to the nearest facility, relative to the other sites.

Table 4-1 - Scoring for Accessibility to Local Facilities

Band	Primary School	Food Store	GP Surgery
Policy P7 Accessibility Criteria (up to 800m) and provision of new facilities	100	100	100
Relaxation 1 (up to 1000m)	80	80	80
Relaxation 2 (up to 1200m)	60	60	60
Beyond (over 1200m)	5 – 50*	5 – 50*	5 – 50*





4.3.2. Access to Public Transport

To calculate an accessibility score for each site, GIS Software was used to calculate the distance from each access point to the nearest public transport facility. The distance to the nearest public transport facility from each site was then identified. The accessibility criteria is for bus and/or rail, therefore, each site was given a score that represents the highest score for bus or rail accessibility, as shown in Table 4-2. For example, if a site scores 80 for bus accessibility and 60 for rail accessibility, the site would be awarded a score of 80 for public transport accessibility. This assessment does not take into consideration the existing capacity on bus and rail services.

Those sites which were fully compliant with the 2013 SLP criteria, or compliant within one or two relaxations were given a defined score. Those which were beyond the greatest relaxation (*), were banded and given a score within the bands defined in Table 4-2 based on distance to the nearest facility, relative to the other sites.

Table 4-2 - Scoring for Accessibility to Public Transport Services

Band	Bus Services	Rail Services
Policy P7 Accessibility Criteria (up to 400m for bus and 800m for rail) and provision of new facilities	100	100
Relaxation 1 (up to 500m for bus and 1000m for rail)	80	80
Relaxation 2 (up to 600m for bus and 1200m for rail)	60	60
Beyond (over 600m for bus and 1200m for rail)	5 – 50*	5 – 50*

4.3.3. Total Accessibility Score

The accessibility score for local facilities and the accessibility score for public transport have been added together to provide a total accessibility score for each potential housing site. The 324 sites have then been ranked according the total accessibility score. The higher the accessibility score, the more accessible the site is deemed to be.

Figure 6A (in **Appendix F**) outlines the total accessibility score for each of the potential housing sites ranked relative to each other (banding in quantiles) from the least accessible locations in red to the most accessible locations in green. At the request of SMBC, Figure 6B (**Appendix F**) shows the total accessibility score for each of the potential housing sites where green sites are those with the highest accessibility score, and red sites are those with the lowest. This score does not reflect the possibility of taking multiple, adjacent sites forward together.

It is important to note that the accessibility scores for the 53 sites outlined in Table 1-1 are based on the updated database for local facilities and public transport data from 2020. The remaining 271 sites from the 2019 Solihull Accessibility Mapping Report will be based on the previous database from 2018 as per SMBC instruction.

4.4. Provision of New or Improved Facilities and Infrastructure

4.4.1. Provision of New Facilities and Infrastructure

Some of the sites provided by SMBC were identified as potentially providing a school or retail facilities, based on guidance presented in *Sustainable Settlement: A Guide for Planners Designers and Developers* in relation to the number of dwellings provided on the site. SMBC provided the housing allocations for some of the sites, however, for those sites where no housing allocation was provided, an assumption of 30 dwellings per hectare has been used. For sites that were of a sufficient size to justify the provision of a school/retail facilities, a comment has been provided in the summary spreadsheet (**Appendix E**) in relation to the impact that the provision of these facilities would have on accessibility from adjacent residential sites.

SMBC have identified that there are a number of committed infrastructure schemes which are likely to come forward during the duration of the SLP review that will affect access to local facilities and public transport





infrastructure. The impact of future transport infrastructure or development on the proposed site submissions will be assessed by the Council.

4.4.2. Suitability of Walking Routes

In order to identify sites which may use 'unsuitable' walking routes to access local facilities and public transport infrastructure, the assessment has identified sites that currently have access onto a road with no footway provision.

A manual search was conducted for the 53 sites outlined in Table 1-1 to identify if there was footway provision along the frontage of the site. The footway provision of the sites assessed in the 2019 Solihull Accessibility Mapping Report have not been updated, as per SMBC instruction. For the purposes of this assessment, no consideration has been given to the adequacy of the provision, for example the width or quality of the footway. A comment has been provided for each site in the summary spreadsheet (**Appendix E**), as follows:

- No footway provision along site frontage –at least one road fronting the site does not have footway provision.
- Footway provision along site frontage all roads fronting the site have footway provision.





5. Summary and Conclusion


5.1. Summary

Atkins has been commissioned by SMBC to assess accessibility to local facilities and public transport infrastructure within the Solihull Borough Boundary. This assessment has been based on accessibility criteria set out in Policy P7 (Accessibility of Ease of Access) of the 2013 Solihull Local Plan. A systematic approach has been taken to understand which areas of the Borough meet the Policy P7 criteria, and relaxations of this criteria. The results of this assessment have been used to undertake a relative comparison of 324 potential housing sites put forward as part of the SLP review call for sites, against the 2013 SLP Policy P7 criteria.

This assessment is a technical document to support the evidence base for the Local Plan Review and site selection process. The purpose of this assessment is to compare settlements and housing site submissions on a like-for-like basis against current accessibility levels. The outputs of the study indicate where accessibility levels would require improvement to sustainably accommodate new residential development. It is beyond the scope of this study to evaluate the capacity of facilities or public transport corridors nor assess the impacts of the aggregated site submissions. The Council will give due consideration to the findings of this report in the Local Plan Review.

5.2. Conclusion

It is considered that this study provides a systematic assessment of accessibility within the Solihull Borough Boundary. The outputs can be used for the future assessment of potential housing sites identified in the SLP from an accessibility perspective.







Appendix A. Raw Data

A.1. Food Shops

Name	Address	Post Code	Eastings Northings
ALDI	New Coventry Road, Birmingham	B26 3HP	414174.1 284139.7
ALDI	240 Stratford Road, Shirley, Solihull	B90 3AE	411870.3 279173.9
ALDI	280 Chester Road, Birmingham	B36 0LB	416254.0 289181.7
ALDI	Homer Road, Solihull	B91 3RD	414964.1 279420.8
Asda Chelmsley Wood Superstore	341 Bosworth Drive, Birmingham	B37 5EX	417694.4 286835.6
Asda Shirley Superstore	Parkgate, Stratford Road, Shirley, Solihull	B90 3GG	411710.0 279442.8
Bains Supermarket	312 Tile Cross Road, Birmingham	B33 0ND	416334.7 287129.4
Baldwins Supermarket	296 Baldwins Lane, Birmingham	B28 0XA	410648.4 279622.2
Berkswell Stores	10 Church Lane, Berkswell, Coventry	CV7 7BJ	424480.6 279096.1
Best-one	242 Cranes Park Road, Birmingham	B26 3SU	415869.5 284457.6
Budgens Meriden	4 The Green, Meriden, Coventry	CV7 7LN	423952.2 282275.7
C J News	252 Gospel Lane, Solihull	B27 7AH	412580.2 282025.1
Castle Convenience Store	202 Bradford Road, Buckland End, Birmingham	B36 9AA	414878.7 289325.6
Co-operative Food	1034-1036 Yardley Wood Road, Yardley Wood, Birmingham	B14 4BW	408965.8 279649.1
Co-operative Food	2376 Stratford Road, Hockley Heath, Solihull	B94 6QT	415242.9 272609.2
Co-operative Food	345 Kenilworth Road, Balsall Common, Coventry	CV7 7DL	423951.7 277060.1
Co-operative Food	2 The Green, Meriden, Coventry	CV7 7LN	423992.4 282247.3
Cornucopia Of Dovehouse Parade	359 Warwick Road, Solihull	B91 1BQ	413832.5 281291.2
Costcutter	247 Cranmore Boulevard, Shirley, Solihull	B90 4PX	412875.6 277623.8
Costcutter	195 Heath Way, Shard End, Birmingham	B34 6QU	414307.9 288990.3
Costcutter	Kitsland Road, Birmingham	B34 7NA	416218.9 288784.8
Costcutter	41-43 Rowood Drive, Solihull	B92 9NG	415970.8 281530.5
Costcutter	228 Priory Road, Birmingham	B28 0SU	410027.6 279361.1
Four Seasons	10 Greenwood Way, Birmingham	B37 5TL	417775.3 286833.0
Gilbertstone Convenience	72 Gilbertstone Avenue, Birmingham	B26 1JR	413504.8 284357.6
Gordons of Solihull	344 Gospel Lane, Solihull	B27 7AJ	412571.1 281766.5
H & G General Store	141 Waterloo Avenue, Fordbridge, Birmingham	B37 6QE	417731.0 287733.3
Iceland	267-271 Stratford Road, Shirley, Birmingham	B90 3AL	411955.3 279172.2
Iceland	Timberley Lane, Birmingham	B34 7EH	415615.8 289284.6
Iceland	Chelmsley Woods Centre, 79 Cedar Walk, Birmingham	B37 5TU	417836.1 286878.2
Jack's	2 Timberley Lane, Birmingham	B34 7EH	415653.0 289328.2
Lidl	317 Mackadown Lane, Birmingham	B33 0NG	415575.0 286955.3

Name	Address	Post Code	Eastings	Northings
Lifestyle Express	102 Tulip Walk, Birmingham	B37 7NY	418560.6	285958.2
Log Home Farm LPG Auotgas	Oldwich Lane W, Solihull	B93 0BH	421375.5	273819.6
Londis	62 Yoxall Road, Shirley, Solihull	B90 3RP	413053.4	279105.7
Londis	32 Kenilworth Road, Knowle, Solihull	B93 0JD	418379.7	276625.2
Londis	53 Station Road, Marston Green, Birmingham	B37 7BA	416975.2	285526.2
Londis	211 Station Road, Wythall, Birmingham	B47 6ET	408982.9	275552.1
Londis	14 Wingfield Close, Fordbridge, Birmingham	B37 5AJ	416626.7	287214.5
Londis	Moat Croft, Fordbridge, Birmingham	B37Â	417212.1	286668.0
Londis	1644 Coventry Road, Birmingham	B26 1AN	413058.3	284911.7
Londis	316-320 Baldwins Lane, Birmingham	B28 ORB	410570.6	279582.1
M&S Simply Food	457 Stratford Road, Shirley, Solihull	B90 4AA	412235.0	278466.0
M&S Simply Food	Birmingham International Airport, Bickenhill Lane, Birmingham	B26 3QJ	418211.4	283822.7
M&S Simply Food	Sears Retail Park, Oakenshaw Road, Shirley, Solihull	B90 4QY	412570.4	278143.0
Mace	Streetsbrook Road, Shirley, Solihull	B90 3SP	412532.3	280291.6
Marks & Spencer	Coventry Road, Sheldon, Birmingham	B26 3DE	414981.6	283731.4
Marks & Spencer	37 Mill Lane, Solihull	B91 3AT	415262.7	279589.7
Michaels Food Market	115-117 Hobs Moat Road, Solihull	B92 8JN	414720.8	283013.3
Midcounties Co-operative Food	122 Haslucks Green Road, Shirley, Solihull	B90 2EH	411296.8	279277.9
Midlands Co-operative Food	102-104 Widney Road, Bentley Heath, Solihull	B93 9BN	416719.6	276197.2
Morrisons	2259-2297 Coventry Road, Sheldon, Birmingham	B26 3PD	415161.7	283645.0
Morrisons	264 Chester Road, Birmingham	B34 7HR	416160.4	289209.3
Morrisons	745-751 B4102, George Road, Solihull	B91 3BQ	415477.1	279510.1
Nisa	119-121 Shawsdale Road, Birmingham	B36 8NG	413584.5	289328.1
Nisa Local	168 Green Lane, Birmingham	B36 0BU	416486.9	289893.5
Nisa Local	151-153 Bosworth Drive, Fordbridge, Birmingham	B37 5BT	416842.8	286887.3
Nisa Local	Hampton Lane, Catherine-de-Barnes, Solihull	B91 2TJ	417967.9	280348.8
Oakes Farm Shop	Balsall Street, Balsall Common, Coventry	CV7 7AQ	422992.9	276389.3
One Stop	184 Station Road, Balsall Common, Coventry	CV7 7FD	423966.5	277155.5
One Stop	3 Station Road, Marston Green, Birmingham	B37 7AB	416771.8	285506.9
One Stop	31 Station Road, Marston Green, Birmingham	B37 7AB	416884.2	285520.1
One Stop	9 Station Avenue, Coventry	CV4 9HR	427652.8	278117.8
One Stop	456-458 Stratford Road, Shirley, Solihull	B90 4AQ	412187.5	278280.0

Name	Address	Post Code	Eastings	Northings
One Stop	194-196 Maryland Avenue, Birmingham	B34 6EA	413709.8	288666.2
One Stop	121-123 Prospect Lane, Solihull	B91 1HT	413100.8	279645.8
One Stop	11-15 Oxhill Road, Shirley, Solihull	B90 1LR	409508.4	278712.5
One Stop	349 Warwick Road, Solihull	B91 1BQ	413830.2	281322.9
One Stop Shop	2571B Stratford Road, Hockley Heath, Solihull	B94 6NL	415263.9	272792.4
One Stop Stores	2 Shirestone Road, Tile Cross, Birmingham	B33 0DH	415887.7	286729.6
One Stop Stores	9-11 Hatchford Brook Road, Solihull	B92 9AG	415270.9	283133.5
One Stop Stores	54 Damson Lane, Solihull	B91 2RF	416082.6	280695.0
One Stop Stores Ltd	400 Gospel Lane, Solihull	B27 7AW	412452.9	281485.4
One Stop Stores Ltd	53-55 Yew Tree Lane, Solihull	B91 2NX	416022.0	280367.3
Parmar's News	16 Cheswick Way, Shirley, Cheswick Green, Solihull	B90 4JA	412670.2	275595.4
Premier	Gospel Lane, Solihull	B27 7AG	412618.0	282218.4
Premier Convenience Store	250 Prince of Wales Lane, Shirley, Birmingham	B14 4LJ	409020.7	278728.0
Sainsbury's	375 Station Road, Dorridge, Solihull	B93 8FG	416922.1	275061.8
Sainsbury's	Marshall Lake, 545 Stratford Road, Shirley, Solihull	B90 4AJ	412367.0	278236.6
Sainsbury's	11 Poplar Way, Solihull	B91 3BX	415209.7	279601.2
Sainsbury's Local	Kenilworth Road, Balsall Common, Coventry	CV7 7EU	423566.5	277974.5
Sainsbury's Petrol Station	4 Grange Road, Dorridge, Solihull	B93 8QR	416839.1	274945.6
Select and Save	262 Station Road, Wythall, Birmingham	B47 6EY	409190.7	275728.9
Select and Save	96 Stretton Road, Shirley, Solihull	B90 2RX	411640.4	277754.5
SPAR	Birmingham International Airport, Birmingham	B26 3QJ	418241.0	283897.5
SPAR	4-6 Parkfield Drive, Birmingham	B36 9EJ	415194.1	290114.9
SPAR	7 Burtons Way, Birmingham	B36 0UG	417122.3	289495.8
SPAR	711 Chester Road, Birmingham	B37 6RD	417877.2	288073.5
SPAR	Unit 1 Bannerbrook Park, Coventry	CV4 9AE	427486.9	279379.6
SPAR	113-115 Prospect Lane, Birmingham	B91 1HT	413085.0	279659.1
SPAR	Hobs Moat Road, Solihull	B92 8JN	414733.1	283033.8
SPAR	High Street, Shirley, Solihull	B90 1JS	409645.3	278681.2
SPAR	Dovehouse Parade, 365-367 Warwick Road, Solihull	B91 1BQ	413836.6	281272.2
SPAR	SPAR Unit 1 Bannerbrook Park, Coventry	CV4 9AE	427486.9	279379.6
SPAR	10-12 Brook Farm Walk, Birmingham	B37 6RX	418604.6	287222.0
Tesco Express	11 Warwick Road, Olton, Solihull	B92 7HS	412920.3	282748.9

Name	Address	Post Code	Eastings Northings
Tesco Express	3-7, Arden Buildings, Station Road, Dorridge, Solihull	B93 8HH	416845.9 275060.0
Tesco Express	213-219 Station Road, Balsall Common, Coventry	CV7 7FE	423955.4 277187.4
Tesco Express	32-36 Chipperfield Road, Bromford, Birmingham	B36 8BL	413468.4 289289.7
Tesco Express	136-140 Green Lane, Birmingham	B36 0BX	416403.3 289892.7
Tesco Express	47-49 Hobs Moat Road, Sheldon, Solihull	B92 8JJ	414703.5 282762.3
Tesco Express	213-219 Station Road, Balsall Common, Coventry	CV7 7FE	423955.4 277187.4
Tesco Express	26 Main Street, Dickens Heath, Shirley, Solihull	B90 1UA	411172.1 276384.0
Tesco Express	8-10 Hermitage Road, Lode Heath, Solihull	B91 2LJ	415354.2 280426.4
Tesco Express	1-3 High Street, Solihull	B91 3SJ	415119.5 279581.3
Tesco Extra	1505 Stratford Road, Shirley, Solihull	B90 4EN	414434.8 276294.0
Tesco Metro	40-44 St Johns Close, Knowle, Solihull	B93 OLE	418030.9 276828.9
Tesco Superstore	21-35 Stratford Road, Shirley, Solihull	B90 3LU	411590.2 280177.3
Tesco Superstore	Coventry Road, Sheldon, Birmingham	B26 3YU	414372.9 283946.4
The Barn At Berryfields	Berryfields Farm, Berkswell Road, Meriden, Coventry	CV7 7LB	424498.6 281401.7
The Co-operative Food	Shelly Shopping Centre, 4 Farmhouse Way, Shirley, Solihull	B90 4EH	414665.1 277070.6
The Co-Operative Food	4 Umberslade Road, Earlswood, Solihull	B94 5QA	411727.1 273924.6
The Co-operative Food	252 Longmore Road, Shirley, Solihull	B90 3ES	412997.9 278353.2
The Co-operative Food	121 Shard End Crescent, Shard End, Birmingham	B34 7AZ	415202.9 288586.1
The Co-operative Food	81-87 The Parade, Birmingham	B37 6BB	417043.0 288506.0
The Co-operative Food	850 Chester Road, Birmingham	B37 7WG	418654.5 286771.5
The Co-operative Food	254 Lyndon Road, Solihull	B92 7QW	414068.5 283420.2
The Co-operative Food	Gospel Lane, Birmingham	B27 7AR	412001.6 281327.3
The Corner Shop	2 High Street, Hampton in Arden, Solihull	B92 0AA	420343.5 280759.6
The Village Stores	40 High Street, Hampton in Arden, Solihull	B92 0AA	420333.4 280918.7
The Vineyard	14 Cheswick Way, Cheswick Green, Solihull	B90 4JA	412663.0 275593.4
Tile Hill Convenience Store	40 Station Avenue, Coventry	CV4 9HS	427632.4 277992.1
Tom Browns Fruit Shop	218A Stratford Road, Shirley, Solihull	B90 3AG	411860.2 279291.6
Waitrose & Partners Solihull	29 Homer Road, Solihull	B91 3QG	414852.1 279514.4
Wheatcroft Food Store	66 Wheatcroft Drive, Birmingham	B37 7LN	418468.4 286162.1





A.2. GP Surgeries

Name	Address	Post Code	Eastings	Northings_
PARKFIELD	10 PARKFIELD DRIVE, CASTLE BROMWICH, BIRMINGHAM	B36 9EJ	415208	290092
KINGSHURST MEDICAL PRACTICE	40 GILSON WAY, KINGSHURST, BIRMINGHAM	B37 6BE	417137	288494
MEADOWSIDE FAMILY HEALTH CENTRE	30 WINCHCOMBE ROAD, SOLIHULL, WEST MIDLANDS	B92 8PJ	414653	282902
HASLUCKS MEDICAL CENTRE	287 HASLUCKS GREEN ROAD, SHIRLEY, SOLIHULL, BIRMINGHAM, WEST MIDLANDS	B90 2LW	410944	278853
ST.MARGARETS MEDICAL PRACTICE	8 ST.MARGARETS ROAD, OLTON, SOLIHULL, WEST MIDLANDS	B92 7JS	413194	282245
KNOWLE SURGERY	1500 WARWICK ROAD, KNOWLE, SOLIHULL, WEST MIDLANDS	B93 9LE	417940	276952
RICHMOND MEDICAL CENTRE	179 RICHMOND ROAD, SOLIHULL, WEST MIDLANDS	B92 7SA	413705	283208
BOSWORTH MEDICAL CENTRE	CHELMSLEY WOOD PCC, CRABTREE DRIVE, BIRMINGHAM	B37 5BU	416883	286999
MANOR HOUSE LANE SURGERY	1 MANOR HOUSE LANE, YARDLEY, BIRMINGHAM	B26 1PE	413500	284832
Chelmsley Lane Surgery (Branch)	20 Chelmsley Lane, Chelmsley Wood	B37 7BG	416920	285762
DORRIDGE SURGERY	3 AVENUE ROAD, DORRIDGE, SOLIHULL, WEST MIDLANDS	B93 8LH	416979	275001
PARK SURGERY	278 STRATFORD ROAD, SHIRLEY, SOLIHULL, WEST MIDLANDS	B90 3AF	411925	278937
CRAIG CROFT MEDICAL CENTRE	1 POMEROY WAY, BIRMINGHAM	B37 7TR	418589	286727
NORTHBROOK HEALTH CENTRE	93 NORTHBROOK ROAD, SOLIHULL	B90 3LX	412248	280201
BALSALL COMMON HEALTH CENTRE	1 ASHLEY DRIVE, BALSALL COMMON, COVENTRY	CV7 7RW	424339	277496
BALSALL COMMON & MERIDEN GROUP PRACTICE	200 MAIN ROAD, MERIDEN, COVENTRY	CV7 7NG	424851	281850
BERNAYS & WHITEHOUSE GROUP PRACTICE - Grove				
Road	GROVE SURGERY, 3 GROVE ROAD, SOLIHULL, WEST MIDLANDS	B91 2AG	415381	280202
SHIRLEY MEDICAL CENTRE	8 Union Rd, Solihull	B90 3DT	412226	278583
HOBS MOAT MEDICAL CENTRE	ULLERIES ROAD, SOLIHULL, WEST MIDLANDS	B92 8ED	414545	282922
TANWORTH LANE SURGERY	198 TANWORTH LN, SHIRLEY, SOLIHULL, WEST MIDLANDS	B90 4DD	411952	277337
COVENTRY ROAD PRACTICE	2314 COVENTRY ROAD, SHELDON, BIRMINGHAM	B26 3JS	415366	283771
YEW TREE MEDICAL CENTRE	100 YEW TREE LANE, SOLIHULL, WEST MIDLANDS	B91 2RA	416072	280383
GRAFTON ROAD SURGERY	11 GRAFTON ROAD, SOLIHULL LODGE, SOLIHULL, WEST MIDLANDS	B90 1NG	409061	278873
THE CASTLE PRACTICE	2 HAWTHORNE ROAD, CASTLE BROMWICH, BIRMINGHAM	B36 0HH	416403	289318
GREEN LANE SURGERY	196 GREEN LANE, CASTLE BROMWICH, BIRMINGHAM	B36 0BU	416602	289882
MONKSPATH SURGERY	FARMHOUSE WAY, MONKSPATH, SHIRLEY, SOLIHULL, WEST MIDLANDS	B90 4EH	414802	276990
ARDEN MEDICAL CENTRE	DOWNING CLOSE, STATION ROAD, KNOWLE, SOLIHULL, WEST MIDLANDS	B93 0QA	417578	275734
THE JACEY PRACTICE	93 NORTHBROOK RD, SHIRLEY, SOLIHULL, WEST MIDLANDS	B90 3LX	412236	280197
CHESTER ROAD SURGERY	406C CHESTER ROAD, CASTLE BROMWICH, BIRMINGHAM	B36 0LF	416839	288978
BLOSSOMFIELD SURGERY	308 BLOSSOMFIELD ROAD, SOLIHULL, WEST MIDLANDS	B91 1TF	413274	278523
HAMPTON SURGERY	MARSH LANE, HAMPTON-IN-ARDEN, SOLIHULL, WEST MIDLANDS	B92 0AH	420347	280693
THE VILLAGE SURGERY	CHESWICK GREEN, SHIRLEY, SOLIHULL, WEST MIDLANDS	B90 4JA	412648	275584
TILE CROSS SURGERY	144 TILE CROSS ROAD, SHELDON, BIRMINGHAM	B33 0LU	416337	286408
SWANSWELL MEDICAL CENTRE	370 GOSPEL LANE, ACOCKS GREEN, BIRMINGHAM	B27 7AL	412571	281631
CRANES PARK ROAD SURGERY	25 CRANES PARK ROAD, SHELDON, BIRMINGHAM	B26 3SE	415083	284287
SHIRLEY ROAD HEALTH CENTRE	189 SHIRLEY ROAD, ACOCKS GREEN, BIRMINGHAM	B27 7NP	411902	282377
VICTORIA ROAD SURGERY	21 VICTORIA ROAD, ACOCKS GREEN, BIRMINGHAM	B27 7XZ	412390	282980
BALDWINS LANE SURGERY	265 BALDWINS LANE, HALL GREEN, BIRMINGHAM	B28 0RF	410572	279625
DICKENS HEATH MC (SOLIHULL HEALTHCARE				
PARTNERSHIP)	94 OLD DICKENS HEATH ROAD, SHIRLEY, SOLIHULL	B90 1SD	411181	276442
CHURCH ROAD SURGERY	90 CHURCH ROAD, SHELDON, BIRMINGHAM	B26 3TP	414976	284525
JUBILEE HEALTHCARE (STATION AVENUE)	60 STATION AVENUE, TILE HILL, COVENTRY	CV4 9HS	427620	277902
ARRAN MEDICAL CENTRE	SMITHS WOOD MEDICAL CENTRE, BURTONS WAY, BIRMINGHAM	B36 0SZ	417380	289297





A.3. Primary Schools

Name	Address	Post Code	Easting	Northing
Balsall Common Primary School	Balsall Street East	CV7 7FS	423854	276377
Bentley Heath Church of England Primary School	Widney Close	B93 9AS	416612	276419
Berkswell Church of England Voluntary Aided Primary School	-	CV7 7BJ	424465	279138
Bishop Wilson Church of England Primary School	Craig Croft	B37 7RT	418514	286776
Blossomfield Infant and Nursery School	Eastcote Close	B90 3QX	412574	279248
Burman Infant School	Velsheda Road	B90 2JW	411220	278682
Castle Bromwich Infant School	Green Lane	B36 0BX	416232	289866
Castle Bromwich Junior School	Hurst Lane North	B36 0HD	416079	289439
Cheswick Green Primary School	Cheswick Way	B90 4HG	413055	275995
Coleshill Heath School	Lime Grove	B37 7PY	417909	286383
Coppice Junior School	Coppice Road	B92 9JY	416324	281262
Cranmore Infant School	Northland Road	B90 4SA	413390	278152
Damson Wood Nursery and Infant School	Stockwell Rise	B92 9LX	415962	281398
Dickens Heath Community Primary School	Three Acres Lane	B90 1NA	411006	276747
Dorridge Primary School	Station Road	B93 8EU	417045	275498
Fordbridge Community Primary School	Crabtree Drive	B37 5BU	416829	286989
George Fentham Endowed School	Fentham Road	B92 0AY	420469	280887
Greswold Primary School	Buryfield Road	B91 2AZ	414960	280663
Haslucks Green School	Haslucks Green Road	B90 2EJ	411368	279455
Valley Primary School - Junior Site	Old Lode Lane	B92 8LW	415281	283222
Hockley Heath Primary School	School Road	B94 6RA	415060	272728
Kineton Green Primary School	Kineton Green Road	B92 7EB	412973	282110
Kingshurst Primary School	School Close	B37 6BN	417160	288628
Knowle Church of England Primary Academy	Kixley Lane. KNOWLE	B93 0JE	418335	276900
Lady Katherine Leveson Church of England School	Fen End Road West	B93 0AN	420748	276097
Langley Primary School	St. Bernards Road	B92 7DJ	412752	280754
Marston Green Infant Academy	Elm Farm Avenue	B37 7AA	416978	285331
Marston Green Junior School	Station Road	B37 7BA	417065	285436
Meriden Church of England Primary School	Fillongley Road	CV7 7LW	424261	282474
Mill Lodge Primary School	Aqueduct Road	B90 1BT	410150	278575
Monkspath Junior & Infant School	Farmhouse Way	B90 4EH	414677	276933
Oak Cottage Primary School	Greswold Road	B91 1DY	413546	280826
Olton Primary School	Lyndon Road	B92 7QF	413794	283091
Our Lady of Compassion Catholic Primary School	Kineton Green Road	B92 7EG	412962	281376
Our Lady of the Wayside Catholic Primary School	Stratford Road	B90 4AY	412303	277789
Peterbrook Primary School	High Street	B90 1HR	409739	278640
Sharmans Cross Junior School	Sharmans Cross Road	B91 1PH	413381	279618
Shirley Heath Junior School	Coombe Road	B90 3DS	412411	278413
Smith's Wood Community Primary School	Kingfisher Drive	B36 0SZ	417233	289574
St Alphege Church of England Infant and Nursery School	New Road	B91 3DW	415428	279265
St Alphege Church of England Junior School	Widney Manor Road	B91 3JG	415358	278689
St Andrew's Catholic Primary School	Windrush Close	B92 8QL	414522	282822
St Anne's Catholic Primary School	Nineacres Drive	B37 5DD	417308	286947
St Anthony's Catholic Primary School	Fordbridge Road	B37 6LW	417142	288125
St Augustine's Catholic Primary School	Whitefield Road	B91 3NZ	414414	278599
St George and St Teresa Catholic Primary School	Mill Lane	B93 8PA	417135	275724
St John the Baptist Catholic Primary School	Arran Way	B36 0QE	417522	289112

St Margaret's Church of England Voluntary Aided Primary				
School	Richmond Road	B92 7RR	413602	282820
St Mary and St Margaret's Church of England Aided Primary				
School	Southfield Avenue	B36 9AX	414705	289664
St Patrick's C of E Primary Academy	Salter Steet	B94 6DE	412288	274835
Streetsbrook Infant and Nursery School	Ralph Road	B90 3LB	412472	279820
Tidbury Green School	Dickens Heath Road	B90 1QW	410229	275870
Tudor Grange Primary Academy - St James	Halifax Road	B90 2BT	411846	278875
Ulverley School	Rodney Road	B92 8RZ	414736	282064
Valley Infant School	Fallowfield Road	B92 9HQ	415628	283319
Widney Junior School	Clifton Crescent	B91 3LQ	413651	278079
Windy Arbor Primary School	Woodlands Way	B37 6RN	418742	286975
Woodlands Infant School	Woodlands Lane	B90 2PX	411819	277930
Tudor Grange Primary Academy - Yew Tree	Wherretts Well Lane	B91 2SD	416344	280500
Yorkswood Primary School	Kinghurst Way	B37 6DF	416577	288243





A.4. Railway Stations

SLP Criteria = 3 services per hour in each direction per peak hour (07:00-08:00, 08:00-09:00, 16:00-17:00, 17:00-18:00)

Relaxation SLP Criteria = 3 services per hour in either direction per peak hour (07:00-08:00, 08:00-09:00, 16:00-17:00, 17:00-18:00)

Source: TRACC January 2020

Removed due to not meeting requirements

Name	Monday AM Peak Frequency (no. trains per hour) 0700-0800 0800-0900		Monday PM Peak Frequency (no. trains per hour)		Within 800m SMBC?	Meet 2013 SLP Criteria (3 trains in each direction per peak hour)?	Meet Relaxation of 2013 SLP Criteria (3 trains in either direction per peak hour)?
Solihull Rail Station	10	0800-0900 13			Yes	Yes	Yes
	8	13	6				
Olton Rail Station	0	1	0		Yes	Yes	Yes
The Lakes Rail Station	3	3	2			No	No
Acocks Green Rail Station	7	6	6		Yes	Yes	Yes
Marston Green Rail Station	6	8	7		Yes	Yes	Yes
Shirley Rail Station	8	7	7	8	Yes	Yes	Yes
Berkswell Rail Station	4	4	4	4	Yes	No	Yes
Whitlocks End Rail Station	7	7	6	7	Yes	Yes	Yes
Hampton-in-Arden Rail Station	3	4	4			No	Yes
Birmingham International Rail Station	18	19	20	20	Yes	Yes	Yes
Earlswood (West Midlands) Rail Station	4	3	2	2	Yes	No	No
Tile Hill Rail Station	5	6	6	6	Yes	No	Yes
Dorridge Rail Station	9	11	9	9	Yes	Yes	Yes
Wythall Rail Station	4	3	2			No	No
Widney Manor Rail Station	6	8	6	6	Yes	Yes	Yes





A.5. Bus Stops

Name	Average Mon 7am- 7pm	_	Average - Sat 7am- 7pm	Within 400m of SMBC boundary?	Daytime frequency of 15 minutes or better? (average on Monday between 7am- 7pm)	Daytime frequency of 30 minutes or better? (average on Monday between 7am- 7pm)	Evening frequency of 60 minutes or better? (average on Monday between 7pm- 11pm)	Weekend daytime frequency of 60 minutes or better? (average on Saturday between 7am-7pm)	Evening and Weekend frequency of 60 minutes or better?	Daytime frequency of 30 minutes or better and evening/weekend frequency of 60 minutes or better	Daytime frequency of 15 minutes or better and evening/weekend frequency of 60 minutes or better
Wythall - Grimes Hill : opp Wythall Station		1 0	1	Yes	No	No	No	Yes	No	No	No
Major's Green : Adj Haslucks Green Road		0 0		Yes	No	No	No	No	No	No	No
Major's Green : adj Rolan Drive		1 0	1		No	No	No	Yes	No	No	No
Major's Green : adj Haslucks Green Road		0 0			No	No	No	No	No	No	No
Major's Green : adj The Drawbridge		0 0			No	No	No	No	No	No	No
Major's Green : opp The Drawbridge		0 0		Yes	No	No	No	No	No	No	No
Major's Green : Peterbrook Road, Southbound		1 0	1		No	No	No	Yes	No	No	No
Wythall - Grimes Hill : Adj Barn Hill		1 0			No	No	No	Yes	No	No	No
Wythall - Grimes Hill : adj Wythall Station		1 0	1	Yes	No	No	No	Yes	No	No	No
Wythall - Grimes Hill : Opp Barn Hill		1 0			No	No	No	Yes	No	No	No
Wythall - Grimes Hill : adj The Spinney		1 0			No	No	No	Yes	No	No	No
Major's Green : Adj Fords Road		1 0			No	No	No	Yes	No	No	No
Baddesley Clinton : Opp Warwick Road		0 0			No	No	No	No	No	No	No
Coleshill : Adj Depot		2 1			No	Yes	Yes	Yes	Yes	Yes	No
Coleshill : Opp Depot		2 1			No	Yes	Yes	Yes	Yes	Yes	No
Burton Green : Opp Cromwell Lane		0 0		Yes	No	No	No	No	No	No	No
Burton Green : Adj Cromwell Lane		1 0	1		No	No	No	Yes	No	No	No
Burton Green : Adj Hodgetts Lane		1 0			No	No	No	Yes	No	No	No
Solihull - Earlswood : Opp Reservoir Hotel		1 0			No	No	No	No	No	No	No
Solihull - Hockley Heath : Adj Stratford Road		1 0			No	No	No	Yes	No	No	No
Solihull - Hockley Heath : Opp Stratford Road		1 0) 1		No	No	No	Yes	No	No	No
Coventry - Eastern Green : opp Thornton Close		0 0			No	No	No	No	No	No	No
Coventry - Eastern Green : adj Thornton Close		4 2		Yes	Yes	Yes	Yes	Yes	Yes	Yes	Yes
Coventry - Eastern Green : adj Nova Croft		4 2		Yes	Yes	Yes	Yes	Yes	Yes	Yes	Yes
Coventry - Tile Hill South : before Tile Hill Ra		6 2		Yes	Yes	Yes	Yes	Yes	Yes	Yes	Yes
Coventry - Tile Hill South : after Tile Hill Rai		5 2		Yes	Yes	Yes	Yes	Yes	Yes	Yes	Yes
Coventry - Tile Hill South : opp Charter Avenue		2 0			No	Yes	No	Yes	No	No	No
Coventry - Tile Hill South : adj Charter Avenue		0 0		Yes	No	No	No	No	No	No	No
Coventry - Tile Hill South : adj Westwood Heath		1 0			No	No	No	Yes	No	No	No
Coventry - Tile Hill South : opp Westwood Heath		0 0			No	No	No	No	No	No	No
Coventry - Tile Hill South : before Cromwell Lan		1 0			No	No	No	Yes	No	No	No
Coventry - Tile Hill South : after Cromwell Lane		1 0			No	No	No	Yes	No	No	No
Coventry - Tile Hill South : opp Dalmeny Rd		5 2	. 4	Yes	Yes	Yes	Yes	Yes	Yes	Yes	Yes
Coventry - Tile Hill South : adj Dalmeny Rd		5 2		Yes	Yes	Yes	Yes	Yes	Yes	Yes	Yes
Coventry - Eastern Green : opp Church Lane		4 2	. 4	Yes	Yes	Yes	Yes	Yes	Yes	Yes	Yes
Coventry - Eastern Green : adj Church Lane		4 2	. 3	Yes	Yes	Yes	Yes	Yes	Yes	Yes	Yes
Coventry - Eastern Green : adj Sutton Avenue		4 2	. 4	Yes	Yes	Yes	Yes	Yes	Yes	Yes	Yes
Coventry - Eastern Green : opp Sutton Avenue		0 0		Yes	No	No	No	No	No	No	No
Coventry - Tanyard Farm : opp Wickman's		3 1	. 2	Yes	No	Yes	Yes	Yes	Yes	Yes	No
Coventry - Tanyard Farm : adj Wickman's		3 1	. 3		No	Yes	Yes	Yes	Yes	Yes	No
Coventry - Tile Hill South : adj Conway Avenue		0 0		Yes	No	No	No	No	No	No	No
Coventry - Tanyard Farm : Tanyard Farm,	1	1 4	10		Yes	Yes	Yes	Yes	Yes	Yes	Yes
Coventry - Tanyard Farm : before Edgehill Place		6 2		Yes	Yes	Yes	Yes	Yes	Yes	Yes	Yes
Coventry - Tanyard Farm : adj Edgehill Place		6 2	. 5	Yes	Yes	Yes	Yes	Yes	Yes	Yes	Yes

Name	Average Mon 7am- 7pm	_	Average Sat 7am- 7pm	Within 400m of SMBC boundary?	Daytime frequency of 15 minutes or better? (average on Monday between 7am- 7pm)	Daytime frequency of 30 minutes or better? (average on Monday between 7am- 7pm)	Evening frequency of 60 minutes or better? (average on Monday between 7pm- 11pm)	Weekend daytime frequency of 60 minutes or better? (average on Saturday between 7am-7pm)	Evening and Weekend frequency of 60 minutes or better?	Daytime frequency of 30 minutes or better and evening/weekend frequency of 60 minutes or better	Daytime frequency of 15 minutes or better and evening/weekend frequency of 60 minutes or better
Solihull - Stonebridge : opp Cornets End Lane	() 0	0	Yes	No	No	No	No	No	No	No
Solihull - Hampton in Arden : adj Marsh Lane	() 0	0	Yes	No	No	No	No	No	No	No
Solihull - Hampton in Arden : opp Marsh Lane	(Yes	No	No	No	No	No	No	No
Solihull - Temple Balsall : opp Watery Lane	1	. 0	0	Yes	No	No	No	No	No	No	No
Solihull - Needlers End : opp Kemps Green Rd	2	2 0	1		No	Yes	No	Yes	No	No	No
Solihull - Needlers End : Kemps Green Rd,	1				No	No	No	Yes	No	No	No
Solihull - Carol Green : opp Red Lane	() 0		Yes	No	No	No	No	No	No	No
Solihull - Carol Green : adj Red Lane	() 0	0	Yes	No	No	No	No	No	No	No
Solihull - Needlers End : before Dunchurch Close	2	2 0	2	Yes	No	Yes	No	Yes	No	No	No
Solihull - Balsall Common : adj Library) 0	0	Yes	No	No	No	No	No	No	No
Solihull - Balsall Common : opp Library	() 0	0	Yes	No	No	No	No	No	No	No
Solihull - Balsall Common : adj Chapel Drive	() ()	0	Yes	No	No	No	No	No	No	No
Solihull - Balsall Common : opp Chapel Drive) 0		Yes	No	No	No	No	No	No	No
Solihull - Chadwick End : adj Arbour Tree Lane	1	. 0	0	Yes	No	No	No	No	No	No	No
Solihull - Chadwick End : opp Arbour Tree Lane	1	. 0	1	Yes	No	No	No	Yes	No	No	No
Solihull - Balsall Common : after Lavender Hall	(Yes	No	No	No	No	No	No	No
Solihull - Balsall Common : before Lavender Hall	() 0	0	Yes	No	No	No	No	No	No	No
Solihull - Carol Green : adj Nailcote Lane	1	. 0	1	Yes	No	No	No	Yes	No	No	No
Solihull - Stonebridge : opp Bickenhill Lane				Yes	No	No	No	No	No	No	No
Solihull - Stonebridge : adj Bickenhill Lane) 0	0	Yes	No	No	No	No	No	No	No
Solihull - Stonebridge : adj Stonebridge Island	() ()	0	Yes	No	No	No	No	No	No	No
Solihull - Stonebridge : opp Stonebridge Island) 0	0	Yes	No	No	No	No	No	No	No
Solihull - Hampton in Arden : adj Diddington Lan	1	. 0	1	Yes	No	No	No	Yes	No	No	No
Solihull - Hampton in Arden : opp Diddington Lan	1	. 0		Yes	No	No	No	Yes	No	No	No
Solihull - Hampton in Arden : adj Hampton In Ard	1	-	_		No	No	No	Yes	No	No	No
Solihull - Hampton in Arden : opp Hampton In Ard	1				No	No	No	Yes	No	No	No
Solihull - Hampton in Arden : opp White Lion	1				No	No	No	Yes	No	No	No
Solihull - Stonebridge : opp East Way				Yes	No	No	No	No	No	No	No
Solihull - Millisons Wood : opp Showell Lane	2			Yes	Yes	Yes	Yes	Yes	Yes	Yes	Yes
Solihull - Millisons Wood : adj Showell Lane	2	1 2	4	Yes	Yes	Yes	Yes	Yes	Yes	Yes	Yes
Solihull - Meriden : opp Church Lane	2			Yes	Yes	Yes	Yes	Yes	Yes	Yes	Yes
Solihull - Meriden : adj Church Lane	2			Yes	Yes	Yes	Yes	Yes	Yes	Yes	Yes
Solihull - Meriden : adj Leys Lane	9			Yes	Yes	Yes	Yes	Yes	Yes	Yes	Yes
Solihull - Berkswell : opp Coventry Rd	() 0	0	Yes	No	No	No	No	No	No	No
Solihull - Berkswell : adj Coventry Rd	C) 0	0	Yes	No	No	No	No	No	No	No
Solihull - Carol Green : on Victoria Farm	() 0	0	Yes	No	No	No	No	No	No	No
Solihull - Berkswell : on Broad Lane	() 0	0	Yes	No	No	No	No	No	No	No
Solihull - Carol Green : opp Truggist Lane	() 0		Yes	No	No	No	No	No	No	No
Solihull - Carol Green : before Truggist Lane	() 0	0	Yes	No	No	No	No	No	No	No
Coventry - Pickford Green : opp Oak Lane	5			Yes	Yes	Yes	Yes	Yes	Yes	Yes	Yes
Coventry - Pickford Green : adj Oak Lane	1			Yes	No	No	No	Yes	No	No	No
Coventry - Pickford Green : opp James Dawson Dri	1	-	_		No	No	No	Yes	No	No	No
Solihull - Balsall Common : opp The White Horse	1	-	_	Yes	No	No	No	Yes	No	No	No
Solihull - Birmingham Airport : Falcon Way, E-bo	6	5 4		Yes	Yes	Yes	Yes	Yes	Yes	Yes	Yes

Name	Average Mon 7am- 7pm	Average Mon 7pm 11pm	Average Sat 7am- 7pm	Within 400m of SMBC boundary?	Daytime frequency of 15 minutes or better? (average on Monday between 7am- 7pm)	Daytime frequency of 30 minutes or better? (average on Monday between 7am- 7pm)	Evening frequency of 60 minutes or better? (average on Monday between 7pm- 11pm)	Weekend daytime frequency of 60 minutes or better? (average on Saturday between 7am-7pm)	Evening and Weekend frequency of 60 minutes or better?	Daytime frequency of 30 minutes or better and evening/weekend frequency of 60 minutes or better	Daytime frequency of 15 minutes or better and evening/weekend frequency of 60 minutes or better
Solihull - Meriden : after Maxstoke Lane	3	3 2	. 3	Yes	No	Yes	Yes	Yes	Yes	Yes	No
Solihull - Four Oaks : opp Four Oaks	(Yes	No	No	No	No	No	No	No
Solihull - Four Oaks : on Four Oaks	(Yes	No	No	No	No	No	No	No
Solihull - Four Oaks : opp Home Farm	() 0		Yes	No	No	No	No	No	No	No
Solihull - Four Oaks : adj Home Farm	() 0	0	Yes	No	No	No	No	No	No	No
Solihull - Balsall Common : opp Heart of England	1	L 0	0	Yes	No	No	No	No	No	No	No
Solihull - Meriden : before Meriden Green	4	1 2	. 3	Yes	Yes	Yes	Yes	Yes	Yes	Yes	Yes
Solihull - Meriden : after Meriden Green				Yes	Yes	Yes	Yes	Yes	Yes	Yes	Yes
Coventry - Tile Hill South : opp Peeping Tom	1	L 0	1	Yes	No	No	No	Yes	No	No	No
Coventry - Tile Hill South : adj Peeping Tom	1	L 0	1		No	No	No	Yes	No	No	No
Solihull - Balsall Common : o/s Heart of England	() 0		Yes	No	No	No	No	No	No	No
Solihull - Needlers End : adj Barston Lane		L 0	0	Yes	No	No	No	No	No	No	No
Solihull - Needlers End : opp Barston Lane	1	L 0	0	Yes	No	No	No	No	No	No	No
Solihull - Meriden : adj Somers Rd	3	3 2	. 3	Yes	No	Yes	Yes	Yes	Yes	Yes	No
Solihull - Carol Green : opp Council Houses	(0	0	Yes	No	No	No	No	No	No	No
Solihull - Meriden : opp Leys Lane	2			Yes	Yes	Yes	Yes	Yes	Yes	Yes	Yes
Solihull - Needlers End : before Balsall St	2	2 0	2	Yes	No	Yes	No	Yes	No	No	No
Solihull - Needlers End : after Balsall St	2			Yes	No	Yes	No	Yes	No	No	No
Solihull - Needlers End : after Dunchurch Close	2			Yes	No	Yes	No	Yes	No	No	No
Solihull - Bickenhill : opp Church Lane	3	3 2	3	Yes	No	Yes	Yes	Yes	Yes	Yes	No
Coventry - Tile Hill South : adj Water Tower	1	. 0	1		No	No	No	Yes	No	No	No
Solihull - Birmingham Airport : Falcon Way, W-bo	6	5 5		Yes	Yes	Yes	Yes	Yes	Yes	Yes	Yes
Coventry - Pickford Green : adj James Dawson Dri				Yes	Yes	Yes	Yes	Yes	Yes	Yes	Yes
Solihull - Millisons Wood : adj Albert Rd				Yes	Yes	Yes	Yes	Yes	Yes	Yes	Yes
Solihull - Millisons Wood : opp Albert Rd	1	_	-		No	No	No	Yes	No	No	No
Solihull - Balsall Common : adj The White Horse	1			Yes	No	No	No	Yes	No	No	No
Solihull - Balsall Common : after Kenilworth Rd	() 0		Yes	No	No	No	No	No	No	No
Solihull - Balsall Common : before Kenilworth Rd				Yes	No	No	No	No	No	No	No
Solihull - Balsall Common : opp Hallmeadow Rd	1	L 0	1	Yes	No	No	No	Yes	No	No	No
Solihull - Carol Green : opp Little Beanit Farm	1	L 0	1	Yes	No	No	No	Yes	No	No	No
Solihull - Carol Green : adj Little Beanit Farm	1				No	No	No	Yes	No	No	No
Solihull - Balsall Common : adj Catchems Corner	1	L 0	1	Yes	No	No	No	Yes	No	No	No
Solihull - Balsall Common : opp Catchems Corner	1	1 0	1	Yes	No	No	No	Yes	No	No	No
Solihull - Balsall Common : adj Wootton Green La	(0		Yes	No	No	No	No	No	No	No
Solihull - Elmdon : adj Goodway Rd	4	1 2	. 3	Yes	Yes	Yes	Yes	Yes	Yes	Yes	Yes
Solihull - Elmdon : opp Goodway Rd	4	1 2	. 3	Yes	Yes	Yes	Yes	Yes	Yes	Yes	Yes
Solihull - Carol Green : opp Nailcote Lane	1	L 0	1	Yes	No	No	No	Yes	No	No	No
Solihull - Carol Green : adjacent Bridge	1	L 0		Yes	No	No	No	Yes	No	No	No
Solihull - Carol Green : before Bridge	1	L 0	1	Yes	No	No	No	Yes	No	No	No
Solihull - Meriden : adj Hampton Grange	3	3 2	. 3	Yes	No	Yes	Yes	Yes	Yes	Yes	No
Solihull - Meriden : opp Hampton Grange	3			Yes	No	Yes	Yes	Yes	Yes	Yes	No
Solihull - Hampton in Arden : opp Patrick Farm	1	L 0	1		No	No	No	Yes	No	No	No
Solihull - Hampton in Arden : adj Patrick Farm	1	L 0		Yes	No	No	No	Yes	No	No	No
Solihull - Birmingham Airport : B'ham Airport Bu	3	3 2	. 3	Yes	No	Yes	Yes	Yes	Yes	Yes	No

Name	Average Mon 7am- 7pm	Average Mon 7pm 11pm	Average Sat 7am- 7pm	Within 400m of SMBC boundary?	Daytime frequency of 15 minutes or better? (average on Monday between 7am- 7pm)	Daytime frequency of 30 minutes or better? (average on Monday between 7am- 7pm)	Evening frequency of 60 minutes or better? (average on Monday between 7pm- 11pm)	Weekend daytime frequency of 60 minutes or better? (average on Saturday between 7am-7pm)	Evening and Weekend frequency of 60 minutes or better?	Daytime frequency of 30 minutes or better and evening/weekend frequency of 60 minutes or better	Daytime frequency of 15 minutes or better and evening/weekend frequency of 60 minutes or better
Coventry - Tile Hill South : opp Water Tower	1	. 0	1	Yes	No	No	No	Yes	No	No	No
Solihull - Carol Green : opp Electricity Station	1		1	Yes	No	No	No	Yes	No	No	No
Solihull - Carol Green : adj Electricity Station	1	. 0	1	Yes	No	No	No	Yes	No	No	No
Solihull - Carol Green : opp Lant Close	C	0	0	Yes	No	No	No	No	No	No	No
Solihull - Balsall Common : opp Wootton Green La	C	0	0	Yes	No	No	No	No	No	No	No
Solihull - Balsall Common : Balsall Common Prima	1	. 0	1	Yes	No	No	No	Yes	No	No	No
Solihull - Balsall Common : opp Balsall Common P	2	. 0	1	Yes	No	Yes	No	Yes	No	No	No
Solihull - Balsall Common : after Balsall Common	2	. 0	2		No	Yes	No	Yes	No	No	No
Solihull - Balsall Common : before Balsall Commo	2	. 0	2	Yes	No	Yes	No	Yes	No	No	No
Solihull - Berkswell : adj Park Lane	C	0	0	Yes	No	No	No	No	No	No	No
Solihull - Berkswell : opp Park Lane	C	0	0	Yes	No	No	No	No	No	No	No
Solihull - Carol Green : adjacent Rough Close	C	0	0	Yes	No	No	No	No	No	No	No
Solihull - Birmingham Airport : B'ham Airport Bu	6	5	5	Yes	Yes	Yes	Yes	Yes	Yes	Yes	Yes
Solihull - Birmingham Airport : B'ham Airport Bu	3	2	3	Yes	No	Yes	Yes	Yes	Yes	Yes	No
Solihull - National Exhibition Centre : Birmingh	6	2	3	Yes	Yes	Yes	Yes	Yes	Yes	Yes	Yes
Solihull - National Exhibition Centre : Birmingh	4	. 2	3	Yes	Yes	Yes	Yes	Yes	Yes	Yes	Yes
Solihull - National Exhibition Centre : Birmingh	10	5	6	Yes	Yes	Yes	Yes	Yes	Yes	Yes	Yes
Solihull - Temple Balsall : adj Watery Lane	1	. 0	1	Yes	No	No	No	Yes	No	No	No
Solihull - Carol Green : adj Lant Close	C		0	Yes	No	No	No	No	No	No	No
Solihull - Stonebridge : adj Cornets End Lane	C	0	0	Yes	No	No	No	No	No	No	No
Solihull - Balsall Common : adj Hallmeadow Rd	1	. 0	1	Yes	No	No	No	Yes	No	No	No
Solihull - Bickenhill : after M42 Motorway Bridg	1	. 0	1	Yes	No	No	No	Yes	No	No	No
Solihull - Bickenhill : before M42 Motorway Brid	1	. 0	1	Yes	No	No	No	Yes	No	No	No
Solihull - Catherine de Barnes Heath : adj The B	1	. 0	1	Yes	No	No	No	Yes	No	No	No
Solihull - Bentley Heath : opp Widney Stores	1	. 1	1	Yes	No	No	Yes	Yes	Yes	No	No
Solihull - Lode Heath : after Solihull By Pass	1	. 0	1	Yes	No	No	No	Yes	No	No	No
Solihull - Copt Heath : adj Ravenshaw Way	3	1	3	Yes	No	Yes	Yes	Yes	Yes	Yes	No
Solihull - Knowle : opp Lansdowne Farm	1	. 0	1	Yes	No	No	No	Yes	No	No	No
Solihull - Dorridge : The Railway,	1	. 1	1	Yes	No	No	Yes	Yes	Yes	No	No
Solihull - Dorridge : opp The Railway	1	. 1	1	Yes	No	No	Yes	Yes	Yes	No	No
Solihull - Dorridge : opp Hartlebury Close	1	. 1	1	Yes	No	No	Yes	Yes	Yes	No	No
Solihull - Illshaw Heath : opp Gate Lane	1	. 0	1	Yes	No	No	No	Yes	No	No	No
Solihull - Illshaw Heath : adj Kineton Lane	1	. 0	1	Yes	No	No	No	Yes	No	No	No
Solihull - Illshaw Heath : opp Kineton Lane	1	. 1	1	Yes	No	No	Yes	Yes	Yes	No	No
Solihull - Copt Heath : opp Lightwood Close	3	1	3	Yes	No	Yes	Yes	Yes	Yes	Yes	No
Solihull - Bentley Heath : before Widney Rd	1	. 1	1	Yes	No	No	Yes	Yes	Yes	No	No
Solihull - Fen End : opposite Honiley Rd	1	. 0	1	Yes	No	No	No	Yes	No	No	No
Solihull - Fen End : adjacent Honiley Rd	1	. 0	0	Yes	No	No	No	No	No	No	No
Solihull - Dorridge : adj Widney Rd	1	. 1	1	Yes	No	No	Yes	Yes	Yes	No	No
Solihull - Dorridge : opp Widney Rd	1	. 1	1	Yes	No	No	Yes	Yes	Yes	No	No
Solihull - Knowle : at Knowle Green Terminus	3	2		Yes	No	Yes	Yes	Yes	Yes	Yes	No
Solihull - Fen End : opposite Fernhill Lane	1	. 0	1	Yes	No	No	No	Yes	No	No	No
Solihull - Fen End : adjacent Fernhill Lane	1	. 0	1	Yes	No	No	No	Yes	No	No	No
Solihull - Chadwick End : adj Bakers Lane	1	. 0	0	Yes	No	No	No	No	No	No	No
•											

Name	Average Mon 7am- 7pm	Average Mon 7pm 11pm	Average Sat 7am- 7pm	Within 400m of SMBC boundary?	Daytime frequency of 15 minutes or better? (average on Monday between 7am- 7pm)	Daytime frequency of 30 minutes or better? (average on Monday between 7am- 7pm)	Evening frequency of 60 minutes or better? (average on Monday between 7pm- 11pm)	Weekend daytime frequency of 60 minutes or better? (average on Saturday between 7am-7pm)	Evening and Weekend frequency of 60 minutes or better?	Daytime frequency of 30 minutes or better and evening/weekend frequency of 60 minutes or better	Daytime frequency of 19 minutes or better and evening/weekend frequency of 60 minutes or better
Solihull - Copt Heath : opp Jacobean Lane	3	3 1	3	Yes	No	Yes	Yes	Yes	Yes	Yes	No
Solihull - Copt Heath : opp Lady Byron Lane	3		3		No	Yes	Yes	Yes	Yes	Yes	No
Solihull - Hockley Heath : adj Aylesbury Rd		2 2	2	Yes	No	Yes	Yes	Yes	Yes	Yes	No
Solihull - Hockley Heath : Aylesbury Rd,		1 0	1		No	No	No	Yes	No	No	No
Solihull - Hockley Heath : opp The Wharf	:	1 1	1		No	No	Yes	Yes	Yes	No	No
Solihull - Bentley Heath : after Purnells Way		1 1	1		No	No	Yes	Yes	Yes	No	No
Solihull - Copt Heath : adj Lady Byron Lane	3		3		No	Yes	Yes	Yes	Yes	Yes	No
Meer End : after Table Oak Lane		1 0	0		No	No	No	No	No	No	No
Solihull - Cheswick Green : adj Vicarage Rd		2 2	2		No	Yes	Yes	Yes	Yes	Yes	No
Solihull - Cheswick Green : before Vicarage Rd		2 1	2	Yes	No	Yes	Yes	Yes	Yes	Yes	No
Solihull - Tilehouse Green : opp Smith's Lane	3		1	Yes	No	No	Yes	Yes	Yes	No	No
Solihull - Bentley Heath : opp Mill Lane	(0 0	0	Yes	No	No	No	No	No	No	No
Solihull - Bentley Heath : adj Mill Lane	(0	0	Yes	No	No	No	No	No	No	No
Solihull - Bentley Heath : adj Tilehouse Green L	(0	0	Yes	No	No	No	No	No	No	No
Solihull - Bentley Heath : opp Tilehouse Green L	(0	0	Yes	No	No	No	No	No	No	No
Solihull - Copt Heath : adj Lightwood Close	3	3 1	3	Yes	No	Yes	Yes	Yes	Yes	Yes	No
Solihull - Copt Heath : adj Jacobean Lane	3	3 1	3	Yes	No	Yes	Yes	Yes	Yes	Yes	No
Solihull - Tilehouse Green : adj Smith's Lane	:	1 1	1	Yes	No	No	Yes	Yes	Yes	No	No
Solihull - Tilehouse Green : adj Hawkshead Drive	:	1 1	1	Yes	No	No	Yes	Yes	Yes	No	No
Solihull - Tilehouse Green : opp Hawkshead Drive	:	1 1	1	Yes	No	No	Yes	Yes	Yes	No	No
Solihull - Bentley Heath : opp Hurst Green Rd	:	1 1	1	Yes	No	No	Yes	Yes	Yes	No	No
Solihull - Knowle : opp Lodge Rd	(0 0	0	Yes	No	No	No	No	No	No	No
Solihull - Knowle : adj Knowle Green Church	1	2 0	2	Yes	No	Yes	No	Yes	No	No	No
Solihull - Knowle : opp Knowle Green Church	3	3 1	3	Yes	No	Yes	Yes	Yes	Yes	Yes	No
Solihull - Knowle : adj Lodge Rd	3	3 1	3	Yes	No	Yes	Yes	Yes	Yes	Yes	No
Solihull - Knowle : opp Arden Vale Rd	3	3 1	3	Yes	No	Yes	Yes	Yes	Yes	Yes	No
Solihull - Chadwick End : opp Bakers Lane	:	1 0	1	Yes	No	No	No	Yes	No	No	No
Solihull - Tidbury Green : opp Rumbush Lane	(0 0	0	Yes	No	No	No	No	No	No	No
Solihull - Dickens Heath : adj Fishers Drive	:	1 0	1	Yes	No	No	No	Yes	No	No	No
Solihull - Cheswick Green : opp Coppice Walk	:	2 2	2	Yes	No	Yes	Yes	Yes	Yes	Yes	No
Solihull - Needlers End : opp Needlers End Lane	:	1 0	0	Yes	No	No	No	No	No	No	No
Solihull - Needlers End : adj Needlers End Lane	:	1 0	0	Yes	No	No	No	No	No	No	No
Solihull - Needlers End : adj Old Saracens Head	:	1 0	0	Yes	No	No	No	No	No	No	No
Solihull - Needlers End : opp Old Saracens Head	:	1 0	0	Yes	No	No	No	No	No	No	No
Solihull - Temple Balsall : after Balsall St	:	1 0	1	Yes	No	No	No	Yes	No	No	No
Solihull - Temple Balsall : before Balsall St	1	1 0	1	Yes	No	No	No	Yes	No	No	No
Solihull - Fen End : opp Oakley Estate	:	1 0	1	Yes	No	No	No	Yes	No	No	No
Solihull - Cheswick Green : adj Coppice Walk	2	2 1	2	Yes	No	Yes	Yes	Yes	Yes	Yes	No
Solihull - Catherine de Barnes Heath : opp The B	:	1 0	1	Yes	No	No	No	Yes	No	No	No
Solihull - Catherine de Barnes Heath : opp Field	:	1 0	1	Yes	No	No	No	Yes	No	No	No
Solihull - Catherine de Barnes Heath : adj Field	:	1 0	1	Yes	No	No	No	Yes	No	No	No
Solihull - Hockley Heath : adj The Barn Restaura	2	2 1	2	Yes	No	Yes	Yes	Yes	Yes	Yes	No
Solihull - Hockley Heath : opp The Barn Restaura		2 2	2	Yes	No	Yes	Yes	Yes	Yes	Yes	No
Solihull - Dorridge : opp St Theresa Church	:	1 1	1	Yes	No	No	Yes	Yes	Yes	No	No

Name	Average Mon 7am- 7pm	Average Mon 7pm 11pm	Average · Sat 7am- 7pm	Within 400m of SMBC boundary?	Daytime frequency of 15 minutes or better? (average on Monday between 7am- 7pm)	Daytime frequency of 30 minutes or better? (average on Monday between 7am- 7pm)	Evening frequency of 60 minutes or better? (average on Monday between 7pm- 11pm)	Weekend daytime frequency of 60 minutes or better? (average on Saturday between 7am-7pm)	Evening and Weekend frequency of 60 minutes or better?	Daytime frequency of 30 minutes or better and evening/weekend frequency of 60 minutes or better	Daytime frequency of 15 minutes or better and evening/weekend frequency of 60 minutes or better
Solihull - Dorridge : Dorridge Rail Station,		1 3	4	Yes	Yes	Yes	Yes	Yes	Yes	Yes	Yes
Solihull - Dorridge : adj St Theresa Church	1			Yes	No	No	Yes	Yes	Yes	No	No
Solihull - Bentley Heath : adj Hurst Green Rd	1			Yes	No	No	Yes	Yes	Yes	No	No
Solihull - Bentley Heath : after Mill Lane	1				No	No	Yes	Yes	Yes	No	No
Solihull - Bentley Heath : before Mill Lane	1				No	No	Yes	Yes	Yes	No	No
Solihull - Balsall Common : adj Blythe Avenue	1			Yes	No	No	No	Yes	No	No	No
Solihull - Balsall Common : opp Blythe Avenue	1			Yes	No	No	No	Yes	No	No	No
Solihull - Cheswick Green : adjacent Lady Lane	2		_	Yes	No	Yes	Yes	Yes	Yes	Yes	No
Solihull - Three May Poles : before Dickens Heat	2				No	Yes	Yes	Yes	Yes	Yes	No
Solihull - Three May Poles : after Dickens Heath	2			Yes	No	Yes	Yes	Yes	Yes	Yes	No
Solihuli - Three May Poles : after Dickers Heath	1			Yes	No	No	Yes	Yes	Yes	No	No
, and the second	-	_	_								
Solihull - Three May Poles : Dog Kennel Lane,	1			Yes	No	No	Yes	Yes	Yes	No	No
Solihull - Cheswick Green : opp Willow Drive	(Yes	No	No	No	No No	No	No	No
Solihull - Cheswick Green : opposite The Saxon				Yes	No	No	No	No	No	No	No
Solihull - Cheswick Green : adjacent The Saxon	2			Yes	No	Yes	Yes	Yes	Yes	Yes	No
Solihull - Knowle : adj Lansdowne Farm	1			Yes	No	No	No	No	No	No	No
Solihull - Copt Heath : opp Ravenshaw Way	3			Yes	No	Yes	Yes	Yes	Yes	Yes	No
Solihull - Bentley Heath : adj Purnells Way	1		_		No	No	Yes	Yes	Yes	No	No
Solihull - Knowle : adj Lodge Rd	(Yes	No	No	No	No	No	No	No
Solihull - Dorridge : adj Hansell Drive	1	_	_	Yes	No	No	Yes	Yes	Yes	No	No
Solihull - Dorridge : opp Hansell Drive	1	_	_	Yes	No	No	Yes	Yes	Yes	No	No
Solihull - Illshaw Heath : adj Gate Lane	1		_		No	No	No	Yes	No	No	No
Solihull - Tidbury Green : after Lowbrook Lane	1				No	No	No	Yes	No	No	No
Solihull - Tidbury Green : before Lowbrook Lane	1			Yes	No	No	No	Yes	No	No	No
Solihull - Tidbury Green : Norton Lane,	2		_	Yes	No	Yes	No	Yes	No	No	No
Solihull - Tidbury Green : before Norton Lane	C) 0	0	Yes	No	No	No	No	No	No	No
Solihull - Bentley Heath : adj Packwood Close	1	. 1	1	Yes	No	No	Yes	Yes	Yes	No	No
Solihull - Bentley Heath : opp Packwood Close	1	. 1	. 1	Yes	No	No	Yes	Yes	Yes	No	No
Solihull - Bentley Heath : adj Bentley Heath P.O	() 0	0	Yes	No	No	No	No	No	No	No
Solihull - Dorridge : adj Hartlebury Close	1	. 1	1	Yes	No	No	Yes	Yes	Yes	No	No
Solihull - Bentley Heath : after Mill Lane	1	. 1	1	Yes	No	No	Yes	Yes	Yes	No	No
Solihull - Bentley Heath : before Mill Lane	1	. 1	. 1	Yes	No	No	Yes	Yes	Yes	No	No
Solihull - Bentley Heath : opp Oakhall Drive	1	l 1	. 1	Yes	No	No	Yes	Yes	Yes	No	No
Solihull - Bentley Heath : adj Oakhall Drive	1	l 1	. 1	Yes	No	No	Yes	Yes	Yes	No	No
Solihull - Three May Poles : opp Tythe Barn Lane	3	3 1	. 3	Yes	No	Yes	Yes	Yes	Yes	Yes	No
Solihull - Whitlocks End : adj Houndsfield Lane	1	. 0	1	Yes	No	No	No	Yes	No	No	No
Solihull - Whitlocks End : opp Houndsfield Lane	1	. 0	1	Yes	No	No	No	Yes	No	No	No
Solihull - Knowle : adj Arden Vale Rd	3	3 1	. 3	Yes	No	Yes	Yes	Yes	Yes	Yes	No
Solihull - Tidbury Green : adj Rumbush Lane	() 0	0	Yes	No	No	No	No	No	No	No
Solihull - National Exhibition Centre : opp Trin	3	3 2	. 3	Yes	No	Yes	Yes	Yes	Yes	Yes	No
Solihull - National Exhibition Centre : adj Trin	9	9 6	8	Yes	Yes	Yes	Yes	Yes	Yes	Yes	Yes
Solihull - Bentley Heath : after Widney Rd	1	. 1	1	Yes	No	No	Yes	Yes	Yes	No	No
Solihull - Hockley Heath : adj The Wharf	1	. 0	1	Yes	No	No	No	Yes	No	No	No
Solihull - Cheswick Green : opp Lloyds TSB Colle	1	. 1	1	Yes	No	No	Yes	Yes	Yes	No	No
•••											

Name	Average Mon 7am- 7pm	Average Mon 7pm 11pm	Average Sat 7am- 7pm	Within 400m of SMBC boundary?	Daytime frequency of 15 minutes or better? (average on Monday between 7am- 7pm)	Daytime frequency of 30 minutes or better? (average on Monday between 7am- 7pm)	Evening frequency of 60 minutes or better? (average on Monday between 7pm- 11pm)	Weekend daytime frequency of 60 minutes or better? (average on Saturday between 7am-7pm)	Evening and Weekend frequency of 60 minutes or better?	Daytime frequency of 30 minutes or better and evening/weekend frequency of 60 minutes or better	Daytime frequency of 15 minutes or better and evening/weekend frequency of 60 minutes or better
Solihull - Cheswick Green : adj Lloyds TSB Colle	1	. 1	1	Yes	No	No	Yes	Yes	Yes	No	No
Solihull - Cheswick Green : after Cheswick Green	1		1	Yes	No	No	Yes	Yes	Yes	No	No
Solihull - Cheswick Green : opp Cheswick Green S	(0	0	Yes	No	No	No	No	No	No	No
Solihull - Cheswick Green : after Willow Drive	1				No	No	Yes	Yes	Yes	No	No
Solihull - Bentley Heath : adj Widney Stores	1	. 1	1		No	No	Yes	Yes	Yes	No	No
Solihull - Lode Heath : before Solihull By Pass	1			Yes	No	No	No	Yes	No	No	No
Solihull - Chadwick End : opp Chadwick Manor	1			Yes	No	No	No	No	No	No	No
Solihull - Chadwick End : adj Chadwick Manor	1	. 0	1		No	No	No	Yes	No	No	No
Solihull - Balsall Common : adj Elmwood Close	1				No	No	No	Yes	No	No	No
Solihull - Fen End : adj Oakley Estate	1	. 0		Yes	No	No	No	No	No	No	No
Solihull - Fen End : adj Hill Top Close	1	. 0		Yes	No	No	No	Yes	No	No	No
Solihull - Fen End : opp Hill Top Close	1	. 0		Yes	No	No	No	No	No	No	No
Solihull - Chadwick End : adj Chadwick End Farm	1	. 0	1		No	No	No	Yes	No	No	No
Solihull - Chadwick End : opp Chadwick End Farm	1			Yes	No	No	No	No	No	No	No
Solihull - Chadwick End : after Warwick Rd	1				No	No	No	Yes	No	No	No
Solihull - Chadwick End : before Warwick Rd	1		_	Yes	No	No	No	No	No	No	No
Solihull - Knowle : adj Norton Green Lane	1		-	Yes	No	No	No	No	No	No	No
Solihull - Knowle : opp Norton Green Lane	1				No	No	No	Yes	No	No	No
Solihull - Cheswick Green : after Lady Lane	2		2	Yes	No	Yes	Yes	Yes	Yes	Yes	No
Solihull - Dickens Heath : opp Fishers Drive	1				No	No	No	Yes	No	No	No
Solihull - Three May Poles : adj Tythe Barn Lane	3		3	Yes	No	Yes	Yes	Yes	Yes	Yes	No
Solihull - Tidbury Green : by Red Lion	(Yes	No	No	No	No	No	No	No
Solihull - Tidbury Green : after Tilehouse Lane	1				No	No	No	Yes	No	No	No
Solihull - Tidbury Green : before Tilehouse Lane	1				No	No	No	Yes	No	No	No
Solihull - Hockley Heath : after Aylesbury Rd	1		1		No	No	Yes	Yes	Yes	No	No
Solihull - Widney : adj Kingsbrook Drive				Yes	No	No	No	No	No	No	No
Solihull - Widney : opp Kingsbrook Drive	(-	Yes	No	No	No	No	No	No	No
Solihull - Haslucks Green : opp Cole Green	2		-	Yes	Yes	Yes	Yes	Yes	Yes	Yes	Yes
Solihull - Shirley : adj Shirley Rail Stn	c			Yes	Yes	Yes	Yes	Yes	Yes	Yes	Yes
Solihull - Solihull Lodge : after Aqueduct Road	2	-	-	Yes	Yes	Yes	Yes	Yes	Yes	Yes	Yes
Solihull - Solihull Lodge : before Aqueduct Road	_			Yes	Yes	Yes	Yes	Yes	Yes	Yes	Yes
Solihull - Shirley : opp Yoxall Road	C			Yes	No	No	No	No	No	No	No
Solihull - Shirley : adj Light Hall School	2		2	Yes	No	Yes	Yes	Yes	Yes	Yes	No
Solihull - Monkspath : adjacent Hay Lane	-			Yes	No	No	No	No	No	No	No
Solihull - Monkspath : opposite Hay Lane	(Yes	No	No	No	No	No	No	No
Solihull - Monkspath : adj Hillwood Avenue	3		2	Yes	No	Yes	Yes	Yes	Yes	Yes	No
Solihull - Monkspath : opp Hillwood Avenue	3		2	Yes	No	Yes	Yes	Yes	Yes	Yes	No
Solihull - Monkspath : adj Elmbridge Drive	3				No	Yes	Yes	Yes	Yes	Yes	No
Solihull - Monkspath : opp Shelley Lane	9				No	Yes	Yes	Yes	Yes	Yes	No
Solihull - Monkspath : opp Monkspath Hall Rd	1	_			No	No	No	Yes	No	No	No
Solihull - Monkspath : adj Monkspath Hall Rd	1		_	Yes	No	No	No	Yes	No	No	No
Solihull - Monkspath : The Plough,	1		_		No	No	No	Yes	No	No	No
Solihull - Monkspath : adj The Plough	2		_		No	Yes	Yes	Yes	Yes	Yes	No
Solihull - Solihull Lodge : opp Solihull Lodge	7	_		Yes	Yes	Yes	Yes	Yes	Yes	Yes	Yes
Comman Comman Loage . Opp Comman Loage	,	2	U	103	103	103	163	163	103	163	103

Name	Average Mon 7am- 7pm	Average Mon 7pm 11pm	Average Sat 7am- 7pm	Within 400m of SMBC boundary?	Daytime frequency of 15 minutes or better? (average on Monday between 7am- 7pm)	Daytime frequency of 30 minutes or better? (average on Monday between 7am- 7pm)	Evening frequency of 60 minutes or better? (average on Monday between 7pm- 11pm)	Weekend daytime frequency of 60 minutes or better? (average on Saturday between 7am-7pm)	Evening and Weekend frequency of 60 minutes or better?	Daytime frequency of 30 minutes or better and evening/weekend frequency of 60 minutes or better	Daytime frequency of 15 minutes or better and evening/weekend frequency of 60 minutes or better
Solihull - Three May Poles : Lillington Rd,	2	2 1	2	Yes	No	Yes	Yes	Yes	Yes	Yes	No
Solihull - Haslucks Green : adj The Colebrook	5			Yes	Yes	Yes	Yes	Yes	Yes	Yes	Yes
Solihull - Solihull Lodge : after High St	2	1 2	3	Yes	Yes	Yes	Yes	Yes	Yes	Yes	Yes
Solihull - Haslucks Green : adj Cole Green	2			Yes	Yes	Yes	Yes	Yes	Yes	Yes	Yes
Solihull - Blossomfield : adj Highlands Rd	3	3 1	2	Yes	No	Yes	Yes	Yes	Yes	Yes	No
Solihull - Blossomfield : opp Highlands Rd	3	3 1			No	Yes	Yes	Yes	Yes	Yes	No
Solihull - Blossomfield : adj Stirling Rd	3				No	Yes	Yes	Yes	Yes	Yes	No
Solihull - Blossomfield : opp Stirling Rd	3				No	Yes	Yes	Yes	Yes	Yes	No
Solihull - Blossomfield : adj Monkspath Business	3		2		No	Yes	Yes	Yes	Yes	Yes	No
Solihull - Blossomfield : opp Monkspath Business	3	_			No	Yes	Yes	Yes	Yes	Yes	No
Solihull - Blossomfield : Brick Kiln Lane,	1			Yes	No	No	No	No	No	No	No
Solihull - Monkspath : after M	2				No	Yes	Yes	Yes	Yes	Yes	No
Solihull - Monkspath : before M	2				No	Yes	Yes	Yes	Yes	Yes	No
Solihull - Monkspath : opp Monkspath Hall Rd	3				No	Yes	Yes	Yes	Yes	Yes	No
Solihull - Hockley Heath : adj Aylesbury Rd	1			Yes	No	No	Yes	Yes	Yes	No	No
Solihull - Stonebridge : on Middle Bickenhill La		_		Yes	No	No	No	No	No	No	No
Solihull - Monkspath : opp Palefield Rd	3				No	Yes	Yes	Yes	Yes	Yes	No
Solihull - Millisons Wood : at A45 Bridge	2	-		Yes	Yes	Yes	Yes	Yes	Yes	Yes	Yes
Solihull - Solihull Lodge : adj Loxeley Ave	3				No	Yes	Yes	Yes	Yes	Yes	No
Solihull - Solihull Lodge : after Loxeley Ave	3			Yes	No	Yes	Yes	Yes	Yes	Yes	No
Solihull - Solihull Lodge : before High St	2			Yes	Yes	Yes	Yes	Yes	Yes	Yes	Yes
Solihull : adj Whitefields Rd	_			Yes	Yes	Yes	Yes	Yes	Yes	Yes	Yes
Solihull : opp Whitefields Rd	_	-	-	Yes	Yes	Yes	Yes	Yes	Yes	Yes	Yes
Solihull : on Whitefields Rd	(Yes	No	No	No	No	No	No	No
Solihull - Three May Poles : Baroda Farm,	1		-	Yes	No	No	Yes	Yes	Yes	No	No
Solihull - Three May Poles : opp Baroda Farm	2				No	Yes	Yes	Yes	Yes	Yes	No
Solihull - Monkspath : adj Highlands Rd		_		Yes	No	No	No	No	No	No	No
Solihull - Monkspath : opp Highlands Rd	(-	Yes	No	No	No	No	No	No	No
Solihull - Widney : opp Widney Manor Station	1		1	Yes	No	No	Yes	Yes	Yes	No	No
Solihull - Widney : adj Deer Park Way	2	1	3	Yes	Yes	Yes	Yes	Yes	Yes	Yes	Yes
Solihull - Widney : adj Stonebow Avenue	3				No	Yes	Yes	Yes	Yes	Yes	No
Solihull - Blossomfield : before Northdown Rd	1	. 0	0	Yes	No	No	No	No	No	No	No
Solihull - Three May Poles : adj Swallows Meadow	3	3 1	2	Yes	No	Yes	Yes	Yes	Yes	Yes	No
Solihull - Three May Poles : opp Swallows Meadow	3	3 1	2	Yes	No	Yes	Yes	Yes	Yes	Yes	No
Solihull - Widney : opp Deer Park Way	3	3 2	3	Yes	No	Yes	Yes	Yes	Yes	Yes	No
Solihull - Widney: opp St Alphege School	2	1 2	3	Yes	Yes	Yes	Yes	Yes	Yes	Yes	Yes
Solihull - Widney : adj St Alphege School	2	1	3	Yes	Yes	Yes	Yes	Yes	Yes	Yes	Yes
Solihull - Illshaw Heath : at Bus Terminal	3	3 2			No	Yes	Yes	Yes	Yes	Yes	No
Solihull - Three May Poles : adj Dog Kennel Lane	1	. 0		Yes	No	No	No	Yes	No	No	No
Solihull - Monkspath : adj Kettlebrook Rd	3				No	Yes	Yes	Yes	Yes	Yes	No
Solihull - Monkspath : opp Kettlebrook Rd	3				No	Yes	Yes	Yes	Yes	Yes	No
Solihull - Monkspath : adj Shelly Crescent	3				No	Yes	Yes	Yes	Yes	Yes	No
Solihull - Monkspath : opposite Stapenhall Rd	3	3 1			No	Yes	Yes	Yes	Yes	Yes	No
Solihull - Monkspath : adjacent Stapenhall Rd	3				No	Yes	Yes	Yes	Yes	Yes	No
· · · · ·											

Name	Average Mon 7am- 7pm	Average Mon 7pm 11pm	Average Sat 7am- 7pm	Within 400m of SMBC boundary?	Daytime frequency of 15 minutes or better? (average on Monday between 7am- 7pm)	Daytime frequency of 30 minutes or better? (average on Monday between 7am- 7pm)	Evening frequency of 60 minutes or better? (average on Monday between 7pm- 11pm)	Weekend daytime frequency of 60 minutes or better? (average on Saturday between 7am-7pm)	Evening and Weekend frequency of 60 minutes or better?	Daytime frequency of 30 minutes or better and evening/weekend frequency of 60 minutes or better	Daytime frequency of 19 minutes or better and evening/weekend frequency of 60 minutes or better
Solihull - Monkspath : opp Kemerton Way	3	3 1	2	Yes	No	Yes	Yes	Yes	Yes	Yes	No
Solihull - Monkspath : adj Kemerton Way	3		2		No	Yes	Yes	Yes	Yes	Yes	No
Solihull - Cheswick Green : before Creynolds Clo		2 2	2		No	Yes	Yes	Yes	Yes	Yes	No
Solihull - Solihull Lodge : before Canal Bridge	4		3		Yes	Yes	Yes	Yes	Yes	Yes	Yes
Solihull - Solihull Lodge : after Canal Bridge	4	4 2	3		Yes	Yes	Yes	Yes	Yes	Yes	Yes
Solihull - Haslucks Green : opp The Colebrook		5 2	4		Yes	Yes	Yes	Yes	Yes	Yes	Yes
Solihull - Three May Poles : opp Dog Kennel Lane		1 0	1		No	No	No	Yes	No	No	No
Solihull - Monkspath : adj Monkspath Hall Rd	3	3 1	2		No	Yes	Yes	Yes	Yes	Yes	No
Solihull - Blossomfield : adj Cranmore Boulevard		3 1	2	Yes	No	Yes	Yes	Yes	Yes	Yes	No
Solihull - Monkspath : opp Hillfield Park			2		No	Yes	Yes	Yes	Yes	Yes	No
Solihull - Monkspath : adj Hillfield Park	3	3 1	2	Yes	No	Yes	Yes	Yes	Yes	Yes	No
Solihull - Widney : before Knightcote Drive	3	3 1	2	Yes	No	Yes	Yes	Yes	Yes	Yes	No
Solihull - Haslucks Green : opp Oberon Drive	2	2 1	2	Yes	No	Yes	Yes	Yes	Yes	Yes	No
Solihull - Haslucks Green : Oberon Drive,		2 1	2	Yes	No	Yes	Yes	Yes	Yes	Yes	No
Solihull - Solihull Lodge : opp Prince Of Wales	8	3 2	7	Yes	Yes	Yes	Yes	Yes	Yes	Yes	Yes
Solihull - Solihull Lodge : adj Prince Of Wales	8	3 2	7	Yes	Yes	Yes	Yes	Yes	Yes	Yes	Yes
Solihull - Monkspath : adj Palefield Rd	3	3 1	2	Yes	No	Yes	Yes	Yes	Yes	Yes	No
Solihull - Shirley : Hurdis Rd,		2 1	2	Yes	No	Yes	Yes	Yes	Yes	Yes	No
Solihull - Shirley : adj Hurdis Rd		2 1	2	Yes	No	Yes	Yes	Yes	Yes	Yes	No
Solihull - Haslucks Green : Antony Rd,	:	2 1	2	Yes	No	Yes	Yes	Yes	Yes	Yes	No
Solihull - Haslucks Green : opp Antony Rd		2 1	2	Yes	No	Yes	Yes	Yes	Yes	Yes	No
Solihull - Blossomfield : at Marshall Lake Rd	(0 0			No	No	No	No	No	No	No
Solihull - Haslucks Green : adj Sansome Rd	4	4 2	3	Yes	Yes	Yes	Yes	Yes	Yes	Yes	Yes
Solihull - Haslucks Green : opp Sansome Rd		5 2	3	Yes	Yes	Yes	Yes	Yes	Yes	Yes	Yes
Solihull - Widney : after Knightcote Drive	(0 0	0	Yes	No	No	No	No	No	No	No
Solihull - Widney : adjacent Hollyberry Avenue	:	1 0	0	Yes	No	No	No	No	No	No	No
Solihull - Widney : opposite Hollyberry Avenue	:	1 0	0	Yes	No	No	No	No	No	No	No
Solihull - Monkspath : opp Farmhouse Way	3	3 1	2	Yes	No	Yes	Yes	Yes	Yes	Yes	No
Solihull - Three May Poles : after Stratford Rd	12	2 5	10	Yes	Yes	Yes	Yes	Yes	Yes	Yes	Yes
Solihull - Three May Poles : before Stratford Rd	13	3 7	10	Yes	Yes	Yes	Yes	Yes	Yes	Yes	Yes
Solihull - Solihull Lodge : adj Peterbrook Rise		1 0	1	Yes	No	No	No	Yes	No	No	No
Solihull - Solihull Lodge : opp Hargrave Rd	1	1 0	1	Yes	No	No	No	Yes	No	No	No
Solihull - Solihull Lodge : adj Hargrave Rd	:	1 0	1	Yes	No	No	No	Yes	No	No	No
Solihull - Blossomfield : after Northdown Rd	1	1 0	0	Yes	No	No	No	No	No	No	No
Solihull - Solihull Lodge : opp Gorleston Rd	3	3 1	3	Yes	No	Yes	Yes	Yes	Yes	Yes	No
Solihull - Solihull Lodge : adj Gorleston Rd	3	3 1	3	Yes	No	Yes	Yes	Yes	Yes	Yes	No
Solihull - Widney : opp Stonebow Avenue	3	3 1	2	Yes	No	Yes	Yes	Yes	Yes	Yes	No
Solihull - Solihull Lodge : adj Greenslade Rd	8	3 2	7	Yes	Yes	Yes	Yes	Yes	Yes	Yes	Yes
Solihull - Solihull Lodge : adj Solihull Lodge		7 2	6	Yes	Yes	Yes	Yes	Yes	Yes	Yes	Yes
Solihull - Solihull Lodge : adj Peterbrook Schoo	4	4 2	3	Yes	Yes	Yes	Yes	Yes	Yes	Yes	Yes
Solihull - Solihull Lodge : opp Peterbrook Schoo	4	4 2	3	Yes	Yes	Yes	Yes	Yes	Yes	Yes	Yes
Solihull - Monkspath : adj Farmhouse Way	3	3 1	2	Yes	No	Yes	Yes	Yes	Yes	Yes	No
Solihull - Widney : Whitefields Rd,	(0 0	0	Yes	No	No	No	No	No	No	No
Solihull - Monkspath : opp Rainsbrook Drive	:	3 1	2	Yes	No	Yes	Yes	Yes	Yes	Yes	No

Name	Average Mon 7am- 7pm	Average Mon 7pm 11pm	Average · Sat 7am- 7pm	Within 400m of SMBC boundary?	Daytime frequency of 15 minutes or better? (average on Monday between 7am- 7pm)	Daytime frequency of 30 minutes or better? (average on Monday between 7am- 7pm)	Evening frequency of 60 minutes or better? (average on Monday between 7pm- 11pm)	Weekend daytime frequency of 60 minutes or better? (average on Saturday between 7am-7pm)	Evening and Weekend frequency of 60 minutes or better?	Daytime frequency of 30 minutes or better and evening/weekend frequency of 60 minutes or better	Daytime frequency of 15 minutes or better and evening/weekend frequency of 60 minutes or better
Solihull - Monkspath : adj Rainsbrook Drive	3	1	2	Yes	No	Yes	Yes	Yes	Yes	Yes	No
Solihull - Monkspath : adj Caldeford Avenue	(0	0	Yes	No	No	No	No	No	No	No
Solihull - Three May Poles : opp Lillington Road	2	. 1	2	Yes	No	Yes	Yes	Yes	Yes	Yes	No
Solihull - Three May Poles : opp Baxters Rd	2	! 1	2	Yes	No	Yes	Yes	Yes	Yes	Yes	No
Solihull - Three May Poles : adj Baxters Rd	2	! 1	2		No	Yes	Yes	Yes	Yes	Yes	No
Solihull - Three May Poles : opp Blackford Rd	2	. 1			No	Yes	Yes	Yes	Yes	Yes	No
Solihull - Three May Poles : Blackford Rd,	2	. 1	2	Yes	No	Yes	Yes	Yes	Yes	Yes	No
Solihull - Three May Poles : nr Micklehill Drive	() 0	0	Yes	No	No	No	No	No	No	No
Solihull - Three May Poles : Maxstoke Croft,	2	. 1	2	Yes	No	Yes	Yes	Yes	Yes	Yes	No
Solihull - Three May Poles : opp Maxstoke Croft	2	1	2	Yes	No	Yes	Yes	Yes	Yes	Yes	No
Solihull - Blossomfield : adj Marshall Lake Rd	1	. 0		Yes	No	No	No	No	No	No	No
Solihull - Blossomfield : Marshall Lake Rd,	1	. 0	0	Yes	No	No	No	No	No	No	No
Solihull - Three May Poles : Marshall Lake Rd,		. 2		Yes	Yes	Yes	Yes	Yes	Yes	Yes	Yes
Solihull - Blossomfield : after Cranmore Bouleva	3		2	Yes	No	Yes	Yes	Yes	Yes	Yes	No
Solihull - Illshaw Heath : adj St James Place	1	. 1	1	Yes	No	No	Yes	Yes	Yes	No	No
Solihull - Illshaw Heath : opp St James Place	1			Yes	No	No	Yes	Yes	Yes	No	No
Solihull - Widney : after Widney Manor Station	2	. 1	3	Yes	Yes	Yes	Yes	Yes	Yes	Yes	Yes
Solihull - Widney : near Widney Manor Station	3			Yes	No	Yes	Yes	Yes	Yes	Yes	No
Solihull - Widney : after Monkspath Hall Rd	1			Yes	No	No	No	No	No	No	No
Solihull - Widney : before Monkspath Hall Rd	1			Yes	No	No	No	No	No	No	No
Solihull - Widney : adj Widney Manor Station	1	. 1	1		No	No	Yes	Yes	Yes	No	No
Solihull - Solihull Lodge : opp Peterbrook Rise	1	. 0			No	No	No	Yes	No	No	No
Solihull - Monkspath : opp Lakeside Drive	() 0		Yes	No	No	No	No	No	No	No
Solihull - Monkspath : adj Lakeside Drive) 0	0	Yes	No	No	No	No	No	No	No
Solihull - Monkspath : opp Caldeford Avenue	(-	Yes	No	No	No	No	No	No	No
Solihull - Haslucks Green : adj Newborough Rd				Yes	Yes	Yes	Yes	Yes	Yes	Yes	Yes
Solihull - Haslucks Green : opp Newborough Rd	8				Yes	Yes	Yes	Yes	Yes	Yes	Yes
Solihull - Haslucks Green : opp Blythsford Rd	2		3		Yes	Yes	Yes	Yes	Yes	Yes	Yes
Solihull - Haslucks Green : adj Blythsford Rd	2		3	Yes	Yes	Yes	Yes	Yes	Yes	Yes	Yes
Solihull - Blossomfield : opp Solihull College	19				Yes	Yes	Yes	Yes	Yes	Yes	Yes
Solihull : Solihull Station Interchange, Stand F	27				Yes	Yes	Yes	Yes	Yes	Yes	Yes
Solihull : adj Solihull Fire Station			4	Yes	Yes	Yes	Yes	Yes	Yes	Yes	Yes
Solihull : opp Solihull Fire Station	6	5 1	6	Yes	Yes	Yes	Yes	Yes	Yes	Yes	Yes
Solihull - Lode Heath : Bushell Drive,	1			Yes	No	No	No	Yes	No	No	No
Solihull - Lode Heath : adj Oakland Close	1	. 0	1		No	No	No	Yes	No	No	No
Solihull - Lode Heath : adj Yew Tree Lane	1	. 0		Yes	No	No	No	Yes	No	No	No
Solihull - Lode Heath : opp Yew Tree Lane	() 0	0	Yes	No	No	No	No	No	No	No
Solihull : adj Marsh Lane	3		3	Yes	No	Yes	Yes	Yes	Yes	Yes	No
Solihull : opp Marsh Lane	3	_		Yes	No	Yes	Yes	Yes	Yes	Yes	No
Solihull - Lode Heath : opp Oakland Close	2			Yes	No	Yes	No	Yes	No	No	No
Solihull - Shirley : adjacent Sutherland Ave	10			Yes	Yes	Yes	Yes	Yes	Yes	Yes	Yes
Solihull - Shirley : before Bishopton Close	16				Yes	Yes	Yes	Yes	Yes	Yes	Yes
Solihull - Shirley : after Bishopton Close	15				Yes	Yes	Yes	Yes	Yes	Yes	Yes
Solihull - Shirley : near Sainsbury's	15				Yes	Yes	Yes	Yes	Yes	Yes	Yes
,,		•	_0								

Name	Average Mon 7am- 7pm	Average Mon 7pm 11pm	Average Sat 7am- 7pm	Within 400m of SMBC boundary?	Daytime frequency of 15 minutes or better? (average on Monday between 7am- 7pm)	Daytime frequency of 30 minutes or better? (average on Monday between 7am- 7pm)	Evening frequency of 60 minutes or better? (average on Monday between 7pm- 11pm)	Weekend daytime frequency of 60 minutes or better? (average on Saturday between 7am-7pm)	Evening and Weekend frequency of 60 minutes or better?	Daytime frequency of 30 minutes or better and evening/weekend frequency of 60 minutes or better	Daytime frequency of 15 minutes or better and evening/weekend frequency of 60 minutes or better
Solihull - Shirley : adj Sainsbury's	16	7	12	Yes	Yes	Yes	Yes	Yes	Yes	Yes	Yes
Solihull - Three May Poles : adj Our Lady of the	15		13	Yes	Yes	Yes	Yes	Yes	Yes	Yes	Yes
Solihull - Blossomfield : opp Cranmore Rd	13		10	Yes	Yes	Yes	Yes	Yes	Yes	Yes	Yes
Solihull - Shirley : adj School Rd	15		12	Yes	Yes	Yes	Yes	Yes	Yes	Yes	Yes
Solihull - Haslucks Green : adj Skelcher Rd	4		3	Yes	Yes	Yes	Yes	Yes	Yes	Yes	Yes
Solihull - Sharmans Cross : adj Prospect Lane	5			Yes	Yes	Yes	Yes	Yes	Yes	Yes	Yes
Solihull - Sharmans Cross : opp Prospect Lane	3		3	Yes	No	Yes	Yes	Yes	Yes	Yes	No
Solihull - Sharmans Cross : adj Sharmans Cross J	5			Yes	Yes	Yes	Yes	Yes	Yes	Yes	Yes
Solihull - Hampton in Arden : opp Hampton-in-Ard	1		1	Yes	No	No	No	Yes	No	No	No
Solihull - Shirley: opp Thornyfield Rd	10			Yes	Yes	Yes	Yes	Yes	Yes	Yes	Yes
Solihull - Blossomfield : opp Longmore Rd	13		10		Yes	Yes	Yes	Yes	Yes	Yes	Yes
Solihull - Blossomfield : adj Longmore Rd	12			Yes	Yes	Yes	Yes	Yes	Yes	Yes	Yes
Solihull - Blossomfield : adj Charles Rd	13			Yes	Yes	Yes	Yes	Yes	Yes	Yes	Yes
•	12		-	Yes		Yes	Yes			Yes	Yes
Solihull - Blossomfield : opp Charles Rd					Yes			Yes	Yes		
Solihull - Three May Poles : after Allotments	1		1	Yes	No	No	Yes	Yes	Yes	No	No
Solihull - Sharmans Cross : opp Sharmans Cross R	1			Yes	No	No	No	Yes	No No	No	No
Solihull : opp School Lane	1		1	Yes	No	No	No	Yes	No	No	No
Solihull : adj School Lane	3		3	Yes	No	Yes	No	Yes	No	No	No
Solihull : opp Brueton Avenue	3		3	Yes	No	Yes	Yes	Yes	Yes	Yes	No
Solihull : adj Brueton Avenue	3			Yes	No	Yes	Yes	Yes	Yes	Yes	No
Solihull - Sharmans Cross : before Stonor Park R	1			Yes	No	No	No	Yes	No	No	No
Solihull - Sharmans Cross : after Stonor Park Rd	1		1	Yes	No	No	No	Yes	No	No	No
Olton : after Ulverley Green Rd	10			Yes	Yes	Yes	Yes	Yes	Yes	Yes	Yes
Solihull - Sharmans Cross : opp Danford Lane	9	_		Yes	Yes	Yes	Yes	Yes	Yes	Yes	Yes
Solihull - Sharmans Cross : adj Danford Lane	9			Yes	Yes	Yes	Yes	Yes	Yes	Yes	Yes
Solihull - Sharmans Cross : adj Prospect Lane	0	-	0	Yes	No	No	No	No	No	No	No
Solihull - Sharmans Cross : opp Robin Hood Cemet	2		2	Yes	No	Yes	No	Yes	No	No	No
Solihull - Sharmans Cross : adj Robin Hood Cemet	2		_		No	Yes	No	Yes	No	No	No
Solihull - Sharmans Cross : adj Ralph Rd	2		2		No	Yes	No	Yes	No	No	No
Solihull - Sharmans Cross : opp Baxterley Green	2		2		No	Yes	No	Yes	No	No	No
Solihull - Sharmans Cross : adj Baxterley Green	2		2	Yes	No	Yes	No	Yes	No	No	No
Solihull - Sharmans Cross : after Streetsbrook R	2				No	Yes	No	Yes	No	No	No
Solihull - Sharmans Cross : before Streetsbrook	2		2	Yes	No	Yes	No	Yes	No	No	No
Solihull : Solihull Station Interchange, Stand D	19	7	16	Yes	Yes	Yes	Yes	Yes	Yes	Yes	Yes
Solihull : before Malvern Park Avenue	1		1	Yes	No	No	Yes	Yes	Yes	No	No
Solihull : after Malvern Park Avenue	1	. 1	1	Yes	No	No	Yes	Yes	Yes	No	No
Solihull - Sharmans Cross : adj Yoxall Rd	6	1		Yes	Yes	Yes	Yes	Yes	Yes	Yes	Yes
Solihull - Blossomfield : opp Hollyfield Avenue	6	1	5	Yes	Yes	Yes	Yes	Yes	Yes	Yes	Yes
Olton : adj Warwick Grove	8	3	5	Yes	Yes	Yes	Yes	Yes	Yes	Yes	Yes
Olton : opposite Olton Station	4	. 0	3	Yes	Yes	Yes	No	Yes	No	No	No
Olton : outside Olton Station	2	. 0	2	Yes	No	Yes	No	Yes	No	No	No
Olton : before Olton Station	0	0	0	Yes	No	No	No	No	No	No	No
Solihull - Blossomfield : adj Blossomfield Schoo	1	. 0	0	Yes	No	No	No	No	No	No	No
Solihull - Blossomfield : Grandborough Drive,	0	0	0	Yes	No	No	No	No	No	No	No

Name	Average Mon 7am- 7pm	Average Mon 7pm 11pm	Average · Sat 7am- 7pm	Within 400m of SMBC boundary?	Daytime frequency of 15 minutes or better? (average on Monday between 7am- 7pm)	Daytime frequency of 30 minutes or better? (average on Monday between 7am- 7pm)	Evening frequency of 60 minutes or better? (average on Monday between 7pm- 11pm)	Weekend daytime frequency of 60 minutes or better? (average on Saturday between 7am-7pm)	Evening and Weekend frequency of 60 minutes or better?	Daytime frequency of 30 minutes or better and evening/weekend frequency of 60 minutes or better	Daytime frequency of 15 minutes or better and evening/weekend frequency of 60 minutes or better
Solihull - Blossomfield : adj St Peters School	1	. 0	0	Yes	No	No	No	No	No	No	No
Solihull - Blossomfield : opp St Peters School	C	0	0	Yes	No	No	No	No	No	No	No
Solihull - Sharmans Cross : adj Bryanston Rd	1	. 0	1	Yes	No	No	No	Yes	No	No	No
Solihull - Sharmans Cross : opp Bryanston Rd	C	0	0	Yes	No	No	No	No	No	No	No
Solihull - Kineton Green : adj Gunns Way	2	2 0	2	Yes	No	Yes	No	Yes	No	No	No
Solihull - Kineton Green : opp Allesley Rd	2	2 0	2	Yes	No	Yes	No	Yes	No	No	No
Solihull - Kineton Green : adj Allesley Rd	2	2 0			No	Yes	No	Yes	No	No	No
Solihull - Kineton Green : opp Junior School	2	2 0	2	Yes	No	Yes	No	Yes	No	No	No
Solihull - Kineton Green : adj Junior School	2	2 0	2	Yes	No	Yes	No	Yes	No	No	No
Solihull - Sharmans Cross : adj Woodside Way	5	5 1	5	Yes	Yes	Yes	Yes	Yes	Yes	Yes	Yes
Solihull - Sharmans Cross : opp Woodside Way	5	5 1	4	Yes	Yes	Yes	Yes	Yes	Yes	Yes	Yes
Solihull - Sharmans Cross : opp Lawnswood Avenue	() 0	0	Yes	No	No	No	No	No	No	No
Solihull - Sharmans Cross : adj Lawnswood Avenue	() 0	0	Yes	No	No	No	No	No	No	No
Solihull - Sharmans Cross : opp Sharmans Cross J	5	5 1	4	Yes	Yes	Yes	Yes	Yes	Yes	Yes	Yes
Solihull - Shirley : before The Saracens Head	20) 7	16	Yes	Yes	Yes	Yes	Yes	Yes	Yes	Yes
Solihull - Shirley : The Saracens Head,	21	. 9			Yes	Yes	Yes	Yes	Yes	Yes	Yes
Solihull - Shirley : adj Thornyfield Rd	10) 3	8	Yes	Yes	Yes	Yes	Yes	Yes	Yes	Yes
Solihull - Shirley : opposite Elizabeth Grove	() 0	0	Yes	No	No	No	No	No	No	No
Solihull - Three May Poles : before Allotments	1		1		No	No	Yes	Yes	Yes	No	No
Solihull - Shirley : opp Shirley Church	2	2 1	2		No	Yes	Yes	Yes	Yes	Yes	No
Solihull - Blossomfield : adj Cranmore Rd	12	2 5	10	Yes	Yes	Yes	Yes	Yes	Yes	Yes	Yes
Solihull - Three May Poles : after Cranmore Boul	2	1	4	Yes	Yes	Yes	Yes	Yes	Yes	Yes	Yes
Solihull - Three May Poles : before Cranmore Bou	4	1 2	3	Yes	Yes	Yes	Yes	Yes	Yes	Yes	Yes
Solihull - Shirley : adj Barford Rd	() 0	0	Yes	No	No	No	No	No	No	No
Solihull - Shirley : opp Barford Rd	C) 0	0	Yes	No	No	No	No	No	No	No
Birmingham - Gospel Oak : opp Wellfield Rd	2			Yes	No	Yes	Yes	Yes	Yes	Yes	No
Birmingham - Gospel Oak : adj Wellfield Rd	2	2 2	2	Yes	No	Yes	Yes	Yes	Yes	Yes	No
Solihull - Shirley : opposite St James Church	15				Yes	Yes	Yes	Yes	Yes	Yes	Yes
Solihull - Shirley : opp Redstone Farm Rd	2			Yes	No	Yes	No	Yes	No	No	No
Solihull - Shirley : adj Redstone Farm Rd	2	2 0	2	Yes	No	Yes	No	Yes	No	No	No
Solihull - Shirley : adj Robin Hood Golf Course	2	2 0	2		No	Yes	No	Yes	No	No	No
Solihull - Shirley : opp Robin Hood Golf Course	2	2 0	2	Yes	No	Yes	No	Yes	No	No	No
Solihull - Sharmans Cross : opp Stanway Rd	g	3	8	Yes	Yes	Yes	Yes	Yes	Yes	Yes	Yes
Solihull - Shirley : opp Pailton Road	2	2 0	2	Yes	No	Yes	No	Yes	No	No	No
Solihull - Sharmans Cross : after Lawnswood Aven	() 0	0	Yes	No	No	No	No	No	No	No
Solihull - Sharmans Cross : before Lawnswood Ave	() 0	0	Yes	No	No	No	No	No	No	No
Solihull - Shirley : after Jacey Rd	21	. 9	16	Yes	Yes	Yes	Yes	Yes	Yes	Yes	Yes
Solihull - Shirley : before Jacey Rd	20) 7			Yes	Yes	Yes	Yes	Yes	Yes	Yes
Solihull - Kineton Green : adj Langley School	2				No	Yes	No	Yes	No	No	No
Solihull - Kineton Green : opp Langley School	2	2 0		Yes	No	Yes	No	Yes	No	No	No
Solihull - Kineton Green : opp Gunns Way	2				No	Yes	No	Yes	No	No	No
Solihull - Sharmans Cross : adj Stanway Rd	9	2		Yes	Yes	Yes	Yes	Yes	Yes	Yes	Yes
Solihull : Solihull Station Interchange, Stand A	8			Yes	Yes	Yes	Yes	Yes	Yes	Yes	Yes
Solihull : Solihull Station Interchange, Stand B	3			Yes	No	Yes	Yes	Yes	Yes	Yes	No
-											

Name	Average Mon 7am- 7pm	Average Mon 7pm 11pm	Average Sat 7am- 7pm	Within 400m of SMBC boundary?	Daytime frequency of 15 minutes or better? (average on Monday between 7am- 7pm)	Daytime frequency of 30 minutes or better? (average on Monday between 7am- 7pm)	Evening frequency of 60 minutes or better? (average on Monday between 7pm- 11pm)	Weekend daytime frequency of 60 minutes or better? (average on Saturday between 7am-7pm)	Evening and Weekend frequency of 60 minutes or better?	Daytime frequency of 30 minutes or better and evening/weekend frequency of 60 minutes or better	Daytime frequency of 15 minutes or better and evening/weekend frequency of 60 minutes or better
Solihull : Solihull Station Interchange, Stand C	17	5	12	Yes	Yes	Yes	Yes	Yes	Yes	Yes	Yes
Solihull : opp Solihull School	5		4		Yes	Yes	Yes	Yes	Yes	Yes	Yes
Solihull : adj Alderbrook Rd	18	8	14	Yes	Yes	Yes	Yes	Yes	Yes	Yes	Yes
Solihull : opp Solihull Swimming Baths	18		14		Yes	Yes	Yes	Yes	Yes	Yes	Yes
Solihull - Kineton Green : after Warwick Road	1	. 0	1	Yes	No	No	No	Yes	No	No	No
Solihull - Kineton Green : after Greswolde Rd	1	. 0	1		No	No	No	Yes	No	No	No
Solihull - Ulverley Green : adj Reservoir Rd	8	3	5		Yes	Yes	Yes	Yes	Yes	Yes	Yes
Solihull - Ulverley Green : opp Reservoir Rd	8		5		Yes	Yes	Yes	Yes	Yes	Yes	Yes
Solihull - Ulverley Green : opp Chelmscote Rd	2		2		No	Yes	No	Yes	No	No	No
Solihull - Ulverley Green : adj Chelmscote Rd	2		2		No	Yes	No	Yes	No	No	No
Olton : opp St Margaret's Church	2		2		No	Yes	No	Yes	No	No	No
Olton : adj St Margaret's Church	2		2		No	Yes	No	Yes	No	No	No
Solihull - Sharmans Cross : before Miall Park Rd	1		1		No	No	No	Yes	No	No	No
Solihull - Kineton Green : opp Langley Jun & Inf	2		2		No	Yes	No	Yes	No	No	No
Solihull - Kineton Green : adj Langley Jun & Inf	2		2	Yes	No	Yes	No	Yes	No	No	No
Solihull - Kineton Green: adj Zangioy dun'd im	2				No	Yes	No	Yes	No	No	No
Solihull - Kineton Green : adj Monastery Drive	2		2		No	Yes	No	Yes	No	No	No
Solihull - Sharmans Cross : opp Woodlea Drive	0		0		No	No	No	No	No	No	No
Solihull - Sharmans Cross : adj Woodlea Drive	1	-	1		No	No	No	Yes	No	No	No
Solihull - Sharmans Cross : opp Prospect Lane	0		0		No	No	No	No	No	No	No
Solihull - Shirley : adj Pailton Road	2	-			No	Yes	No	Yes	No	No	No
Solihull - Shirley : adj Fandor Hill Rd	12		9		Yes	Yes	Yes	Yes	Yes	Yes	Yes
Solihull - Shirley : opp Sandy Hill Rd	12		8	Yes	Yes	Yes	Yes	Yes	Yes	Yes	Yes
Solihull - Shirley : after Stratford Rd	9		7	Yes	Yes	Yes	Yes	Yes	Yes	Yes	Yes
Solihull - Shirley : Stratford Rd,	8	-	7		Yes	Yes	Yes	Yes	Yes	Yes	Yes
Solihull - Blossomfield : adj Hollyfield Avenue	6				Yes	Yes	Yes	Yes	Yes	Yes	Yes
Solihull - Blossomfield : adj Dingle Lane	18		15		Yes	Yes	Yes	Yes	Yes	Yes	Yes
Solihull - Blossomfield : opp Dingle Lane	18	-	14		Yes	Yes	Yes	Yes	Yes	Yes	Yes
Solihull - Blossomfield : adj Alderbrook School	0				No	No	No	No	No	No	No
Solihull - Blossomfield : opp Alderpark Rd	18				Yes	Yes	Yes	Yes	Yes	Yes	Yes
Solihull - Blossomfield : adj Solihull College	18		15		Yes	Yes	Yes	Yes	Yes	Yes	Yes
Olton : near Ulverley Green Rd	8		5		Yes	Yes	Yes	Yes	Yes	Yes	Yes
Olton : before Ulverley Green Rd	10		7		Yes	Yes	Yes	Yes	Yes	Yes	Yes
Solihull - Sharmans Cross : opp Yoxall Rd	6				Yes	Yes	Yes	Yes	Yes	Yes	Yes
Solihull - Ulverley Green : adj Grange Rd	8		5		Yes	Yes	Yes	Yes	Yes	Yes	Yes
Solihull - Ulverley Green : opp Grange Rd	8	_	5		Yes	Yes	Yes	Yes	Yes	Yes	Yes
Solihull - Kineton Green : adj Broad Oaks Rd	9		6	Yes	Yes	Yes	Yes	Yes	Yes	Yes	Yes
Solihull - Kineton Green: adj Broad Oaks Rd	8	•	5	Yes	Yes	Yes	Yes	Yes	Yes	Yes	Yes
Solihull : adj Seven Star Rd	8		5	Yes	Yes	Yes	Yes	Yes	Yes	Yes	Yes
Solihull : opp Seven Star Rd	8		5		Yes	Yes	Yes	Yes	Yes	Yes	Yes
Solihull : opp Ashleigh Rd	8		5		Yes	Yes	Yes	Yes	Yes	Yes	Yes
Solihull : adj Ashleigh Rd	8		5		Yes	Yes	Yes	Yes	Yes	Yes	Yes
Solihull - Sharmans Cross : before Streetsbrook	2				No	Yes	No	Yes	No	No	No
Solihull - Kineton Green : opp Cheltondale Rd	1			Yes	No	No	No	Yes	No	No	No
The state of the state o	-	. •	•	. 65							

Name	Average Mon 7am- 7pm	Average Mon 7pm 11pm	Average Sat 7am- 7pm	Within 400m of SMBC boundary?	Daytime frequency of 15 minutes or better? (average on Monday between 7am- 7pm)	Daytime frequency of 30 minutes or better? (average on Monday between 7am- 7pm)	Evening frequency of 60 minutes or better? (average on Monday between 7pm- 11pm)	Weekend daytime frequency of 60 minutes or better? (average on Saturday between 7am-7pm)	Evening and Weekend frequency of 60 minutes or better?	Daytime frequency of 30 minutes or better and evening/weekend frequency of 60 minutes or better	Daytime frequency of 15 minutes or better and evening/weekend frequency of 60 minutes or better
Olton : adj Brookvale Rd	8	3	5	Yes	Yes	Yes	Yes	Yes	Yes	Yes	Yes
Olton : opp Brookvale Rd	8	3	5		Yes	Yes	Yes	Yes	Yes	Yes	Yes
Solihull : adj Solihull Swimming Baths	18	3 6	15		Yes	Yes	Yes	Yes	Yes	Yes	Yes
Olton : adjacent Olton Station	2		2		No	Yes	No	Yes	No	No	No
Olton : adjacent Ulverley Green Rd	8		5		Yes	Yes	Yes	Yes	Yes	Yes	Yes
Solihull : adj Solihull School	6		5		Yes	Yes	Yes	Yes	Yes	Yes	Yes
Solihull - Shirley : adjacent St James Church	17		14		Yes	Yes	Yes	Yes	Yes	Yes	Yes
Solihull - Shirley : adj Union Rd	16		12		Yes	Yes	Yes	Yes	Yes	Yes	Yes
Solihull - Shirley : agj onion Nd	10		8		Yes	Yes	Yes	Yes	Yes	Yes	Yes
Solihull - Lode Heath : after Lode Lane	10		1		No	No	No	Yes	No	No	No
Solihuli - Lode Heath : ariginate Lode Larie Solihuli - Lode Heath : adj Greswolde School	1		1	Yes	No	No	No	Yes	No	No	No
Solihull - Lode Heath : adj Greswolde School Solihull - Lode Heath : adj Cold Lands Wood	1		1		No	No	No	Yes	No	No	No
Solihuli : Station Rd, Stop SB	9		9			Yes	Yes	Yes	Yes	Yes	Yes
Solihuli : Station Rd, Stop SC	7		6		Yes	Yes	Yes	Yes	Yes	Yes	Yes
•	•	-			Yes						
Solihull : Station Rd, Stop SL	31		25 1		Yes	Yes	Yes	Yes	Yes	Yes	Yes
Solihull - Elmdon : before Irving Rd	1 1			Yes	No	No No	No	Yes	No	No	No
Solihull - Elmdon : after Irving Rd			1		No		No	Yes	No No	No	No
Solihull - Elmdon : before Goodway Road	1		1		No	No	No	Yes	No No	No	No
Solihull - Elmdon : after Goodway Road Solihull - Elmdon : after Glencroft Rd	1		1		No No	No No	No No	Yes Yes	No	No No	No No
	2		2		No No	Yes	No No	Yes	No No	No No	No No
Solihull - Lyndon : adj Fernhill Rd	1		1		No	No	No	Yes	No	No	No
Solihull - Hobs Moat : opp Cophams Close Solihull - Hobs Moat : opp Norgrave Rd	1		1		No No	No No	No	Yes	No No	No No	No
•	1		1								
Solihull - Elmdon Heath : adj Recreation Ground	4		4	Yes	No	No	No	Yes	No	No	No
Solihull - Lode Heath : opp Damson Lane	3		3	Yes	Yes	Yes	Yes	Yes	Yes	Yes Yes	Yes
Solihull - Lode Heath : adj Damson Lane	3		3	Yes	No	Yes	Yes	Yes	Yes		No
Solihull - Elmdon Heath : opp Lugtrout Lane	2		4	Yes Yes	No	Yes Yes	Yes Yes	Yes Yes	Yes	Yes Yes	No Yes
Solihull - Elmdon Heath : adj Lugtrout Lane Solihull - Elmdon Heath : opp Walsgrave Close	3		3	Yes	Yes No	Yes	Yes	Yes	Yes Yes	Yes	No
Solihull : adj House Of Fraser	5		4	Yes	Yes	Yes	Yes	Yes	Yes	Yes	Yes
Solihull : opp House Of Fraser	7		6		Yes	Yes	Yes	Yes	Yes	Yes	Yes
Solihull : Solihull Town Centre, Stop SD	11	-	8		Yes	Yes	Yes	Yes	Yes	Yes	Yes
Solihull : Solihull Town Centre, Stop SE	6		5		Yes	Yes	No	Yes	No	No	No
Solihull - Lode Heath : opp Hermitage Rd	21		17		Yes	Yes	Yes	Yes	Yes	Yes	Yes
Solihull - Lode Heath : after Moat Lane	2.1		4		Yes	Yes	Yes	Yes	Yes	Yes	Yes
Solihull - Lode Heath : adj Redlands Rd	4		4	Yes	Yes	Yes	Yes	Yes	Yes	Yes	Yes
Solihull - Hobs Moat : after Dovehouse Lane	17		13		Yes	Yes	Yes	Yes	Yes	Yes	Yes
Solihuli - Floos Moat : after Doverlouse Larie Solihuli - Elmdon Heath : adj Mitford Drive	3		3	Yes	No	Yes	Yes	Yes	Yes	Yes	No
Solihull - Elmdon Heath : opp Mitford Drive	3		3		No	Yes	Yes	Yes	Yes	Yes	No
Solihuli - Lyndon : before Lincoln Rd North	3		2		No	Yes	No	Yes	No	No	No
Solihuli - Lyndon : after Lincoln Rd North	2		2		No	Yes	No	Yes	No	No	No
Solinuli - Lyndon : arter Eincoln Rd North Solihull - Elmdon Park : opp Old Damson Lane	3		2		No	Yes	Yes	Yes	Yes	Yes	No
Solihull - Ulverley Green : adj Dene Court Rd	2		2		No	Yes	No	Yes	No	No	No
	3		3								
Solihull - Elmdon Heath : before Rowood Drive	3	, 2	3	Yes	No	Yes	Yes	Yes	Yes	Yes	No

Name	Average Mon 7am- 7pm	Average Mon 7pm 11pm	Average Sat 7am- 7pm	Within 400m of SMBC boundary?	Daytime frequency of 15 minutes or better? (average on Monday between 7am- 7pm)	Daytime frequency of 30 minutes or better? (average on Monday between 7am- 7pm)	Evening frequency of 60 minutes or better? (average on Monday between 7pm- 11pm)	Weekend daytime frequency of 60 minutes or better? (average on Saturday between 7am-7pm)	Evening and Weekend frequency of 60 minutes or better?	Daytime frequency of 30 minutes or better and evening/weekend frequency of 60 minutes or better	Daytime frequency of 15 minutes or better and evening/weekend frequency of 60 minutes or better
Solihull - Elmdon Heath : opp Kitwood Drive	3	3 2	3	Yes	No	Yes	Yes	Yes	Yes	Yes	No
Solihull - Elmdon Heath : adj Kitwood Drive			3	Yes	No	Yes	Yes	Yes	Yes	Yes	No
Solihull - Elmdon Heath : opp Stockwell Rise	3		3	Yes	No	Yes	Yes	Yes	Yes	Yes	No
Solihull - Hobs Moat : adj Norgrave Rd			1	Yes	No	No	No	Yes	No	No	No
Solihull - Hobs Moat : after Tanhouse Farm Rd			1		No	No	No	Yes	No	No	No
Solihull - Hobs Moat : before Tanhouse Farm Rd			1	Yes	No	No	No	Yes	No	No	No
Solihull - Hobs Moat : opp Hob's Meadow		-	6		Yes	Yes	Yes	Yes	Yes	Yes	Yes
Solihull - Hobs Moat : adj Hob's Meadow			6		Yes	Yes	Yes	Yes	Yes	Yes	Yes
Solihull - Hobs Moat : opp Ulleries Rd			6		Yes	Yes	Yes	Yes	Yes	Yes	Yes
Solihull - Hobs Moat : opp Oakham Way			0		No	No	No	No	No	No	No
Solihull - Hobs Moat : before Olton Park			0		No	No	No	No	No	No	No
Solihull : Solihull Hospital, Stop SH	20		16		Yes	Yes	Yes	Yes	Yes	Yes	Yes
Solihull : Solihull Hospital, Stop SJ	2:		17		Yes	Yes	Yes	Yes	Yes	Yes	Yes
Solihuli - Hobs Moat : opp Valley Rd	۷.		5		Yes	Yes	Yes	Yes	Yes	Yes	Yes
Solihull - Hobs Moat : adj Valley Rd			6		Yes	Yes	Yes	Yes	Yes	Yes	Yes
Solihull - Hobs Moat : after Valley Rd		_	6		Yes	Yes	Yes	Yes	Yes	Yes	Yes
Solihull - Hobs Moat : adj Old Lode Lane	17	_	13		Yes	Yes	Yes	Yes	Yes	Yes	Yes
Solihull - Elmdon Heath : adj Stockwell Rise	3		3		No						No
Solihull - Lyndon : after Eastbury Drive	•		0	Yes Yes		Yes No	Yes No	Yes	Yes No	Yes No	No
Solihull - Lyndon : before Eastbury Drive			0		No No	No	No	No No	No	No	No
Solihull - Lyndon : adj Rock Rd			2		No	Yes	No	Yes	No	No	No
Solihuli - Lyndon : opp Rock Rd	•	-	2		No	Yes	No	Yes	No	No	No
Solihull - Elmdon Park : before Gaydon Rd	•		1		No	No	No	Yes	No	No	No
Solihull - Elmdon Park : after Gaydon Rd	:		1			No		Yes		No	No
Solihull - Hobs Moat : after Old Lode Lane	-		1	Yes	No	No	No		No No	No	
Solihull - Hobs Moat : after Old Lode Lane Solihull - Hobs Moat : before Old Lode Lane	-	-	1		No		No	Yes		No	No
	-		1	Yes	No	No	No	Yes	No No		No
Solihull - Elmdon : after Valley Road	1		0	Yes Yes	No	No No	No No	Yes	No No	No No	No No
Solihull - Lyndon : opp Daylesford Infant School Solihull - Lyndon : after Marcot Road		-	0		No	No	No	No No	No	No	No
Solihull - Lyndon : before Marcot Road	(0		No No	No	No		No	No	No
Solihull - Lyndon : adj Wells Green Rd			0		No No	No	No	No No	No	No	No
Solihuli - Lyndon : after Wells Green Rd		-	0		No	No	No	No	No	No	No
Solihull - Lyndon : adj Thurlston Avenue			0		No	No	No	No No	No	No	No
Solihuli - Lyndon : adj Thuriston Avenue Solihuli - Lyndon : adj The Lyndon			2		No	Yes	No	Yes	No	No	No
Solihuli - Lyndon : opp The Lyndon	•		2		No	Yes	No	Yes	No	No	No
			0		No	No	No	No	No	No	No
Solihull - Hobs Moat : opp Hobs Meadow			2								
Solihull - Lyndon : before Richmond Rd Solihull - Lyndon : adj Daylesford Infant School			0		No No	Yes No	No No	Yes No	No No	No No	No No
Solihuli - Lyndon : adj Daylesford Infant School Solihuli - Hobs Moat : before Dursley Close			0								
•	1	-	0		No	No No	No No	No No	No No	No	No No
Solihull - Hobs Moat : adj The Highwood			0		No		No No	No No		No	No No
Solihull - Hobs Moat : opp The Highwood	(0		No No	No No	No No	No No	No No	No No	No No
Solihull - Hobs Moat : opp Colesbourne Road			-		No		No No	No	No No	No	No
Solihull - Elmdon Park : adj Streamside Way			2		No	Yes	No	Yes	No No	No	No
Solihull - Elmdon : Croftdown Rd,	•	2 0	2	Yes	No	Yes	No	Yes	No	No	No

Name	Average Mon 7am- 7pm	Average Mon 7pm 11pm	Average Sat 7am- 7pm	Within 400m of SMBC boundary?	Daytime frequency of 15 minutes or better? (average on Monday between 7am- 7pm)	Daytime frequency of 30 minutes or better? (average on Monday between 7am- 7pm)	Evening frequency of 60 minutes or better? (average on Monday between 7pm- 11pm)	Weekend daytime frequency of 60 minutes or better? (average on Saturday between 7am-7pm)	Evening and Weekend frequency of 60 minutes or better?	Daytime frequency of 30 minutes or better and evening/weekend frequency of 60 minutes or better	Daytime frequency of 19 minutes or better and evening/weekend frequency of 60 minutes or better
Solihull - Hobs Moat : Arlescote Rd,	1	L 0	1	Yes	No	No	No	Yes	No	No	No
Solihull - Hobs Moat : Dovehouse Lane,	17	7 7	13	Yes	Yes	Yes	Yes	Yes	Yes	Yes	Yes
Solihull - Elmdon Heath : after Rowood Drive	3	3 3	3	Yes	No	Yes	Yes	Yes	Yes	Yes	No
Solihull - Lyndon : adj Coverdale Rd	(0	0		No	No	No	No	No	No	No
Solihull - Lyndon : opp Coverdale Rd	(0	0	Yes	No	No	No	No	No	No	No
Solihull : Station Rd, Stop SK	18	3 10	15	Yes	Yes	Yes	Yes	Yes	Yes	Yes	Yes
Solihull : Station Rd, Stop SM	21	L 6	16	Yes	Yes	Yes	Yes	Yes	Yes	Yes	Yes
Solihull : Station Rd, Stop SA	14	1 5	11	Yes	Yes	Yes	Yes	Yes	Yes	Yes	Yes
Solihull : adj St Alphege Church	1	1	1	Yes	No	No	Yes	Yes	Yes	No	No
Solihull - Elmdon Heath : opp Rowood Drive	4	1 2	4	Yes	Yes	Yes	Yes	Yes	Yes	Yes	Yes
Solihull - Elmdon Heath : adj Rowood Drive	3	3 2	2	Yes	No	Yes	Yes	Yes	Yes	Yes	No
Solihull - Ulverley Green : opp Dene Court Rd	2	2 0	2	Yes	No	Yes	No	Yes	No	No	No
Solihull - Elmdon Heath : opp Eastfield Drive	3	3 2	3	Yes	No	Yes	Yes	Yes	Yes	Yes	No
Solihull - Elmdon Heath : adj Eastfield Drive	3	3 2	2	Yes	No	Yes	Yes	Yes	Yes	Yes	No
Solihull : opp St Alphege Church	1	1	1	Yes	No	No	Yes	Yes	Yes	No	No
Solihull : Lode Lane, Stop SG	8	3	5	Yes	Yes	Yes	Yes	Yes	Yes	Yes	Yes
Solihull : Lode Lane, Stop SF	8	3	5	Yes	Yes	Yes	Yes	Yes	Yes	Yes	Yes
Solihull : Car Park,	1	L 0	1	Yes	No	No	No	Yes	No	No	No
Solihull - Hobs Moat : after Tanhouse Farm Rd	1	L 0	1	Yes	No	No	No	Yes	No	No	No
Solihull - Hobs Moat : before Tanhouse Farm Rd	1	L 0	1	Yes	No	No	No	Yes	No	No	No
Solihull - Elmdon : before Victor Rd	1	L 0	1	Yes	No	No	No	Yes	No	No	No
Solihull - Elmdon : after Victor Rd	1	L 0	1	Yes	No	No	No	Yes	No	No	No
Solihull - Hobs Moat : adj Colesbourne Road	(0	0	Yes	No	No	No	No	No	No	No
Solihull - Hobs Moat : opp Ulleries Ave	(0 0	0	Yes	No	No	No	No	No	No	No
Solihull - Lode Heath : adj Henley Crescent	17	7 6	13	Yes	Yes	Yes	Yes	Yes	Yes	Yes	Yes
Solihull - Lode Heath : opp Henley Crescent	17	7 7	13	Yes	Yes	Yes	Yes	Yes	Yes	Yes	Yes
Solihull - Lode Heath : adj Alston Rd	3	3 2	3	Yes	No	Yes	Yes	Yes	Yes	Yes	No
Solihull - Lode Heath : opp Alston Rd	2	1 3	4	Yes	Yes	Yes	Yes	Yes	Yes	Yes	Yes
Solihull - Lode Heath : adj Heath Rd	3	3 2	3	Yes	No	Yes	Yes	Yes	Yes	Yes	No
Solihull - Lode Heath : opp Heath Rd	4	1 3	4	Yes	Yes	Yes	Yes	Yes	Yes	Yes	Yes
Solihull - Lyndon : at Thurlston Avenue	(0	0	Yes	No	No	No	No	No	No	No
Solihull - Lode Heath : adj Rowood Drive	17	7 7	14	Yes	Yes	Yes	Yes	Yes	Yes	Yes	Yes
Solihull - Hobs Moat : opp Old Lode Lane	17	7 5	13	Yes	Yes	Yes	Yes	Yes	Yes	Yes	Yes
Solihull - Hobs Moat : after Highwood Ave	2	2 0	2	Yes	No	Yes	No	Yes	No	No	No
Solihull - Hobs Moat : before Highwood Ave	2	2 0	2	Yes	No	Yes	No	Yes	No	No	No
Solihull - Hobs Moat : opp Frankton Close	7	7 3	6	Yes	Yes	Yes	Yes	Yes	Yes	Yes	Yes
Solihull - Hobs Moat : adj Frankton Close	7	7 4	6		Yes	Yes	Yes	Yes	Yes	Yes	Yes
Solihull - Hobs Moat : adj Dovecote Close	(0		No	No	No	No	No	No	No
Solihull - Hobs Moat : opp Dovecote Close	(,	0		No	No	No	No	No	No	No
Solihull - Hobs Moat : adj Ulleries Rd	8		6		Yes	Yes	Yes	Yes	Yes	Yes	Yes
Solihull - Hobs Moat : adj Melton Avenue	8		6		Yes	Yes	Yes	Yes	Yes	Yes	Yes
Solihull - Hobs Moat : opp Melton Avenue	8		6		Yes	Yes	Yes	Yes	Yes	Yes	Yes
Solihull - Hobs Moat : before Old Lode Lane	8		6		Yes	Yes	Yes	Yes	Yes	Yes	Yes
Solihull - Hobs Moat : after Old Lode Lane	8	3	6	Yes	Yes	Yes	Yes	Yes	Yes	Yes	Yes

Solinul - Hobs Moat : ader Solinul Hobs Moat : after Choice Park Solinul - Hobs Moat : after Solinul - Lyndon : Qlapaelfields School 1 0 0 Ves No No No No No No No N
Solihul - Lyndon : June - Ly
Solihul - Lyndon : Ulleries Rd. 1
Solihul - Lyndon : opp Chapelfields School 0 0 0 Ves No No No No No No No N
Solihull - Lyndon : adj Chapelfields School 1
Solihull - Lyndon : on Thurlston Avenue
Solihull - Lyndon: before Wagon Lane
Solihull - Elmdon Park : adj Old Damson Lane 3
Solihull - Elmdon Park : affer Huxbey Drive 1
Solihull - Elmdon Heath : before Lugtrout Lane
Solihull : Opp Keresley Close 20 8 16 Yes
Solihull Poplar Rd, Stop ST
Solihull - Lode Heath : adj Grove Rd
Solihull - Lode Heath : opp Grove Rd 21 8 17 Yes Yes <th< td=""></th<>
Solihull - Lode Heath : opp Lode Heath School 17 7 14 Yes
Solihull - Lode Heath : adj Lode Heath School 17 6 13 Yes
Solihull - Lode Heath : opp Rowood Drive 17 6 13 Yes
Solihull - Hobs Moat : before Old Lode Lane 1 0 1 Yes No No No Yes <
Solihull - Hobs Moat : adj Windsor Drive 6 3 5 Yes <
Solihull - Hobs Moat : opp Windsor Drive 6 4 5 Yes <
Solihull - Hobs Moat : adj Hatchford Brook 6 3 5 Yes
Solihull - Hobs Moat : opp Hatchford Brook 6 3 5 Yes No No<
Solihull - Elmdon Heath : adj Merstal Drive 1 0 1 Yes No No No Yes No No<
Solihull - Elmdon Park : opp Land Rover Works 4 2 4 Yes
Solihull - Elmdon Park : adj Land Rover Works 3 2 2 Yes No Yes Yes Yes Yes Yes No No No No
Solihull - Lyndon : opp Fernhill Rd 4 0 3 Yes Yes Yes No Yes No No No No
Solihull - Elmdon Park : before Whar Hall Rd 4 2 4 Yes
Solihull - Elmdon Heath : adj Parkway Hospital 1 0 1 Yes No No No Yes No No No No
Solihull - Elmdon : before Goodway Rd 1 0 1 Yes No No No Yes No No No No
Solihull - Elmdon : after Goodway Rd 1 0 1 Yes No No No Yes No No No No
Solihull - Elmdon Heath : adj Barnfield Drive 1 0 1 Yes No No No Yes No No No No
Solihull - Elmdon Heath : adj Walsgrave Close 3 2 3 Yes No Yes Yes Yes Yes No
Solihull - Lyndon : opposite number 35 0 0 0 Yes No No No No No No No No
Solihull - Lyndon : outside number 35 0 0 0 Yes No No No No No No No No
Solihull - Nobs Moat : adj Elmdon Park Rd 1 0 1 Yes No No No Yes No No No No
Solihull - Hobs Moat : opp Elmdon Park Rd 1 0 1 Yes No No No Yes No No No No
Solihull - Hobs Moat : after Gaydon Road 1 0 1 Yes No No No Yes No No No No
Solihull - Hobs Moat : before Gaydon Road 1 0 1 Yes No No No Yes No No No No
Solihull - Hobs Moat : opp Ventnor Road 2 0 2 Yes No Yes No Yes No No No No
Solihull - Hobs Moat : adj Ventnor Road 2 0 2 Yes No Yes No Yes No No No No
Solihull - Elmdon Park : opp Streamside Way 2 0 2 Yes No Yes No Yes No No No No
Solihull - Hobs Moat : after Dursley Close 0 0 0 Yes No No No No No No No No
Olton : adj Barrington Rd 4 0 3 Yes Yes Yes No Yes No No No

Name	Average Mon 7am- 7pm	Average Mon 7pm 11pm	Average Sat 7am- 7pm	Within 400m of SMBC boundary?	Daytime frequency of 15 minutes or better? (average on Monday between 7am- 7pm)	Daytime frequency of 30 minutes or better? (average on Monday between 7am- 7pm)	Evening frequency of 60 minutes or better? (average on Monday between 7pm- 11pm)	Weekend daytime frequency of 60 minutes or better? (average on Saturday between 7am-7pm)	Evening and Weekend frequency of 60 minutes or better?	Daytime frequency of 30 minutes or better and evening/weekend frequency of 60 minutes or better	Daytime frequency of 19 minutes or better and evening/weekend frequency of 60 minutes or better
Olton : opp Barrington Rd	4	4 0	3	Yes	Yes	Yes	No	Yes	No	No	No
Solihull - Lode Heath : Grove Ave,	:	1 0	1	Yes	No	No	No	Yes	No	No	No
Solihull - National Exhibition Centre : before M	:	7 3	3	Yes	Yes	Yes	Yes	Yes	Yes	Yes	Yes
Solihull - National Exhibition Centre : after Mo	(5 2	3	Yes	Yes	Yes	Yes	Yes	Yes	Yes	Yes
Solihull - National Exhibition Centre : opp Elmd	-	7 3	3	Yes	Yes	Yes	Yes	Yes	Yes	Yes	Yes
Solihull - National Exhibition Centre : adj Elmd	(5 2	3	Yes	Yes	Yes	Yes	Yes	Yes	Yes	Yes
Solihull - National Exhibition Centre : adj Bick	3	3 3	3	Yes	No	Yes	Yes	Yes	Yes	Yes	No
Solihull - Birmingham Business Park : after Cole	3	3 2	3	Yes	No	Yes	Yes	Yes	Yes	Yes	No
Solihull - Birmingham Business Park : before Col	3	3 2	3	Yes	No	Yes	Yes	Yes	Yes	Yes	No
Solihull - Birmingham Business Park : adj Fujits	4	4 0	1	Yes	Yes	Yes	No	Yes	No	No	No
Solihull - Birmingham Business Park : after Ches	22	2 12	15	Yes	Yes	Yes	Yes	Yes	Yes	Yes	Yes
Solihull - Birmingham Business Park : before Che	12	2 7	8	Yes	Yes	Yes	Yes	Yes	Yes	Yes	Yes
Solihull - Birmingham Business Park : opp Helmsw	į	5 3	4	Yes	Yes	Yes	Yes	Yes	Yes	Yes	Yes
Solihull - Chelmsley Wood : opp Dunster Rd	į	5 3	3	Yes	Yes	Yes	Yes	Yes	Yes	Yes	Yes
Solihull - Bacon's End : adj Woodlands Green	į	5 3	4	Yes	Yes	Yes	Yes	Yes	Yes	Yes	Yes
Solihull - Bacon's End : before Chester Rd	10	3	6	Yes	Yes	Yes	Yes	Yes	Yes	Yes	Yes
Solihull - Bacon's End : after Chester Rd	10) 2	7	Yes	Yes	Yes	Yes	Yes	Yes	Yes	Yes
Solihull - Bacon's End : opp Fordbridge Infant S	10	3	8	Yes	Yes	Yes	Yes	Yes	Yes	Yes	Yes
Solihull - Bacon's End : adj Fordbridge Infant S	10) 4	8	Yes	Yes	Yes	Yes	Yes	Yes	Yes	Yes
Solihull - Fordbridge : opp Wingfield Close	(0 0	0	Yes	No	No	No	No	No	No	No
Solihull - Fordbridge : adj Wingfield Close	(0 0	0	Yes	No	No	No	No	No	No	No
Solihull - Barston : before Bradnocks Marsh	(0 0	0	Yes	No	No	No	No	No	No	No
Solihull - Birmingham Business Park : Chiswick W	8	3 4	6	Yes	Yes	Yes	Yes	Yes	Yes	Yes	Yes
Solihull - Birmingham Business Park : adj Chiswi	8	3 4	6	Yes	Yes	Yes	Yes	Yes	Yes	Yes	Yes
Solihull - Chelmsley Wood : adj Ashwood Drive	8	3 4	6	Yes	Yes	Yes	Yes	Yes	Yes	Yes	Yes
Solihull - Bacon's End : after Bacons End Island		5 3	5	Yes	Yes	Yes	Yes	Yes	Yes	Yes	Yes
Solihull - Bacon's End : before Bacons End Islan	į	5 3	4	Yes	Yes	Yes	Yes	Yes	Yes	Yes	Yes
Solihull - Bacon's End : opp Woodlands Green		5 3	5	Yes	Yes	Yes	Yes	Yes	Yes	Yes	Yes
Solihull - Marston Green : adj Marston Green Tav	8	3	6	Yes	Yes	Yes	Yes	Yes	Yes	Yes	Yes
Solihull - Marston Green : opp Coleshill Rd	() 1	0	Yes	No	No	Yes	No	No	No	No
Solihull - Marston Green : adj Coleshill Rd	() 1	0	Yes	No	No	Yes	No	No	No	No
Solihull - Marston Green : adj Cambridge Drive	8	3 2	6	Yes	Yes	Yes	Yes	Yes	Yes	Yes	Yes
Solihull - Marston Green : opp Cambridge Drive	8	3 2	6	Yes	Yes	Yes	Yes	Yes	Yes	Yes	Yes
Solihull - Marston Green : on Digby Drive	:	1 0	1	Yes	No	No	No	Yes	No	No	No
Solihull - Marston Green : at Digby Drive	1	-	1		No	No	No	Yes	No	No	No
Solihull - Bacon's End : opp Clopton Crescent	1:		8	Yes	Yes	Yes	Yes	Yes	Yes	Yes	Yes
Solihull - Bacon's End : adj Lambeth Close	-		5		Yes	Yes	Yes	Yes	Yes	Yes	Yes
Solihull - Bacon's End : opp Lambeth Close	7	_	6	Yes	Yes	Yes	Yes	Yes	Yes	Yes	Yes
Solihull - Bacon's End : opp Waterloo Avenue	7	_			Yes	Yes	Yes	Yes	Yes	Yes	Yes
Solihull - Fordbridge : opp Shelly Close	10		7		Yes	Yes	Yes	Yes	Yes	Yes	Yes
Solihull - Marston Green : adj Brooklands Way	(-	0		No	No	Yes	No	No	No	No
Solihull - Chelmsley Wood : opp Waterson Croft	8		6		Yes	Yes	Yes	Yes	Yes	Yes	Yes
Solihull - Chelmsley Wood : adj Waterson Croft	8		6		Yes	Yes	Yes	Yes	Yes	Yes	Yes
Solihull - Barston : opposite Bradnocks Marsh	(0 0	0	Yes	No	No	No	No	No	No	No

Name	Average Mon 7am- 7pm	Average Mon 7pm- 11pm	Average Sat 7am- 7pm	Within 400m of SMBC boundary?	Daytime frequency of 15 minutes or better? (average on Monday between 7am- 7pm)	Daytime frequency of 30 minutes or better? (average on Monday between 7am- 7pm)	Evening frequency of 60 minutes or better? (average on Monday between 7pm- 11pm)	Weekend daytime frequency of 60 minutes or better? (average on Saturday between 7am-7pm)	Evening and Weekend frequency of 60 minutes or better?	Daytime frequency of 30 minutes or better and evening/weekend frequency of 60 minutes or better	Daytime frequency of 15 minutes or better and evening/weekend frequency of 60 minutes or better
Solihull - Chelmsley Wood : Winchester Drive, St	18	10	13	Yes	Yes	Yes	Yes	Yes	Yes	Yes	Yes
Solihull - Chelmsley Wood : adj Dunster Rd	5	3	4	Yes	Yes	Yes	Yes	Yes	Yes	Yes	Yes
Solihull - Chelmsley Wood : adj Keepers Lodge	5	3	4	Yes	Yes	Yes	Yes	Yes	Yes	Yes	Yes
Solihull - Fordbridge : after Cooks Lane	6	3	5	Yes	Yes	Yes	Yes	Yes	Yes	Yes	Yes
Solihull - Bacon's End : opp Tower Croft	3	1	3	Yes	No	Yes	Yes	Yes	Yes	Yes	No
Solihull - Marston Green : adj Gloucester Way	8	2	6	Yes	Yes	Yes	Yes	Yes	Yes	Yes	Yes
Solihull - Marston Green : opp Gloucester Way	8	2	6	Yes	Yes	Yes	Yes	Yes	Yes	Yes	Yes
Solihull - Chelmsley Wood : opp Winchester Drive	8	2	6	Yes	Yes	Yes	Yes	Yes	Yes	Yes	Yes
Solihull - Chelmsley Wood : adj Winchester Drive	8	3	6	Yes	Yes	Yes	Yes	Yes	Yes	Yes	Yes
Solihull - Chelmsley Wood : opp Willow Way	8	3	6	Yes	Yes	Yes	Yes	Yes	Yes	Yes	Yes
Solihull - Chelmsley Wood : adj Willow Way	8	2	6	Yes	Yes	Yes	Yes	Yes	Yes	Yes	Yes
Solihull - Birmingham Business Park : adj Unipar	4	. 0	1	Yes	Yes	Yes	No	Yes	No	No	No
Solihull - Birmingham Business Park : adj Waters	7	1	1	Yes	Yes	Yes	Yes	Yes	Yes	Yes	Yes
Solihull - Birmingham Business Park : adj Lakesi	4	0	1	Yes	Yes	Yes	No	Yes	No	No	No
Solihull - Fordbridge : adj Conway Rd	6	3	5	Yes	Yes	Yes	Yes	Yes	Yes	Yes	Yes
Solihull - Fordbridge : opp Conway Rd	6		5	Yes	Yes	Yes	Yes	Yes	Yes	Yes	Yes
Solihull - Fordbridge : opp Blackcat Close	6	3	5	Yes	Yes	Yes	Yes	Yes	Yes	Yes	Yes
Solihull - Chelmsley Wood : Moorend Avenue, Stop	0		0		No	No	No	No	No	No	No
Solihull - Chelmsley Wood : opp Keepers Lodge	5	3	3	Yes	Yes	Yes	Yes	Yes	Yes	Yes	Yes
Solihull - Chelmsley Wood : Richmond Way,	8	4	6	Yes	Yes	Yes	Yes	Yes	Yes	Yes	Yes
Solihull - Chelmsley Wood : adj Richmond Way	8	4	6	Yes	Yes	Yes	Yes	Yes	Yes	Yes	Yes
Solihull - Chelmsley Wood : adj Moorend Avenue	13	7	9		Yes	Yes	Yes	Yes	Yes	Yes	Yes
Solihull - Chelmsley Wood : opp Moorend Avenue	12		10		Yes	Yes	Yes	Yes	Yes	Yes	Yes
Solihull - Fordbridge : Kingshurst Way,	3		2		No	Yes	No	Yes	No	No	No
Solihull - Fordbridge : adj Chelmsley Rd	6		5		Yes	Yes	Yes	Yes	Yes	Yes	Yes
Solihull - Fordbridge : adj Chapelhouse Rd	18		13		Yes	Yes	Yes	Yes	Yes	Yes	Yes
Solihull - Chelmsley Wood : Chelmsley Interchang	7		6		Yes	Yes	Yes	Yes	Yes	Yes	Yes
Solihull - Chelmsley Wood : Chelmsley Interchang	15		10		Yes	Yes	Yes	Yes	Yes	Yes	Yes
Solihull - Fordbridge : adj Coleford Drive	10		7		Yes	Yes	Yes	Yes	Yes	Yes	Yes
Solihull - Fordbridge : opp Coleford Drive	10				Yes	Yes	Yes	Yes	Yes	Yes	Yes
Solihull - Chelmsley Wood : Winchester Drive, St	18		13		Yes	Yes	Yes	Yes	Yes	Yes	Yes
Solihull - Chelmsley Wood : Chelmsley Wood Libra	0		0		No	No	No	No	No	No	No
Solihull - Chelmsley Wood : opp Richmond Way	0	0	0	Yes	No	No	No	No	No	No	No
Solihull - Chelmsley Wood : adj Richmond Way	0	0	0	Yes	No	No	No	No	No	No	No
Solihull - Chelmsley Wood : opp Helmswood Drive	10	5	7		Yes	Yes	Yes	Yes	Yes	Yes	Yes
Solihull - Chelmsley Wood : adj Helmswood Drive	10	6	7		Yes	Yes	Yes	Yes	Yes	Yes	Yes
Solihull - Chelmsley Wood : adj Rowan Way	10		7		Yes	Yes	Yes	Yes	Yes	Yes	Yes
Solihull - Chelmsley Wood : opp Picadilly Close	10		7	Yes	Yes	Yes	Yes	Yes	Yes	Yes	Yes
Solihull - Chelmsley Wood : adj Picadilly Close	10		7	Yes	Yes	Yes	Yes	Yes	Yes	Yes	Yes
Solihull - Marston Green : adj The Greenway	1				No	No	No	Yes	No	No	No
Solihull - Birmingham Business Park : after Cole	3		3		No	Yes	Yes	Yes	Yes	Yes	No
Solihull - Chelmsley Wood : adj Berwick Lane	0	_	0	Yes	No	No	Yes	No	No	No	No
Solihull - Chelmsley Wood : opp Berwick Lane	0	_	0	Yes	No	No	Yes	No	No	No	No
Solihull - Chelmsley Wood : Ashwood Drive,	8	_	6	Yes	Yes	Yes	Yes	Yes	Yes	Yes	Yes
	·		U				. 23			. 23	

Name	Average Mon 7am- 7pm	Average Mon 7pm 11pm	Average Sat 7am- 7pm	Within 400m of SMBC boundary?	Daytime frequency of 15 minutes or better? (average on Monday between 7am- 7pm)	Daytime frequency of 30 minutes or better? (average on Monday between 7am- 7pm)	Evening frequency of 60 minutes or better? (average on Monday between 7pm- 11pm)	Weekend daytime frequency of 60 minutes or better? (average on Saturday between 7am-7pm)	Evening and Weekend frequency of 60 minutes or better?	Daytime frequency of 30 minutes or better and evening/weekend frequency of 60 minutes or better	Daytime frequency of 19 minutes or better and evening/weekend frequency of 60 minutes or better
Solihull - Bacon's End : adj Waterloo Avenue		7 3	5	Yes	Yes	Yes	Yes	Yes	Yes	Yes	Yes
Solihull - Bacon's End : opp Bangor House	-	7 2	6	Yes	Yes	Yes	Yes	Yes	Yes	Yes	Yes
Solihull - Bacon's End : adj Bangor House	-	7 3	5	Yes	Yes	Yes	Yes	Yes	Yes	Yes	Yes
Solihull - Bacon's End : adj Tower Croft	3	3 2	3	Yes	No	Yes	Yes	Yes	Yes	Yes	No
Solihull - Chelmsley Wood : opp Stella Croft	10	5	7	Yes	Yes	Yes	Yes	Yes	Yes	Yes	Yes
Solihull - Chelmsley Wood : adj Stella Croft	10) 6	7	Yes	Yes	Yes	Yes	Yes	Yes	Yes	Yes
Solihull - Birmingham Business Park : adj Tulip	10	5	7	Yes	Yes	Yes	Yes	Yes	Yes	Yes	Yes
Solihull - Chelmsley Wood : Chelmsley Interchang	16	5 7	12	Yes	Yes	Yes	Yes	Yes	Yes	Yes	Yes
Solihull - Birmingham Business Park : adj Helmsw	15	5 8	11	Yes	Yes	Yes	Yes	Yes	Yes	Yes	Yes
Solihull - Fordbridge : opp Kington Gardens	8	3 4	6	Yes	Yes	Yes	Yes	Yes	Yes	Yes	Yes
Solihull - Fordbridge : adj Kington Gardens	8	3 4	6	Yes	Yes	Yes	Yes	Yes	Yes	Yes	Yes
Solihull - Fordbridge : adj Hillside Drive	(5 2	5	Yes	Yes	Yes	Yes	Yes	Yes	Yes	Yes
Solihull - Fordbridge : opp Chelmsley Rd	(5 2	5	Yes	Yes	Yes	Yes	Yes	Yes	Yes	Yes
Solihull - Fordbridge : adj City Technology Coll	(5 3	5	Yes	Yes	Yes	Yes	Yes	Yes	Yes	Yes
Solihull - Chelmsley Wood : before Chelmsley Rd	19	7	13	Yes	Yes	Yes	Yes	Yes	Yes	Yes	Yes
Solihull - Chelmsley Wood : after Chelmsley Rd	18	3 5	14	Yes	Yes	Yes	Yes	Yes	Yes	Yes	Yes
Solihull - Stonebridge : before Middle Bickenhil	(0 0	0	Yes	No	No	No	No	No	No	No
Solihull - Stonebridge : after Middle Bickenhill	(0 0	0	Yes	No	No	No	No	No	No	No
Solihull - Chelmsley Wood : Chelmsley Interchang	1:	1 6	9	Yes	Yes	Yes	Yes	Yes	Yes	Yes	Yes
Solihull - Marston Green : opp Brooklands Way	() 1	0	Yes	No	No	Yes	No	No	No	No
Solihull - Marston Green : adj Marston Green Int	8	3 2	6	Yes	Yes	Yes	Yes	Yes	Yes	Yes	Yes
Solihull - Marston Green : before Marston Green	8	3	6	Yes	Yes	Yes	Yes	Yes	Yes	Yes	Yes
Solihull - Marston Green : opp Marston Green Tav	8	3 2	6	Yes	Yes	Yes	Yes	Yes	Yes	Yes	Yes
Solihull - Fordbridge : opp City Technology Coll	(5 2	5	Yes	Yes	Yes	Yes	Yes	Yes	Yes	Yes
Solihull - Fordbridge : opp Corinne Croft	(5 3	5	Yes	Yes	Yes	Yes	Yes	Yes	Yes	Yes
Solihull - Fordbridge : adj Corinne Croft	(5 2	5	Yes	Yes	Yes	Yes	Yes	Yes	Yes	Yes
Solihull - Marston Green : The Greenway,	(0 0	0	Yes	No	No	No	No	No	No	No
Solihull - Chelmsley Wood : Chelmsley Interchang	20) 11	14	Yes	Yes	Yes	Yes	Yes	Yes	Yes	Yes
Solihull - Chelmsley Wood : Chelmsley Interchang	10	5	7	Yes	Yes	Yes	Yes	Yes	Yes	Yes	Yes
Solihull - Chelmsley Wood : Chelmsley Interchang	8	3 4	6	Yes	Yes	Yes	Yes	Yes	Yes	Yes	Yes
Solihull - Chelmsley Wood : Chelmsley Interchang	17	7 7	14	Yes	Yes	Yes	Yes	Yes	Yes	Yes	Yes
Solihull - Birmingham Business Park : Bluebell D	8	3 4	6	Yes	Yes	Yes	Yes	Yes	Yes	Yes	Yes
Solihull - Birmingham Business Park : adj Bluebe	8	3 4	6	Yes	Yes	Yes	Yes	Yes	Yes	Yes	Yes
Solihull - Fordbridge : adj Blackcat Close	(-			Yes	Yes	Yes	Yes	Yes	Yes	Yes
Solihull - Fordbridge : opp Archbishop Grimshaw	(-			Yes	Yes	Yes	Yes	Yes	Yes	Yes
Solihull - Fordbridge : adj Archbishop Grimshaw	(5 3	5	Yes	Yes	Yes	Yes	Yes	Yes	Yes	Yes
Solihull - Fordbridge : before Cooks Lane	(5 2			Yes	Yes	Yes	Yes	Yes	Yes	Yes
Solihull - Chelmsley Wood : adj Helmswood Drive	() 1			No	No	Yes	No	No	No	No
Solihull - Chelmsley Wood : opp Helmswood Drive	(-			No	No	Yes	No	No	No	No
Solihull - Chelmsley Wood : adj Poplar Avenue	(-	0		No	No	Yes	No	No	No	No
Solihull - Chelmsley Wood : opp Poplar Avenue	(-			No	No	Yes	No	No	No	No
Solihull - Chelmsley Wood : opp Walnut Close	(-	0		No	No	Yes	No	No	No	No
Solihull - Chelmsley Wood : adj Walnut Close	(-	0		No	No	Yes	No	No	No	No
Solihull - Chelmsley Wood : Woodlands Way,	8	3 4	6	Yes	Yes	Yes	Yes	Yes	Yes	Yes	Yes

Name	Average Mon 7am- 7pm	Average Mon 7pm 11pm	Average Sat 7am- 7pm	Within 400m of SMBC boundary?	Daytime frequency of 15 minutes or better? (average on Monday between 7am- 7pm)	Daytime frequency of 30 minutes or better? (average on Monday between 7am- 7pm)	Evening frequency of 60 minutes or better? (average on Monday between 7pm- 11pm)	Weekend daytime frequency of 60 minutes or better? (average on Saturday between 7am-7pm)	Evening and Weekend frequency of 60 minutes or better?	Daytime frequency of 30 minutes or better and evening/weekend frequency of 60 minutes or better	Daytime frequency of 19 minutes or better and evening/weekend frequency of 60 minutes or better
Solihull - Fordbridge : adj Brickhill Drive	10) 6	7	Yes	Yes	Yes	Yes	Yes	Yes	Yes	Yes
Solihull - Fordbridge : opp Brickhill Drive	10				Yes	Yes	Yes	Yes	Yes	Yes	Yes
Solihull - Fordbridge : adj Shelly Close	10) 5	7	Yes	Yes	Yes	Yes	Yes	Yes	Yes	Yes
Solihull - Chelmsley Wood : adj Woodlands Way	8	3 4	6	Yes	Yes	Yes	Yes	Yes	Yes	Yes	Yes
Solihull - Birmingham Business Park : opp Yorkmi	3	1	1	Yes	No	Yes	Yes	Yes	Yes	Yes	No
Solihull - Birmingham Business Park : adj Yorkmi	3	1	1	Yes	No	Yes	Yes	Yes	Yes	Yes	No
Solihull - Bacon's End : before Clopton Crescent	12	4	8	Yes	Yes	Yes	Yes	Yes	Yes	Yes	Yes
Solihull - National Exhibition Centre : opp Bick	3	2	3	Yes	No	Yes	Yes	Yes	Yes	Yes	No
Solihull - Kingshurst : Schofield Rd,	1	. 0	1	Yes	No	No	No	Yes	No	No	No
Solihull - Kingshurst : opp Schofield Rd	1	. 0	1	Yes	No	No	No	Yes	No	No	No
Solihull - Kingshurst : opp Oakthorpe Drive	12	4	9	Yes	Yes	Yes	Yes	Yes	Yes	Yes	Yes
Solihull - Kingshurst : adj Oakthorpe Drive	11	. 3	9	Yes	Yes	Yes	Yes	Yes	Yes	Yes	Yes
Solihull - Kingshurst : before Overgreen Drive	11	. 3	9	Yes	Yes	Yes	Yes	Yes	Yes	Yes	Yes
Birmingham - Castle Bromwich : opp Hall Rd	13	3	9	Yes	Yes	Yes	Yes	Yes	Yes	Yes	Yes
Birmingham - Buckland End : opp Heathland Avenue	20	8	14	Yes	Yes	Yes	Yes	Yes	Yes	Yes	Yes
Birmingham - Buckland End : adj Heathland Avenue	20	7	14	Yes	Yes	Yes	Yes	Yes	Yes	Yes	Yes
Solihull - Kingshurst : adj Silverbirch Rd	4	1	4	Yes	Yes	Yes	Yes	Yes	Yes	Yes	Yes
Solihull - Kingshurst : opp Silverbirch Rd	4	2	4	Yes	Yes	Yes	Yes	Yes	Yes	Yes	Yes
Birmingham - Castle Bromwich : adj Hall Rd	13	4	9	Yes	Yes	Yes	Yes	Yes	Yes	Yes	Yes
Solihull - Smith's Wood : adj Riding School	2	. 1	1	Yes	No	Yes	Yes	Yes	Yes	Yes	No
Birmingham - Castle Bromwich : adj Victory Hall	3	1	3	Yes	No	Yes	Yes	Yes	Yes	Yes	No
Solihull - Bacon's End : opp Lundy View	10	3	6	Yes	Yes	Yes	Yes	Yes	Yes	Yes	Yes
Solihull - Bacon's End : adj Lundy View	10) 2	6	Yes	Yes	Yes	Yes	Yes	Yes	Yes	Yes
Solihull - Smith's Wood : adj Tamar Drive	3	2	3	Yes	No	Yes	Yes	Yes	Yes	Yes	No
Solihull - Smith's Wood : opp Tamar Drive	3	1	3	Yes	No	Yes	Yes	Yes	Yes	Yes	No
Solihull - Smith's Wood : adj Springfield Rd	7	3	6	Yes	Yes	Yes	Yes	Yes	Yes	Yes	Yes
Solihull - Smith's Wood : opp Springfield Rd	8	3 2	6	Yes	Yes	Yes	Yes	Yes	Yes	Yes	Yes
Solihull - Smith's Wood : adj Bosworth Wood Scho	12	. 4	8	Yes	Yes	Yes	Yes	Yes	Yes	Yes	Yes
Solihull - Smith's Wood : opp Riding School	2	! 1	1	Yes	No	Yes	Yes	Yes	Yes	Yes	No
Solihull - Smith's Wood : after Chester Rd	2	! 1			No	Yes	Yes	Yes	Yes	Yes	No
Solihull - Smith's Wood : before Chester Rd	2	_			No	Yes	Yes	Yes	Yes	Yes	No
Birmingham - Castle Bromwich : before Impsley Cl	4		3		Yes	Yes	Yes	Yes	Yes	Yes	Yes
Birmingham - Castle Bromwich : adj Beechcroft Ro	7		5		Yes	Yes	Yes	Yes	Yes	Yes	Yes
Birmingham - Castle Bromwich : adj Old Croft Lan	13		9		Yes	Yes	Yes	Yes	Yes	Yes	Yes
Birmingham - Castle Bromwich : before Old Croft	13		9		Yes	Yes	Yes	Yes	Yes	Yes	Yes
Birmingham - Castle Bromwich : adj School Lane	13		9		Yes	Yes	Yes	Yes	Yes	Yes	Yes
Birmingham - Castle Bromwich : opp School Lane	13		9		Yes	Yes	Yes	Yes	Yes	Yes	Yes
Birmingham - Castle Bromwich : adj Southfield Av	7	•	5		Yes	Yes	Yes	Yes	Yes	Yes	Yes
Birmingham - Castle Bromwich : opp Southfield Av	7	-	5		Yes	Yes	Yes	Yes	Yes	Yes	Yes
Solihull - Smith's Wood : opp Riley Drive	1		1		No	No	No	Yes	No	No	No
Birmingham - Castle Bromwich : opp Marlborough R	3		3		No	Yes	Yes	Yes	Yes	Yes	No
Solihull - Smith's Wood : opp Windward Way	12		8		Yes	Yes	Yes	Yes	Yes	Yes	Yes
Solihull - Smith's Wood : adj Windward Way	13		9		Yes	Yes	Yes	Yes	Yes	Yes	Yes
Solihull - Smith's Wood : adj Green Lane P.O.	16	5 5	11	Yes	Yes	Yes	Yes	Yes	Yes	Yes	Yes

Name	Average Mon 7am- 7pm	Average Mon 7pm 11pm	•	Within 400m of SMBC boundary?	Daytime frequency of 15 minutes or better? (average on Monday between 7am- 7pm)	Daytime frequency of 30 minutes or better? (average on Monday between 7am- 7pm)	Evening frequency of 60 minutes or better? (average on Monday between 7pm- 11pm)	Weekend daytime frequency of 60 minutes or better? (average on Saturday between 7am-7pm)	Evening and Weekend frequency of 60 minutes or better?	Daytime frequency of 30 minutes or better and evening/weekend frequency of 60 minutes or better	Daytime frequency of 1 minutes or better and evening/weekend frequency of 60 minute or better
Solihull - Smith's Wood : opp Green Lane P.O.	15	5 5	11	Yes	Yes	Yes	Yes	Yes	Yes	Yes	Yes
Solihull - Smith's Wood : opp Hurst Lane North	16		11		Yes	Yes	Yes	Yes	Yes	Yes	Yes
Solihull - Smith's Wood : adj Hurst Lane North	16		11		Yes	Yes	Yes	Yes	Yes	Yes	Yes
Solihull - Smith's Wood : adj Park Hall School	2	. 1	1	Yes	No	Yes	Yes	Yes	Yes	Yes	No
Solihull - Kingshurst : adj Smiths Wood School	3	1	3	Yes	No	Yes	Yes	Yes	Yes	Yes	No
Solihull - Kingshurst : opp Smiths Wood School	3	2	3	Yes	No	Yes	Yes	Yes	Yes	Yes	No
Solihull - Smith's Wood : opp Rover Drive	1	. 0	1	Yes	No	No	No	Yes	No	No	No
Solihull - Smith's Wood : before Singer Croft	1	. 0	1	Yes	No	No	No	Yes	No	No	No
Birmingham - Castle Bromwich : adj Marlborough R	3	1	3	Yes	No	Yes	Yes	Yes	Yes	Yes	No
Solihull - Smith's Wood : adj Hazelhurst Road	4	2	4	Yes	Yes	Yes	Yes	Yes	Yes	Yes	Yes
Solihull - Smith's Wood : opp Hazelhurst Road	4	1	4	Yes	Yes	Yes	Yes	Yes	Yes	Yes	Yes
Solihull - Kingshurst : after Chester Rd	3	1	3	Yes	No	Yes	Yes	Yes	Yes	Yes	No
Solihull - Kingshurst : adj Smiths Wood School	2	. 1	2	Yes	No	Yes	Yes	Yes	Yes	Yes	No
Birmingham - Castle Bromwich : opp Victory Hall	3	2	3	Yes	No	Yes	Yes	Yes	Yes	Yes	No
Birmingham - Castle Bromwich : opp Whateley Gree	3	2	3	Yes	No	Yes	Yes	Yes	Yes	Yes	No
Birmingham - Castle Bromwich : adj Whateley Gree	3	1	3	Yes	No	Yes	Yes	Yes	Yes	Yes	No
Birmingham - Castle Bromwich : adj Faircroft Rd	4	2	3	Yes	Yes	Yes	Yes	Yes	Yes	Yes	Yes
Birmingham - Castle Bromwich : opp Faircroft Rd	4	2	3	Yes	Yes	Yes	Yes	Yes	Yes	Yes	Yes
Birmingham - Castle Bromwich : adj Castello Driv	4	2	3	Yes	Yes	Yes	Yes	Yes	Yes	Yes	Yes
Birmingham - Castle Bromwich : opp Castello Driv	4	2	3	Yes	Yes	Yes	Yes	Yes	Yes	Yes	Yes
Birmingham - Castle Bromwich : opp Stoneymoor Dr	4	2	3	Yes	Yes	Yes	Yes	Yes	Yes	Yes	Yes
Birmingham - Castle Bromwich : adj Stoneymoor Dr	4	2	3	Yes	Yes	Yes	Yes	Yes	Yes	Yes	Yes
Birmingham - Castle Bromwich : opp Flecknoe Clos	4	2	3	Yes	Yes	Yes	Yes	Yes	Yes	Yes	Yes
Birmingham - Castle Bromwich : adj Timberley Lan	14	3	9	Yes	Yes	Yes	Yes	Yes	Yes	Yes	Yes
Solihull - Smith's Wood : opp Bosworth Wood Scho	13	4	9	Yes	Yes	Yes	Yes	Yes	Yes	Yes	Yes
Solihull - Smith's Wood : adj Woodpecker Grove	3	2	3	Yes	No	Yes	Yes	Yes	Yes	Yes	No
Solihull - Smith's Wood : adj Swift Close	11	. 2	7	Yes	Yes	Yes	Yes	Yes	Yes	Yes	Yes
Solihull - Smith's Wood : opp Buckingham Rd	3	2	3	Yes	No	Yes	Yes	Yes	Yes	Yes	No
Solihull - Smith's Wood : Buckingham Rd,	3	1	3	Yes	No	Yes	Yes	Yes	Yes	Yes	No
Solihull - Smith's Wood : opp Trent Drive	3	1	3	Yes	No	Yes	Yes	Yes	Yes	Yes	No
Solihull - Smith's Wood : adj Trent Drive	3	2	3	Yes	No	Yes	Yes	Yes	Yes	Yes	No
Solihull - Smith's Wood : adj Orkney Croft	10) 2	7	Yes	Yes	Yes	Yes	Yes	Yes	Yes	Yes
Solihull - Smith's Wood : Woodpecker Grove,	3	1	3	Yes	No	Yes	Yes	Yes	Yes	Yes	No
Solihull - Smith's Wood : opp Orkney Croft	10) 3	6	Yes	Yes	Yes	Yes	Yes	Yes	Yes	Yes
Solihull - Smith's Wood : adj Hurst Lane	4	2	4	Yes	Yes	Yes	Yes	Yes	Yes	Yes	Yes
Solihull - Smith's Wood : opp Hurst Lane	14	3	9	Yes	Yes	Yes	Yes	Yes	Yes	Yes	Yes
Birmingham - Castle Bromwich : opp Timberley Lan	14	4	9		Yes	Yes	Yes	Yes	Yes	Yes	Yes
Birmingham - Castle Bromwich : opp Kingsleigh Dr	4	_	3		Yes	Yes	Yes	Yes	Yes	Yes	Yes
Birmingham - Castle Bromwich : adj Kingsleigh Dr	4	_			Yes	Yes	Yes	Yes	Yes	Yes	Yes
Solihull - Smith's Wood : adj Greenfinch Rd	10				Yes	Yes	Yes	Yes	Yes	Yes	Yes
Solihull - Smith's Wood : opp Greenfinch Rd	10		6		Yes	Yes	Yes	Yes	Yes	Yes	Yes
Solihull - Smith's Wood : adj Kingfisher Drive	10		7	Yes	Yes	Yes	Yes	Yes	Yes	Yes	Yes
Solihull - Smith's Wood : opp Kingfisher Drive	10		6	Yes	Yes	Yes	Yes	Yes	Yes	Yes	Yes
Solihull - Smith's Wood : adj Lanchester Way	10) 3	6	Yes	Yes	Yes	Yes	Yes	Yes	Yes	Yes

Name	Average Mon 7am- 7pm	Average Mon 7pm 11pm	Average · Sat 7am- 7pm	Within 400m of SMBC boundary?	Daytime frequency of 15 minutes or better? (average on Monday between 7am- 7pm)	Daytime frequency of 30 minutes or better? (average on Monday between 7am- 7pm)	Evening frequency of 60 minutes or better? (average on Monday between 7pm- 11pm)	Weekend daytime frequency of 60 minutes or better? (average on Saturday between 7am-7pm)	Evening and Weekend frequency of 60 minutes or better?	Daytime frequency of 30 minutes or better and evening/weekend frequency of 60 minutes or better	Daytime frequency of 15 minutes or better and evening/weekend frequency of 60 minutes or better
Birmingham - Castle Bromwich : adj Flecknoe Clos	4	2	3	Yes	Yes	Yes	Yes	Yes	Yes	Yes	Yes
Solihull - Smith's Wood : opp Swift Close	10			Yes	Yes	Yes	Yes	Yes	Yes	Yes	Yes
Birmingham - Castle Bromwich : adj Whateley Gree	3		3	Yes	No	Yes	Yes	Yes	Yes	Yes	No
Birmingham - Castle Bromwich : opp Whateley Gree	0			Yes	No	No	No	No	No	No	No
Birmingham - Castle Bromwich : opp Tomlinson Rd	2			Yes	No	Yes	Yes	Yes	Yes	Yes	No
Birmingham - Castle Bromwich : opp Water Orton R	- 5			Yes	Yes	Yes	Yes	Yes	Yes	Yes	Yes
Birmingham - Castle Bromwich : adj Water Orton R	5	3	4	Yes	Yes	Yes	Yes	Yes	Yes	Yes	Yes
Solihull - Smith's Wood : opp Morris Croft	1			Yes	No	No	No	Yes	No	No	No
Solihull - Smith's Wood : opp Park Hall School	2		1	Yes	No	Yes	Yes	Yes	Yes	Yes	No
Birmingham - Castle Bromwich : adj Tomlinson Rd	2	_		Yes	No	Yes	Yes	Yes	Yes	Yes	No
Solihull - Kingshurst : after Chester Rd	4			Yes	Yes	Yes	Yes	Yes	Yes	Yes	Yes
Solihull - Kingshurst : adj Kingshurst Way	7			Yes	Yes	Yes	Yes	Yes	Yes	Yes	Yes
Solihull - Kingshurst : opp Kingshurst Way	7			Yes	Yes	Yes	Yes	Yes	Yes	Yes	Yes
Solihull - Kingshurst : before Chester Rd	3			Yes	No	Yes	Yes	Yes	Yes	Yes	No
Solihull - Bacon's End : opp Sanda Croft	10			Yes	Yes	Yes	Yes	Yes	Yes	Yes	Yes
Solihull - Bacon's End : adj Sanda Croft	10			Yes	Yes	Yes	Yes	Yes	Yes	Yes	Yes
Solihull - Hockley Heath : after Hockley Heath	1		1		No	No	Yes	Yes	Yes	No	No
Birmingham - Warstock : before Yardley Wood Rd	3			Yes	No	Yes	Yes	Yes	Yes	Yes	No
Birmingham - Highter's Heath : before Daisy Farm	3			Yes	No	Yes	Yes	Yes	Yes	Yes	No
Birmingham - Warstock : adj Cleeve Rd	3			Yes	No	Yes	Yes	Yes	Yes	Yes	No
Birmingham - Warstock : before Arlington Rd	3			Yes	No	Yes	Yes	Yes	Yes	Yes	No
Birmingham - Warstock : after Yardley Wood Rd	3	_	3	Yes	No	Yes	Yes	Yes	Yes	Yes	No
Solihull - Solihull Lodge : adj Greenslade Rd	3			Yes	No	Yes	Yes	Yes	Yes	Yes	No
Solihull - Solihull Lodge : opp Greenslade Rd	3	_	3	Yes	No	Yes	Yes	Yes	Yes	Yes	No
Solihull - Solihull Lodge : adj Oxhill Rd	3	_		Yes	No	Yes	Yes	Yes	Yes	Yes	No
Solihull - Solihull Lodge : opp Oxhill Rd	3			Yes	No	Yes	Yes	Yes	Yes	Yes	No
Birmingham - Warstock : opp Cleeve Rd	3	_		Yes	No	Yes	Yes	Yes	Yes	Yes	No
Birmingham - Yardley Wood : adj Slade Lane	3			Yes	No	Yes	Yes	Yes	Yes	Yes	No
Birmingham - Yardley Wood : opp Slade Lane	3	_		Yes	No	Yes	Yes	Yes	Yes	Yes	No
Birmingham - Warstock : after Arlington Rd	3			Yes	No	Yes	Yes	Yes	Yes	Yes	No
Birmingham - Warstock : Greenford Rd,	3			Yes	No	Yes	Yes	Yes	Yes	Yes	No
Birmingham - Highter's Heath : Daisy Farm Rd,	3	_	-	Yes	No	Yes	Yes	Yes	Yes	Yes	No
Birmingham - Warstock : on Arlington Rd	3	_		Yes	No	Yes	Yes	Yes	Yes	Yes	No
Birmingham - Highter's Heath : adj Daisy Farm Re	8			Yes	Yes	Yes	Yes	Yes	Yes	Yes	Yes
Birmingham - Yardley Wood : adj Gracemere Cresce	0		•	Yes	No	No	No	No	No	No	No
Birmingham - Yardley Wood : on Gracemere Crescen	0			Yes	No	No	No	No	No	No	No
Birmingham - Robin Hood : after Hall Green Bound	11	. 5		Yes	Yes	Yes	Yes	Yes	Yes	Yes	Yes
Birmingham - Acock's Green : adj Hartshill Rd	3			Yes	No	Yes	No	Yes	No	No	No
Birmingham - Acock's Green : opp Hartshill Rd	3			Yes	No	Yes	No	Yes	No	No	No
Solihull - Lyndon : adj Bosworth Rd	4			Yes	Yes	Yes	No	Yes	No	No	No
Birmingham - Fox Hollies : opp Fox Hollies Park	6			Yes	Yes	Yes	Yes	Yes	Yes	Yes	Yes
Birmingham - Fox Hollies : opp Severne Grove	6			Yes	Yes	Yes	Yes	Yes	Yes	Yes	Yes
Birmingham - Acock's Green : adj The Avenue	3			Yes	No	Yes	No	Yes	No	No	No
Birmingham - Gospel Oak : opp Tavistock Rd	6		-	Yes	Yes	Yes	Yes	Yes	Yes	Yes	Yes
	·		-							. 23	. 23

Name	Average Mon 7am- 7pm	Average Mon 7pm 11pm	Average · Sat 7am- 7pm	Within 400m of SMBC boundary?	Daytime frequency of 15 minutes or better? (average on Monday between 7am- 7pm)	Daytime frequency of 30 minutes or better? (average on Monday between 7am- 7pm)	Evening frequency of 60 minutes or better? (average on Monday between 7pm- 11pm)	Weekend daytime frequency of 60 minutes or better? (average on Saturday between 7am-7pm)	Evening and Weekend frequency of 60 minutes or better?	Daytime frequency of 30 minutes or better and evening/weekend frequency of 60 minutes or better	Daytime frequency of 15 minutes or better and evening/weekend frequency of 60 minutes or better
Birmingham - Gospel Oak : adj Tavistock Rd	E	5 3	4	Yes	Yes	Yes	Yes	Yes	Yes	Yes	Yes
Birmingham - Acock's Green : after Anson Grove	2				No	Yes	No	Yes	No	No	No
Birmingham - Acock's Green : adj Thornfield Rd	6				Yes	Yes	Yes	Yes	Yes	Yes	Yes
Birmingham - Acock's Green : Culham Close,	14				Yes	Yes	Yes	Yes	Yes	Yes	Yes
Birmingham - Stockfield : The Vineries,	2				No	Yes	No	Yes	No	No	No
Birmingham - Stockfield : opp The Vineries	2				No	Yes	No	Yes	No	No	No
Birmingham - Stockfield : before The Journeys En	2				No	Yes	No	Yes	No	No	No
Birmingham - Stockfield : after The Journeys End	2				No	Yes	No	Yes	No	No	No
Birmingham - Acock's Green : opp Thornfield Rd	6		4		Yes	Yes	Yes	Yes	Yes	Yes	Yes
Birmingham - Acock's Green : opp Pollard Rd	6				Yes	Yes	Yes	Yes	Yes	Yes	Yes
Birmingham - Acock's Green : adj Pollard Rd	6				Yes	Yes	Yes	Yes	Yes	Yes	Yes
Birmingham - Stockfield : Pierce Ave,	1		-		No	No	No	Yes	No	No	No
Birmingham - Robin Hood : before Robin Hood Isla	11				Yes	Yes	Yes	Yes	Yes	Yes	Yes
Birmingham - Robin Hood : opposite The Baldwin	4				Yes	Yes	Yes	Yes	Yes	Yes	Yes
Birmingham - Gospel Oak : before Sleaford Rd	C	-			No	No	No	No	No	No	No
Birmingham - Gospel Oak : after Sleaford Rd	1				No	No	No	Yes	No	No	No
Birmingham - Gospel Oak : before Sleaford Rd	1				No	No	No	Yes	No	No	No
Solihull - Lyndon : opp Bosworth Rd	2				No	Yes	No	Yes	No	No	No
Birmingham - Fox Hollies : adj Severne Grove	6		4		Yes	Yes	Yes	Yes	Yes	Yes	Yes
Birmingham - Fox Hollies : before Oakhurst Road	6				Yes	Yes	Yes	Yes	Yes	Yes	Yes
Birmingham - Robin Hood : adjacent The Baldwin	4				Yes	Yes	Yes	Yes	Yes	Yes	Yes
Birmingham - Robin Hood : after Robin Hood Islan	1	-			No	No	No	Yes	No	No	No
Birmingham - Robin Hood : before Wellfield Rd	1				No	No	No	Yes	No	No	No
Birmingham - Robin Hood : after Wellfield Rd	1		_		No	No	No	Yes	No	No	No
Birmingham - Robin Hood : after Robin Hood Islan	1		_		No	No	Yes	Yes	Yes	No	No
Birmingham - Gospel Oak : opp Westley Close	2				No	Yes	Yes	Yes	Yes	Yes	No
Birmingham - Gospel Oak : adj Gospel Farm Rd	12	2 5			Yes	Yes	Yes	Yes	Yes	Yes	Yes
Birmingham - Gospel Oak : adj Westley Close	2				No	Yes	Yes	Yes	Yes	Yes	No
Birmingham - Gospel Oak : after Redstone Farm Rd	C) 0	0		No	No	No	No	No	No	No
Birmingham - Robin Hood : adj Scribers Lane	4	1	3	Yes	Yes	Yes	Yes	Yes	Yes	Yes	Yes
Birmingham - Robin Hood : opp Scribers Lane	4	1	3		Yes	Yes	Yes	Yes	Yes	Yes	Yes
Solihull - Haslucks Green : opp Geoffrey Rd	C	0	0	Yes	No	No	No	No	No	No	No
Solihull - Haslucks Green : after Geoffrey Rd	C	0	0	Yes	No	No	No	No	No	No	No
Birmingham - Robin Hood : after Robin Hood Islan	11	. 8	8	Yes	Yes	Yes	Yes	Yes	Yes	Yes	Yes
Birmingham - Robin Hood : before Hall Green Boun	11	. 5	8	Yes	Yes	Yes	Yes	Yes	Yes	Yes	Yes
Birmingham - Robin Hood : before Robin Hood Isla	1	. 0	1	Yes	No	No	No	Yes	No	No	No
Birmingham - Acock's Green : after Oxford Rd	14	1 5	10	Yes	Yes	Yes	Yes	Yes	Yes	Yes	Yes
Birmingham - Acock's Green : adj Lincoln Rd	8	3	5	Yes	Yes	Yes	Yes	Yes	Yes	Yes	Yes
Birmingham - Acock's Green : behind Bretton Road	6	5 2	5	Yes	Yes	Yes	Yes	Yes	Yes	Yes	Yes
Solihull - Tile Cross : opp Mackadown Lane	7	7 2	6	Yes	Yes	Yes	Yes	Yes	Yes	Yes	Yes
Solihull - Sheldon : opp The Wheatsheaf	11	. 6			Yes	Yes	Yes	Yes	Yes	Yes	Yes
Lyndon End : opp Lyndon Rd	14	8	11	Yes	Yes	Yes	Yes	Yes	Yes	Yes	Yes
Lyndon End : adj Lyndon Rd											
Eyndon End : ddj Eyndon Nd	14	1 7	11	Yes	Yes	Yes	Yes	Yes	Yes	Yes	Yes

Name	Average Mon 7am- 7pm	Average Mon 7pm 11pm	Average Sat 7am- 7pm	Within 400m of SMBC boundary?	Daytime frequency of 15 minutes or better? (average on Monday between 7am- 7pm)	Daytime frequency of 30 minutes or better? (average on Monday between 7am- 7pm)	Evening frequency of 60 minutes or better? (average on Monday between 7pm- 11pm)	Weekend daytime frequency of 60 minutes or better? (average on Saturday between 7am-7pm)	Evening and Weekend frequency of 60 minutes or better?	Daytime frequency of 30 minutes or better and evening/weekend frequency of 60 minutes or better	Daytime frequency of 19 minutes or better and evening/weekend frequency of 60 minutes or better
Birmingham - Yardley : opp Steyning Rd	17	7 8	13	Yes	Yes	Yes	Yes	Yes	Yes	Yes	Yes
Lyndon End : adj Gilbertstone Avenue	14		11	Yes	Yes	Yes	Yes	Yes	Yes	Yes	Yes
Lyndon End : opp Gilbertstone Avenue	14	4 8	11	Yes	Yes	Yes	Yes	Yes	Yes	Yes	Yes
Lyndon End : adj Brays Rd	14	4 8	11		Yes	Yes	Yes	Yes	Yes	Yes	Yes
Birmingham - Yardley : before Sunnymead Rd	(0 0	0	Yes	No	No	No	No	No	No	No
Birmingham - Cranes Park : adj Glencroft Rd	2	4 2	3		Yes	Yes	Yes	Yes	Yes	Yes	Yes
Birmingham - Cranes Park : adj The Arden Oak	4	4 2	3	Yes	Yes	Yes	Yes	Yes	Yes	Yes	Yes
Solihull - Lyndon : adj Melton Avenue	(0 0	0	Yes	No	No	No	No	No	No	No
Solihull - Lyndon : before Melton Avenue	1	1 0	0	Yes	No	No	No	No	No	No	No
Solihull - Lyndon : after Lyndon Rd	(0	0	Yes	No	No	No	No	No	No	No
Solihull - Lyndon : before Lyndon Rd	(0 0	0	Yes	No	No	No	No	No	No	No
Solihull - Sheldon : adj Coalway Avenue	4	4 2	3	Yes	Yes	Yes	Yes	Yes	Yes	Yes	Yes
Solihull - Sheldon : opp Coalway Avenue	4			Yes	Yes	Yes	Yes	Yes	Yes	Yes	Yes
Solihull - Sheldon : adj Wells Rd	4			Yes	Yes	Yes	Yes	Yes	Yes	Yes	Yes
Solihull - Sheldon : after Coventry Rd	10	3	8	Yes	Yes	Yes	Yes	Yes	Yes	Yes	Yes
Solihull - Sheldon : before Coventry Rd	10) 4	8	Yes	Yes	Yes	Yes	Yes	Yes	Yes	Yes
Solihull - Sheldon : adj Mardon Rd	17	7 7	14	Yes	Yes	Yes	Yes	Yes	Yes	Yes	Yes
Solihull - Sheldon : opp Wells Rd	4	4 2	3	Yes	Yes	Yes	Yes	Yes	Yes	Yes	Yes
Lyndon End : opp Brays Rd	14	4 7	11	Yes	Yes	Yes	Yes	Yes	Yes	Yes	Yes
Lyndon End : adj Wagon Lane	7	7 3	6	Yes	Yes	Yes	Yes	Yes	Yes	Yes	Yes
Lyndon End : opp Keswick Rd	15	5 7	11	Yes	Yes	Yes	Yes	Yes	Yes	Yes	Yes
Lyndon End : adj Keswick Rd	14	4 8	11	Yes	Yes	Yes	Yes	Yes	Yes	Yes	Yes
Solihull - Tile Cross : adj Shirestone Rd	10	5	7	Yes	Yes	Yes	Yes	Yes	Yes	Yes	Yes
Solihull - Tile Cross : opp Tile Cross Rd	18	3 9	13	Yes	Yes	Yes	Yes	Yes	Yes	Yes	Yes
Solihull - Tile Cross : before Tile Cross Island	15	5 6	11	Yes	Yes	Yes	Yes	Yes	Yes	Yes	Yes
Solihull - Bentley Heath : before Widney Rd	1	1 1	1	Yes	No	No	Yes	Yes	Yes	No	No
Solihull - Tile Cross : after Crosskey Close	8	3 4	6	Yes	Yes	Yes	Yes	Yes	Yes	Yes	Yes
Solihull - Tile Cross : after Tile Cross Island	15	5 5	11	Yes	Yes	Yes	Yes	Yes	Yes	Yes	Yes
Solihull - Bentley Heath : after Widney Rd	1	1 1	1	Yes	No	No	Yes	Yes	Yes	No	No
Solihull - Sharmans Cross : before Danford Lane	2	2 0	2	Yes	No	Yes	No	Yes	No	No	No
Birmingham - Shard End : after School Lane	8	3	6	Yes	Yes	Yes	Yes	Yes	Yes	Yes	Yes
Solihull - Hobs Moat : near Old Lode Lane	7	7 3	6	Yes	Yes	Yes	Yes	Yes	Yes	Yes	Yes
Solihull - Hobs Moat : after Old Lode Lane	7	7 3	6	Yes	Yes	Yes	Yes	Yes	Yes	Yes	Yes
Solihull - Tile Cross : adj Gressel Lane	10) 6	7	Yes	Yes	Yes	Yes	Yes	Yes	Yes	Yes
Solihull - Tile Cross : adj Tile Cross Rd	18	3 9	13	Yes	Yes	Yes	Yes	Yes	Yes	Yes	Yes
Solihull - Tile Cross : opp Braymoor Rd	15	5 6	12	Yes	Yes	Yes	Yes	Yes	Yes	Yes	Yes
Solihull - Tile Cross : opp Cumberford Ave	15	5 6	11	Yes	Yes	Yes	Yes	Yes	Yes	Yes	Yes
Solihull - Tile Cross : opp Gressel Lane	(0 0	0	Yes	No	No	No	No	No	No	No
Solihull - Tile Cross : opp Post Office	10) 6			Yes	Yes	Yes	Yes	Yes	Yes	Yes
Solihull - Tile Cross : adj Post Office	10		7		Yes	Yes	Yes	Yes	Yes	Yes	Yes
Solihull - Tile Cross : opp Shirestone Rd	11	1 6	7	Yes	Yes	Yes	Yes	Yes	Yes	Yes	Yes
Solihull - Sharmans Cross : after Danford Lane	2	2 0	2	Yes	No	Yes	No	Yes	No	No	No
Solihull - Tile Cross : opp Haywood Rd	15	5 6	12	Yes	Yes	Yes	Yes	Yes	Yes	Yes	Yes
Solihull - Tile Cross : adj Haywood Rd	15	5 7	12	Yes	Yes	Yes	Yes	Yes	Yes	Yes	Yes

Name	Average Mon 7am- 7pm	Average Mon 7pm- 11pm	Average Sat 7am- 7pm	Within 400m of SMBC boundary?	Daytime frequency of 15 minutes or better? (average on Monday between 7am- 7pm)	Daytime frequency of 30 minutes or better? (average on Monday between 7am- 7pm)	Evening frequency of 60 minutes or better? (average on Monday between 7pm- 11pm)	Weekend daytime frequency of 60 minutes or better? (average on Saturday between 7am-7pm)	Evening and Weekend frequency of 60 minutes or better?	Daytime frequency of 30 minutes or better and evening/weekend frequency of 60 minutes or better	Daytime frequency of 19 minutes or better and evening/weekend frequency of 60 minutes or better
Solihull - Tile Cross : adj Braymoor Rd	15	5 7	12	Yes	Yes	Yes	Yes	Yes	Yes	Yes	Yes
Solihull - Tile Cross : opp Crosskey Close	8		6		Yes	Yes	Yes	Yes	Yes	Yes	Yes
Solihull - Tile Cross : before Bell Lane	7	7 3	6	Yes	Yes	Yes	Yes	Yes	Yes	Yes	Yes
Solihull - Tile Cross : after Bell Lane	7	7 2	6	Yes	Yes	Yes	Yes	Yes	Yes	Yes	Yes
Solihull - Tile Cross : after Holly Lane	8	3 2	6	Yes	Yes	Yes	Yes	Yes	Yes	Yes	Yes
Solihull - Tile Cross : before Holly Lane	7	7 3	6	Yes	Yes	Yes	Yes	Yes	Yes	Yes	Yes
Solihull - Tile Cross : after St Giles Road	8	3 4	6	Yes	Yes	Yes	Yes	Yes	Yes	Yes	Yes
Solihull - Tile Cross : before St Giles Road	8	3 4	6	Yes	Yes	Yes	Yes	Yes	Yes	Yes	Yes
Birmingham - Buckland End : adj Schoolacre Road	7	7 2	6	Yes	Yes	Yes	Yes	Yes	Yes	Yes	Yes
Birmingham - Buckland End : opp Schoolacre Road	7	7 3	6	Yes	Yes	Yes	Yes	Yes	Yes	Yes	Yes
Birmingham - Shard End : adj School Playing Fiel	7	7 3	5	Yes	Yes	Yes	Yes	Yes	Yes	Yes	Yes
Birmingham - Shard End : opp School Playing Fiel	7	7 2	6	Yes	Yes	Yes	Yes	Yes	Yes	Yes	Yes
Birmingham - Shard End : adj Roebuck Close	7	7 2	6	Yes	Yes	Yes	Yes	Yes	Yes	Yes	Yes
Birmingham - Shard End : opp Roebuck Close	7	7 3	5	Yes	Yes	Yes	Yes	Yes	Yes	Yes	Yes
Birmingham - Shard End : opp Yorkswood Scout Cam	7	7 2	6	Yes	Yes	Yes	Yes	Yes	Yes	Yes	Yes
Birmingham - Shard End : before Yorkswood Scout	7	7 3	5	Yes	Yes	Yes	Yes	Yes	Yes	Yes	Yes
Birmingham - Shard End : after Kitsland Rd	7	7 3	5	Yes	Yes	Yes	Yes	Yes	Yes	Yes	Yes
Birmingham - Shard End : before Kitsland Rd	7	7 2	6	Yes	Yes	Yes	Yes	Yes	Yes	Yes	Yes
Birmingham - Bromford : opp Tameside Drive	10	5	8	Yes	Yes	Yes	Yes	Yes	Yes	Yes	Yes
Birmingham - Shard End : after Hurst Lane	7	7 3	5	Yes	Yes	Yes	Yes	Yes	Yes	Yes	Yes
Birmingham - Shard End : before Hurst Lane	7	7 2	6	Yes	Yes	Yes	Yes	Yes	Yes	Yes	Yes
Birmingham - Bromford : adj Tameside Drive	10	5	8	Yes	Yes	Yes	Yes	Yes	Yes	Yes	Yes
Birmingham - Buckland End : adj Berrandale Garde	10	5	8	Yes	Yes	Yes	Yes	Yes	Yes	Yes	Yes
Birmingham - Buckland End : opp Berrandale Garde	10	5	8	Yes	Yes	Yes	Yes	Yes	Yes	Yes	Yes
Birmingham - Hodgehill : adj Heathway	20	7	14	Yes	Yes	Yes	Yes	Yes	Yes	Yes	Yes
Birmingham - Buckland End : adj Newport Rd	20	8 (13	Yes	Yes	Yes	Yes	Yes	Yes	Yes	Yes
Birmingham - Buckland End : opp Newport Rd	20	7	14	Yes	Yes	Yes	Yes	Yes	Yes	Yes	Yes
Birmingham - Shard End : adj Kitsland Rd	7	7 2	6	Yes	Yes	Yes	Yes	Yes	Yes	Yes	Yes
Birmingham - Shard End : opp Kitsland Rd	7	7 3	5	Yes	Yes	Yes	Yes	Yes	Yes	Yes	Yes
Birmingham - Hodgehill : adj Shawsdale Rd	5	5 3	4	Yes	Yes	Yes	Yes	Yes	Yes	Yes	Yes
Birmingham - Hodgehill : opp Shawsdale Rd		5 2	4	Yes	Yes	Yes	Yes	Yes	Yes	Yes	Yes
Birmingham - Hodgehill : adj Millington Rd		5 3	4	Yes	Yes	Yes	Yes	Yes	Yes	Yes	Yes
Birmingham - Hodgehill : opp Millington Rd		5 2	4	Yes	Yes	Yes	Yes	Yes	Yes	Yes	Yes
Solihull - Birmingham Airport : nr Airport Way	6	5 5			Yes	Yes	Yes	Yes	Yes	Yes	Yes
Solihull - Needlers End : after Burberry Grove	2	2 0	2		No	Yes	No	Yes	No	No	No
Solihull - Needlers End : before Burberry Grove	2	2 0			No	Yes	No	Yes	No	No	No
Solihull - Knowle : Wilsons Arms,	3	-			No	Yes	Yes	Yes	Yes	Yes	No
Solihull - Dickens Heath : adj Birchy Leasowes L	1	-			No	No	No	Yes	No	No	No
Solihull - Hockley Heath : after Box Trees Rd	2				No	Yes	Yes	Yes	Yes	Yes	No
Solihull - Hockley Heath : before Box Trees Rd	2		2		No	Yes	Yes	Yes	Yes	Yes	No
Solihull - Tidbury Green : Adjacent Norton Lane	2				No	Yes	No	Yes	No	No	No
Solihull - Dickens Heath : opp Birchy Leasowes L	1	-	1		No	No	No	Yes	No	No	No
Solihull - Meriden : adjacent Whitestitch Lane	3	-	3		No	Yes	Yes	Yes	Yes	Yes	No
Solihull - Meriden : before Hampton Lane	3	3 2	3	Yes	No	Yes	Yes	Yes	Yes	Yes	No

Name	Average Mon 7am- 7pm	Average Mon 7pm 11pm	Average Sat 7am- 7pm	Within 400m of SMBC boundary?	Daytime frequency of 15 minutes or better? (average on Monday between 7am- 7pm)	Daytime frequency of 30 minutes or better? (average on Monday between 7am- 7pm)	Evening frequency of 60 minutes or better? (average on Monday between 7pm- 11pm)	Weekend daytime frequency of 60 minutes or better? (average on Saturday between 7am-7pm)	Evening and Weekend frequency of 60 minutes or better?	Daytime frequency of 30 minutes or better and evening/weekend frequency of 60 minutes or better	Daytime frequency of 15 minutes or better and evening/weekend frequency of 60 minutes or better
Solihull - Needlers End : adj Shenstone Drive	1	L 0	0	Yes	No	No	No	No	No	No	No
Solihull - Dorridge : adj Near Dorridge Station	1		1	Yes	No	No	Yes	Yes	Yes	No	No
Solihull - Dorridge : opp Near Dorridge Station	1			Yes	No	No	Yes	Yes	Yes	No	No
Solihull - Birmingham Business Park : adj Overfl					Yes	Yes	Yes	Yes	Yes	Yes	Yes
Solihull - Knowle : opp St Johns Close	1				No	No	Yes	Yes	Yes	No	No
Coventry - Eastern Green : before Hockley Lane				Yes	Yes	Yes	Yes	Yes	Yes	Yes	Yes
Coventry - Eastern Green : after Hockley Lane	(Yes	No	No	No	No	No	No	No
Solihull - Whitlocks End : adj Whitlocks End Sta	1		-		No	No	No	Yes	No	No	No
Solihull - Whitlocks End : adj Whitlocks End Sta	1				No	No	No	Yes	No	No	No
Solihull - Dickens Heath : adj Campion Way	1	•	_		No	No	No	Yes	No	No	No
Solihuli - Widney : opp Alderminster Road	(-	_	Yes	No	No	No	No	No	No	No
Solihull : after Princes Way	-		-								
Solihuli - Widney : adj Alderminster Road	1			Yes Yes	No No	No No	No No	Yes No	No No	No No	No No
Solihuli : after Whitefields Road	1									No	
					No	No No	No	Yes	No		No
Solihull : before Whitefields Road	1	-	_		No	No	No	Yes	No No	No	No No
Solihull : before Princes Way	1	•		Yes	No	No	No	Yes	No	No	No
Solihull - Dickens Heath : opp Boundary Lane	1	•	_		No	No	No	Yes	No	No	No
Solihull - Dickens Heath : before Calcutt Way	1	-			No	No	No	Yes	No	No	No
Solihull - Three May Poles : before Tanworth Lan	3		3	Yes	No	Yes	Yes	Yes	Yes	Yes	No
Solihull - Three May Poles : after Tanworth Lane	3	_	3	Yes	No	Yes	Yes	Yes	Yes	Yes	No
Solihull - Dickens Heath : adj Tythe Barn Lane	1	-		Yes	No	No	No	Yes	No	No	No
Solihull - Smith's Wood : opp Village Centre	2	_	_		No	Yes	Yes	Yes	Yes	Yes	No
Solihull - Dorridge : opp Beckford Croft	1		1		No	No	Yes	Yes	Yes	No	No
Coventry - Tile Hill North : after Banner Lane	6			Yes	Yes	Yes	Yes	Yes	Yes	Yes	Yes
Solihull - Chelmsley Wood : adj Hedingham Grove	C			Yes	No	No	No	No	No	No	No
Solihull - Smith's Wood : before Overgreen Drive	6			Yes	Yes	Yes	Yes	Yes	Yes	Yes	Yes
Solihull - Dorridge : adj Beckford Croft	1	_	_	Yes	No	No	Yes	Yes	Yes	No	No
Solihull - Chelmsley Wood : before Barnard Close	10			Yes	Yes	Yes	Yes	Yes	Yes	Yes	Yes
Solihull - Widney : opp Widney Lane Island	3	_	_	Yes	No	Yes	Yes	Yes	Yes	Yes	No
Solihull - Widney : after Widney Island	1	-		Yes	No	No	No	No	No	No	No
Solihull - Widney : before Widney Island	1	-		Yes	No	No	No	No	No	No	No
Solihull - Three May Poles : Light Hall School,	2		2	Yes	No	Yes	Yes	Yes	Yes	Yes	No
Solihull - Shirley : before Longmore Rd	17	7 8		Yes	Yes	Yes	Yes	Yes	Yes	Yes	Yes
Solihull - Monkspath : adj Exel	3		2	Yes	No	Yes	Yes	Yes	Yes	Yes	No
Solihull - Monkspath : opp Exel	3			Yes	No	Yes	Yes	Yes	Yes	Yes	No
Solihull - Dickens Heath : Tythe Barn Lane,	3	3 1		Yes	No	Yes	Yes	Yes	Yes	Yes	No
Solihull - Fordbridge : before Ilkley Grove	8		-	Yes	Yes	Yes	Yes	Yes	Yes	Yes	Yes
Solihull - Fordbridge : near Ilkley Grove	8		-	Yes	Yes	Yes	Yes	Yes	Yes	Yes	Yes
Solihull - Fordbridge : after Moat Croft	8	3 4	6	Yes	Yes	Yes	Yes	Yes	Yes	Yes	Yes
Solihull - Dorridge : after Ernsford Close	1	l 1	1	Yes	No	No	Yes	Yes	Yes	No	No
Solihull - Dorridge : before Ernsford Close	1	l 1	1	Yes	No	No	Yes	Yes	Yes	No	No
Solihull - Cheswick Green : opp Himley Rise	2	2 2	2	Yes	No	Yes	Yes	Yes	Yes	Yes	No
Solihull - Sharmans Cross : after Streetsbrook R	5	5 1	4	Yes	Yes	Yes	Yes	Yes	Yes	Yes	Yes
Solihull - Lyndon : opp Pierce Avenue	3	3 0	2	Yes	No	Yes	No	Yes	No	No	No

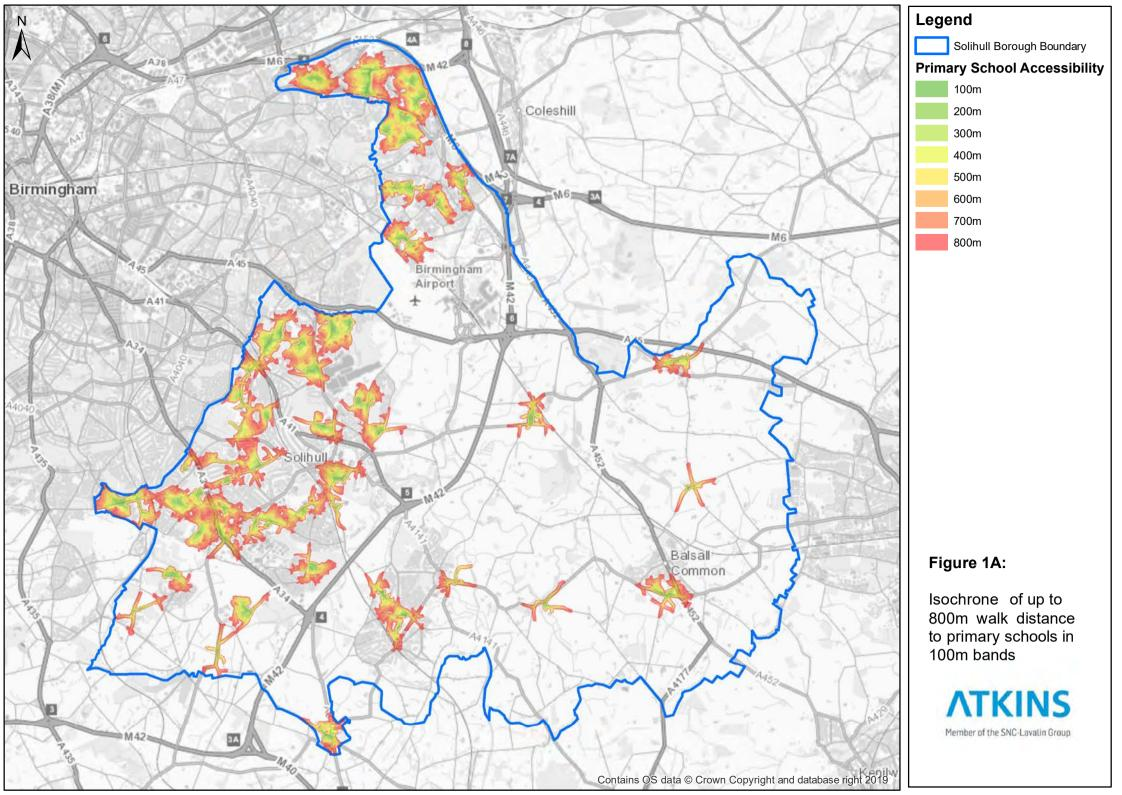
Name	Average Mon 7am- 7pm	Average A Mon 7pm· S 11pm	_	Within 400m of SMBC boundary?	Daytime frequency of 15 minutes or better? (average on Monday between 7am- 7pm)	Daytime frequency of 30 minutes or better? (average on Monday between 7am- 7pm)	Evening frequency of 60 minutes or better? (average on Monday between 7pm- 11pm)	Weekend daytime frequency of 60 minutes or better? (average on Saturday between 7am-7pm)	Evening and Weekend frequency of 60 minutes or better?	Daytime frequency of 30 minutes or better and evening/weekend frequency of 60 minutes or better	Daytime frequency of 19 minutes or better and evening/weekend frequency of 60 minutes or better
Solihull - Lyndon : adj Pierce Avenue	2	2 0	2	Yes	No	Yes	No	Yes	No	No	No
Olton : Bartley Close,	2	2 0	2		No	Yes	No	Yes	No	No	No
Olton : adj Bartley Close	2	2 0	2		No	Yes	No	Yes	No	No	No
Olton : Lyndon Rd, NE-bound	2	2 0	2		No	Yes	No	Yes	No	No	No
Olton : Lyndon Rd, SW-bound	2	2 0	2	Yes	No	Yes	No	Yes	No	No	No
Solihull - Elmdon : opp Cargo Terminal	7	7 4	5	Yes	Yes	Yes	Yes	Yes	Yes	Yes	Yes
Solihull - Elmdon : adj Cargo Terminal	(5 4	5	Yes	Yes	Yes	Yes	Yes	Yes	Yes	Yes
Solihull - National Exhibition Centre : before R	7	7 3	3	Yes	Yes	Yes	Yes	Yes	Yes	Yes	Yes
Solihull - Birmingham Airport : before Viking Rd	3	3 2	3	Yes	No	Yes	Yes	Yes	Yes	Yes	No
Solihull - Illshaw Heath : adj Innovation Centre	1	1	1	Yes	No	No	Yes	Yes	Yes	No	No
Solihull - Illshaw Heath : opp Innovation Centre	1	1	1	Yes	No	No	Yes	Yes	Yes	No	No
Solihull - Birmingham Business Park : opp Premie	4	0	0	Yes	Yes	Yes	No	No	No	No	No
Solihull - Birmingham Business Park : before Pre	4	0	0	Yes	Yes	Yes	No	No	No	No	No
Solihull - Birmingham Business Park : before The	4	1 0	0	Yes	Yes	Yes	No	No	No	No	No
Solihull - Sharmans Cross : before Streetsbrook		5 1	5	Yes	Yes	Yes	Yes	Yes	Yes	Yes	Yes
Solihull - Bacon's End : adjacent Cooks Lane	11	. 3	8	Yes	Yes	Yes	Yes	Yes	Yes	Yes	Yes
Solihull - Bacon's End : after Cooks Lane	12	2 4	8	Yes	Yes	Yes	Yes	Yes	Yes	Yes	Yes
Solihull - Smith's Wood : opp Wolseley Close	2	2 0	1	Yes	No	Yes	No	Yes	No	No	No
Coventry - Tile Hill North : after Goodman Way	3	3 1	3	Yes	No	Yes	Yes	Yes	Yes	Yes	No
Solihull - Kingshurst : adj Marston Drive	12	2 4	9	Yes	Yes	Yes	Yes	Yes	Yes	Yes	Yes
Solihull - Smith's Wood : adj Village Centre	2	2 1	2	Yes	No	Yes	Yes	Yes	Yes	Yes	No
Solihull - Bentley Heath : adj St George & St Th	(0	0	Yes	No	No	No	No	No	No	No
Solihull - Birmingham Business Park : opp The Li	4	0	0	Yes	Yes	Yes	No	No	No	No	No
Solihull - Bentley Heath : before Four Ashes Rd	1	1	1	Yes	No	No	Yes	Yes	Yes	No	No
Solihull - Bentley Heath : opp St George & St Th	(0	0	Yes	No	No	No	No	No	No	No
Solihull - Hobs Moat : adj Knights Bridge Rd	(0	0	Yes	No	No	No	No	No	No	No
Solihull - Hobs Moat : opp Knights Bridge Rd	(0	0	Yes	No	No	No	No	No	No	No
Solihull - Elmdon : on Jaguar Land Rover	(3	0	Yes	No	No	Yes	No	No	No	No
Solihull - Knowle : before Golden End Drive	1	L 0	1	Yes	No	No	No	Yes	No	No	No
Solihull - Knowle : after Golden End Drive	1	L 0	1	Yes	No	No	No	Yes	No	No	No
Solihull : before Station Rd	2	2 0	2	Yes	No	Yes	No	Yes	No	No	No
Solihull - Tidbury Green : Fulford Hall Rd,	1	L 0	1	Yes	No	No	No	Yes	No	No	No
Solihull - Tidbury Green : Dickens Heath Rd,	1	L 0	1	Yes	No	No	No	Yes	No	No	No
Solihull - Chelmsley Wood : after Hedingham Grov	(0	0	Yes	No	No	No	No	No	No	No
Solihull - Fen End : before Jaguar Land Rover	2	2 0	1	Yes	No	Yes	No	Yes	No	No	No
Solihull - Fen End : after Jaguar Land Rover	1	L 0	1	Yes	No	No	No	Yes	No	No	No
Solihull - Widney : before Winthorpe Drive	1	L 0	0		No	No	No	No	No	No	No
Solihull - Widney : adj Winthorpe Drive	1		0		No	No	No	No	No	No	No
Solihull - Balsall Common : before Drovers Close	1		0	Yes	No	No	No	No	No	No	No
Solihull - Balsall Common : Grovefield Crescent,	1	-	1	Yes	No	No	No	Yes	No	No	No
Solihull - Balsall Common : after Grovefield Cre	1	-	1		No	No	No	Yes	No	No	No
Solihull - Smith's Wood : before Chester Rd	1	•	1	Yes	No	No	No	Yes	No	No	No
Solihull - Smith's Wood : after Chester Rd	1	-	1		No	No	No	Yes	No	No	No
Birmingham - Shard End : adj War Memorial	2	2 0	1	Yes	No	Yes	No	Yes	No	No	No

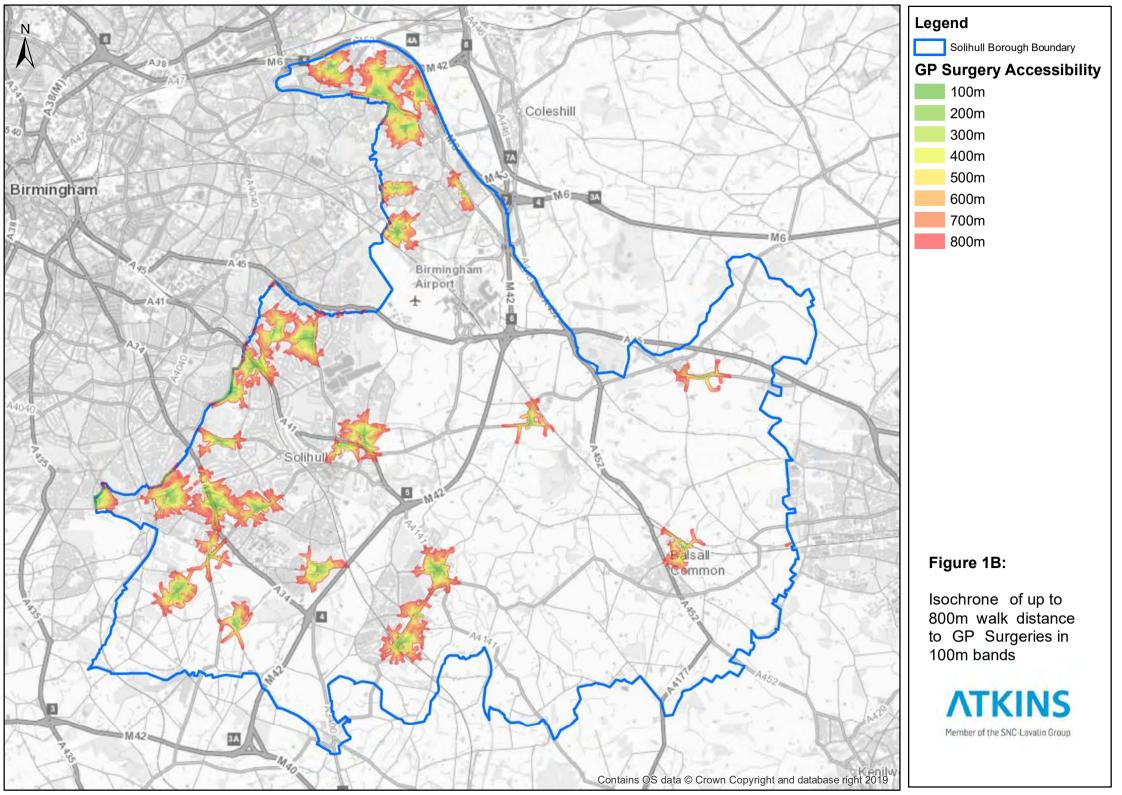
Name	Average Mon 7am- 7pm	Average Mon 7pm 11pm	Average Sat 7am- 7pm	Within 400m of SMBC boundary?	Daytime frequency of 15 minutes or better? (average on Monday between 7am- 7pm)	Daytime frequency of 30 minutes or better? (average on Monday between 7am- 7pm)	Evening frequency of 60 minutes or better? (average on Monday between 7pm- 11pm)	Weekend daytime frequency of 60 minutes or better? (average on Saturday between 7am-7pm)	Evening and Weekend frequency of 60 minutes or better?	Daytime frequency of 30 minutes or better and evening/weekend frequency of 60 minutes or better	Daytime frequency of 15 minutes or better and evening/weekend frequency of 60 minutes or better
Birmingham - Shard End : opp War Memorial	2	. 0	1	Yes	No	Yes	No	Yes	No	No	No
Solihull - Smith's Wood : adj Castle Bromwich Ju	11			Yes	Yes	Yes	Yes	Yes	Yes	Yes	Yes
Birmingham - Robin Hood : opp Pitmaston School	1			Yes	No	No	No	Yes	No	No	No
Birmingham - Robin Hood : adj Pitmaston School	1			Yes	No	No	No	Yes	No	No	No
Birmingham - Gospel Oak : before Arkley Rd	1			Yes	No	No	No	Yes	No	No	No
Birmingham - Gospel Oak : after Arkley Rd	1			Yes	No	No	No	Yes	No	No	No
Birmingham - Shard End : on Timberley Lane	1			Yes	No	No	No	Yes	No	No	No
Birmingham - Shard End : adj Timberley Lane	1			Yes	No	No	No	Yes	No	No	No
Solihull - Kingshurst : adj Gilwell Road	7				Yes	Yes	Yes	Yes	Yes	Yes	Yes
Lyndon End : before Coventry Rd	,	_	0		No	No	No	No	No	No	No
Solihull - Lyndon : adj Shalford Rd	3		2	Yes	No	Yes	No	Yes	No	No	No
Solihull - Lyndon : before Shalford Rd	2		2		No	Yes	No	Yes	No	No	No
Birmingham - Acock's Green : before Lincoln Rd N	3				No	Yes	No	Yes	No	No	No
Lyndon End : adj Gotham Rd	2		2		No	Yes	No	Yes	No	No	No
Lyndon End : opp Gotham Rd	3		2	Yes	No	Yes	No	Yes	No	No	No
Birmingham - Shard End : opp Hurst Lane	9		7	Yes	Yes	Yes	Yes	Yes	Yes	Yes	Yes
Solihull - Kingshurst : opp Gilwell Road	7			Yes	Yes	Yes	Yes	Yes	Yes	Yes	Yes
Birmingham - Shard End : adj Hawcroft Grove	1			Yes	No	No	No	Yes	No	No	No
Birmingham - Shard End : opp Hawcroft Grove	1			Yes	No	No	No	Yes	No	No	No
Birmingham - Stockfield : adj Aldershaw Rd	2		2		No	Yes	No	Yes	No	No	No
Lyndon End : before Wichnor Rd	2		2		No	Yes	No	Yes	No	No	No
Lyndon End : Wichnor Rd,	2		2	Yes	No	Yes	No	Yes	No	No	No
Birmingham - Stockfield : opp Measham Grove	2		2		No	Yes	No	Yes	No	No	No
Birmingham - Stockfield : adj Measham Grove	2		2	Yes	No	Yes	No	Yes	No	No	No
Solihull - Lyndon : opp Chapelfields Junior Scho	2				No	Yes	No	Yes	No	No	No
Solihull - Lyndon : adj Chapelfields Junior Scho	3				No	Yes	No	Yes	No	No	No
Lyndon End : Gilbertstone Ave, NE-bound	2		2		No	Yes	No	Yes	No	No	No
Birmingham - Stockfield : opp Aldershaw Rd	2	. 0		Yes	No	Yes	No	Yes	No	No	No
Birmingham - Stockfield : adj Cambridge Way	2	. 0	2	Yes	No	Yes	No	Yes	No	No	No
Birmingham - Stockfield : opp Cambridge Way	2	. 0	2	Yes	No	Yes	No	Yes	No	No	No
Lyndon End : Gilbertstone Ave, SW-bound	2	. 0	2	Yes	No	Yes	No	Yes	No	No	No
Solihull - Kineton Green : after Brook Lane	0	0	0	Yes	No	No	No	No	No	No	No
Solihull - Kineton Green : after Broom Hall Cres	0) 0	0	Yes	No	No	No	No	No	No	No
Solihull - Kineton Green : before Broom Hall Cre	0) 0	0	Yes	No	No	No	No	No	No	No
Solihull - Kineton Green : after Leysdown Rd	0	0	0	Yes	No	No	No	No	No	No	No
Birmingham - Fox Hollies : after Fox Hollies Par	6	5 2		Yes	Yes	Yes	Yes	Yes	Yes	Yes	Yes
Solihull - Kineton Green : before Leysdown Rd	0	0	0	Yes	No	No	No	No	No	No	No
Birmingham - Gospel Oak : before Nailstone Cresc	6		4	Yes	Yes	Yes	Yes	Yes	Yes	Yes	Yes
Birmingham - Gospel Oak : after Nailstone Cresce	6	5 2	5	Yes	Yes	Yes	Yes	Yes	Yes	Yes	Yes
Solihull - Earlswood : Adj Malthouse Lane	0				No	No	No	No	No	No	No
Solihull - Hockley Heath : Opp Sadlerswell Lane	0	0	0	Yes	No	No	No	No	No	No	No
Baddesley Clinton : Adj Warwick Road	0	0	0	Yes	No	No	No	No	No	No	No

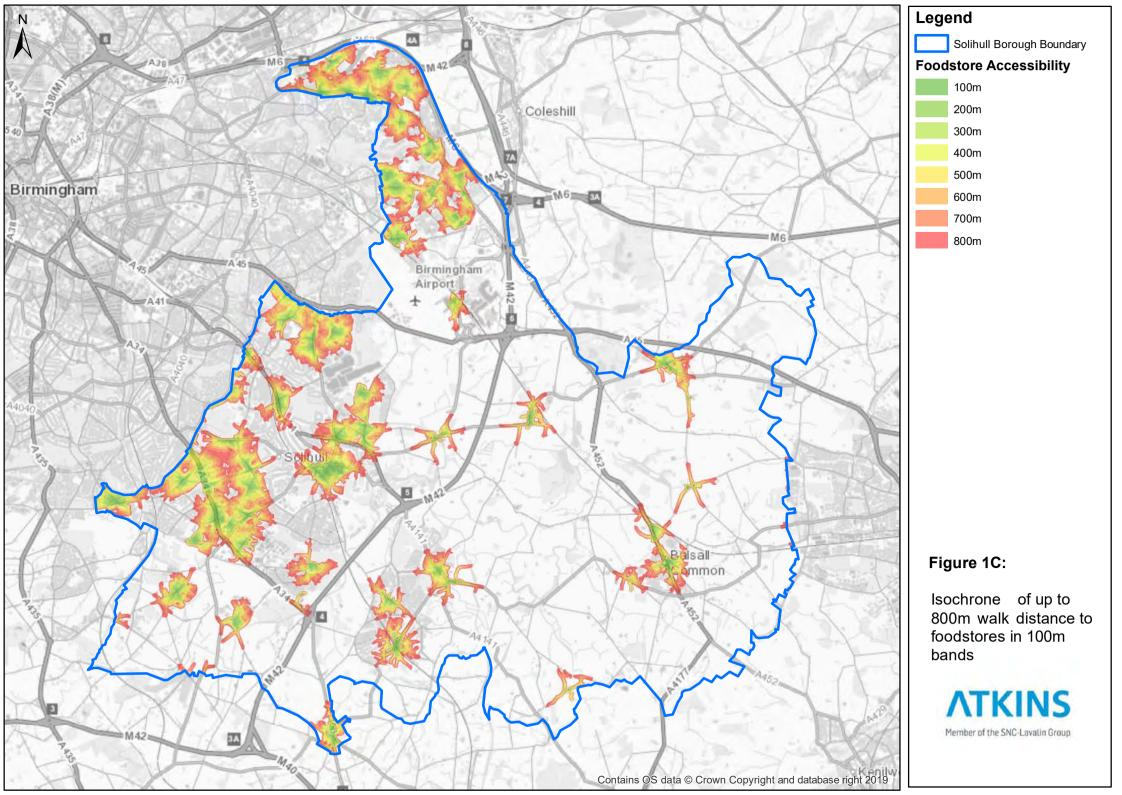


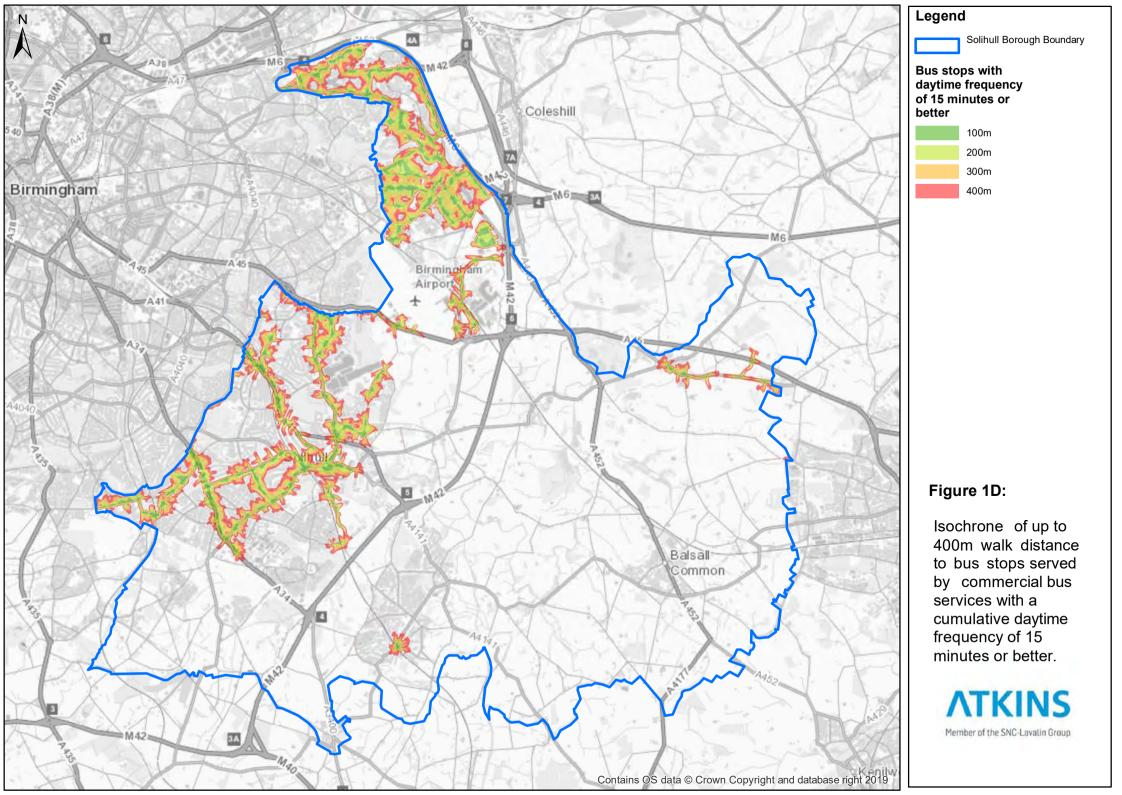


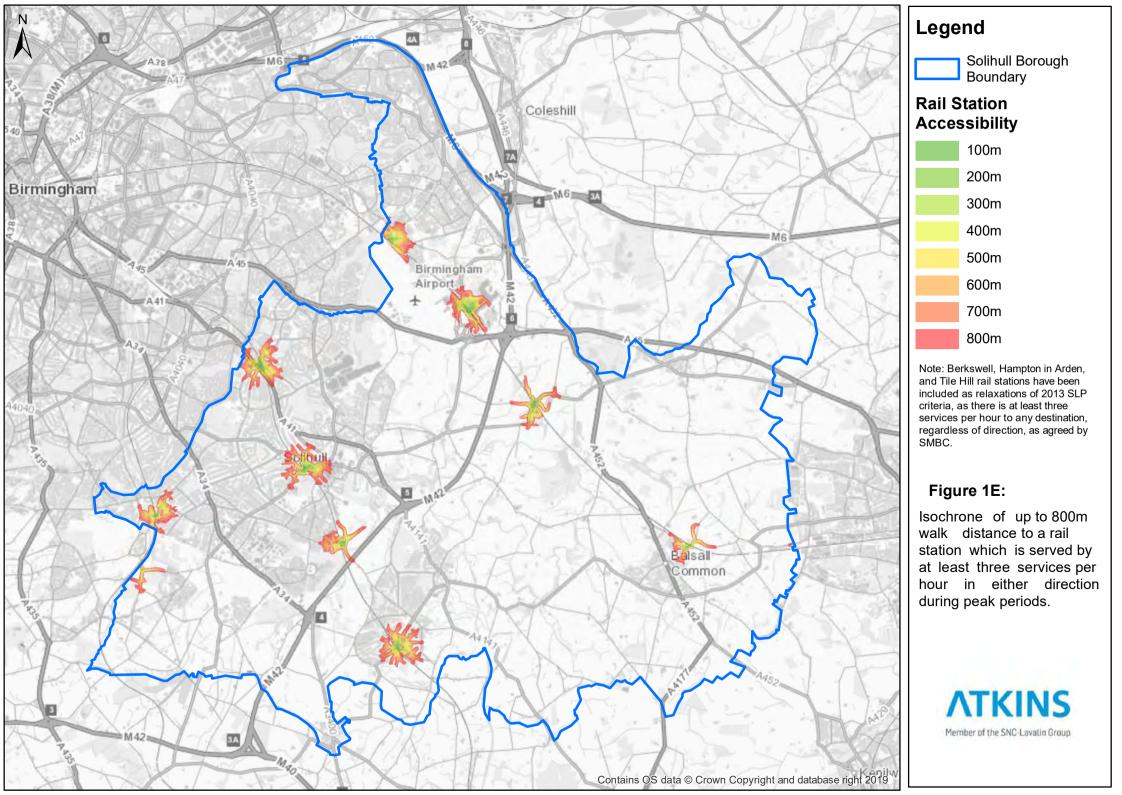
Appendix B. 2013 SLP Map Outputs

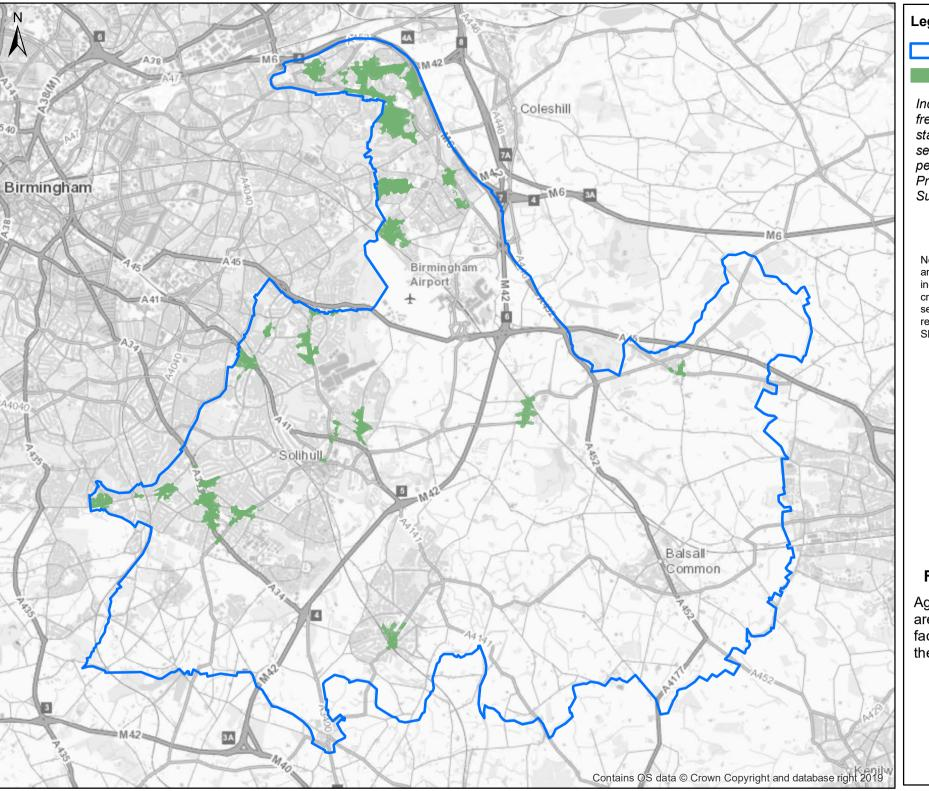






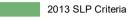






Legend

Solihull Borough Boundary



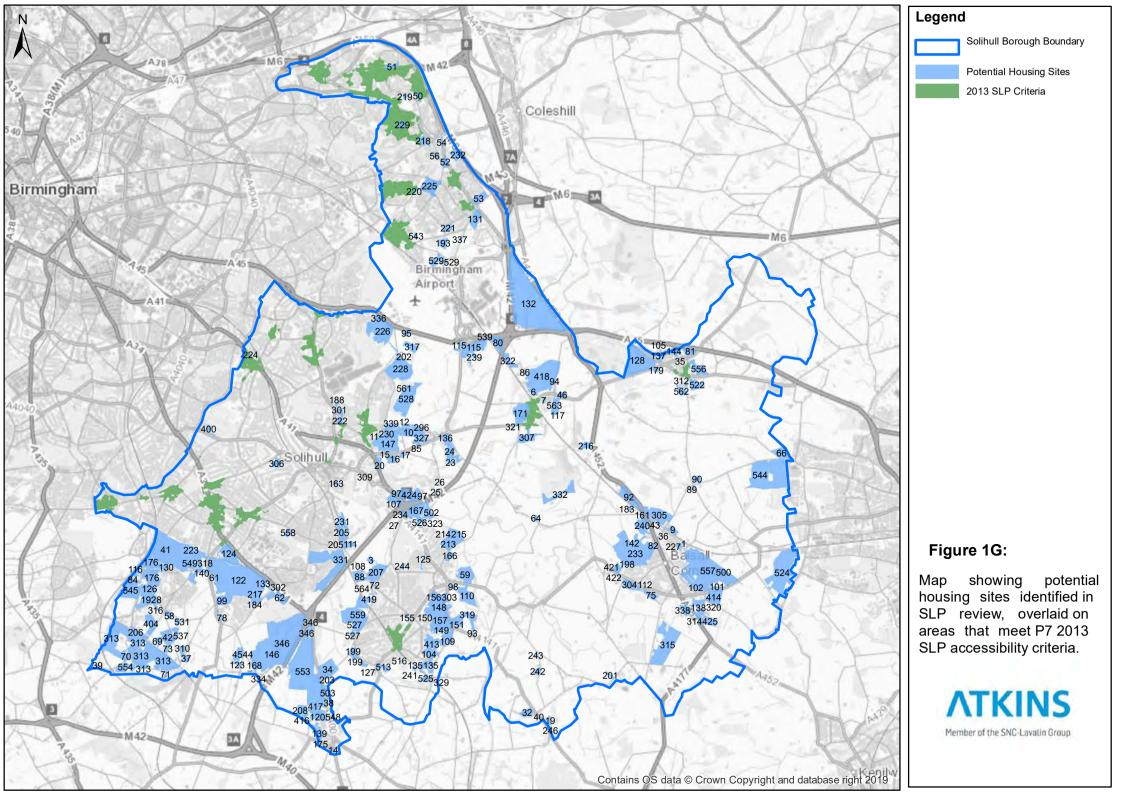
Includes: 15 min daytime bus frequency (400m) or railway station with at least three services per hour during peak periods, food store, Primary School and GP Surgery (800m)

Note: Berkswell, Hampton in Arden, and Tile Hill rail stations have been included as relaxations of 2013 SLP criteria, as there is at least three services per hour to any destination, regardless of direction, as agreed by SMBC.

Figure 1F:

Aggregate isochrone of all areas meeting all local facility, bus or rail criteria in the 2013 SLP.

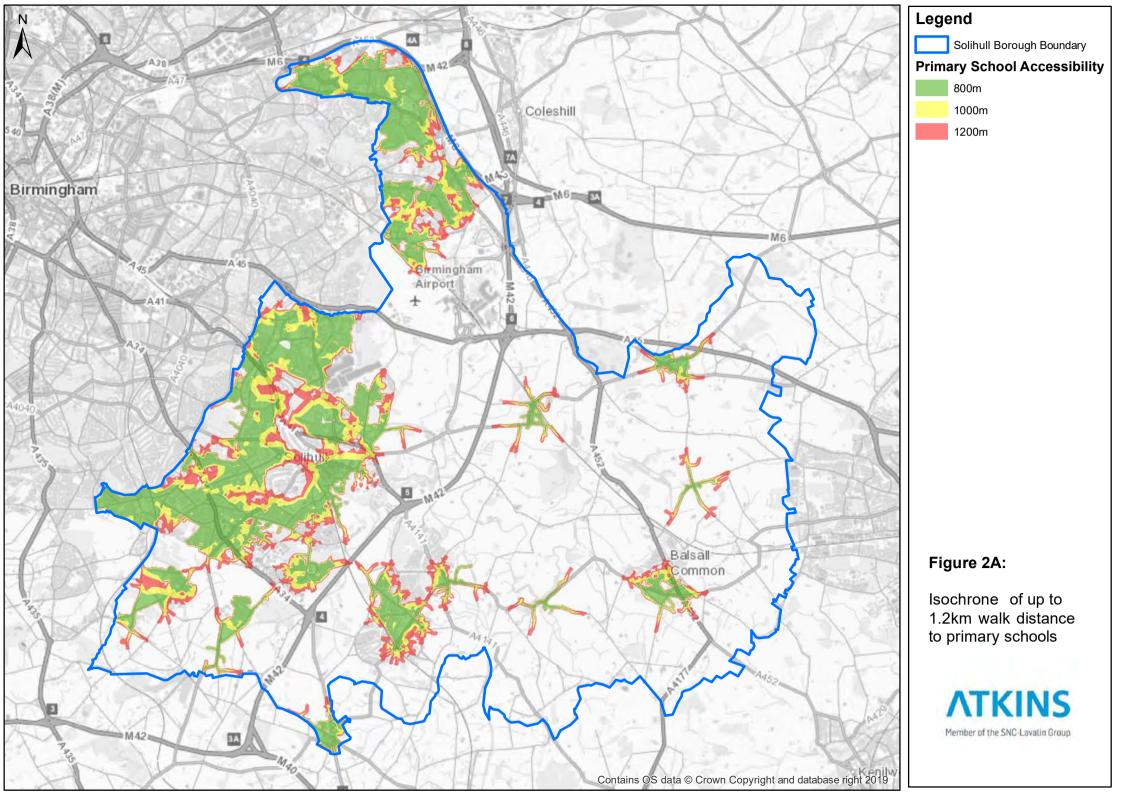


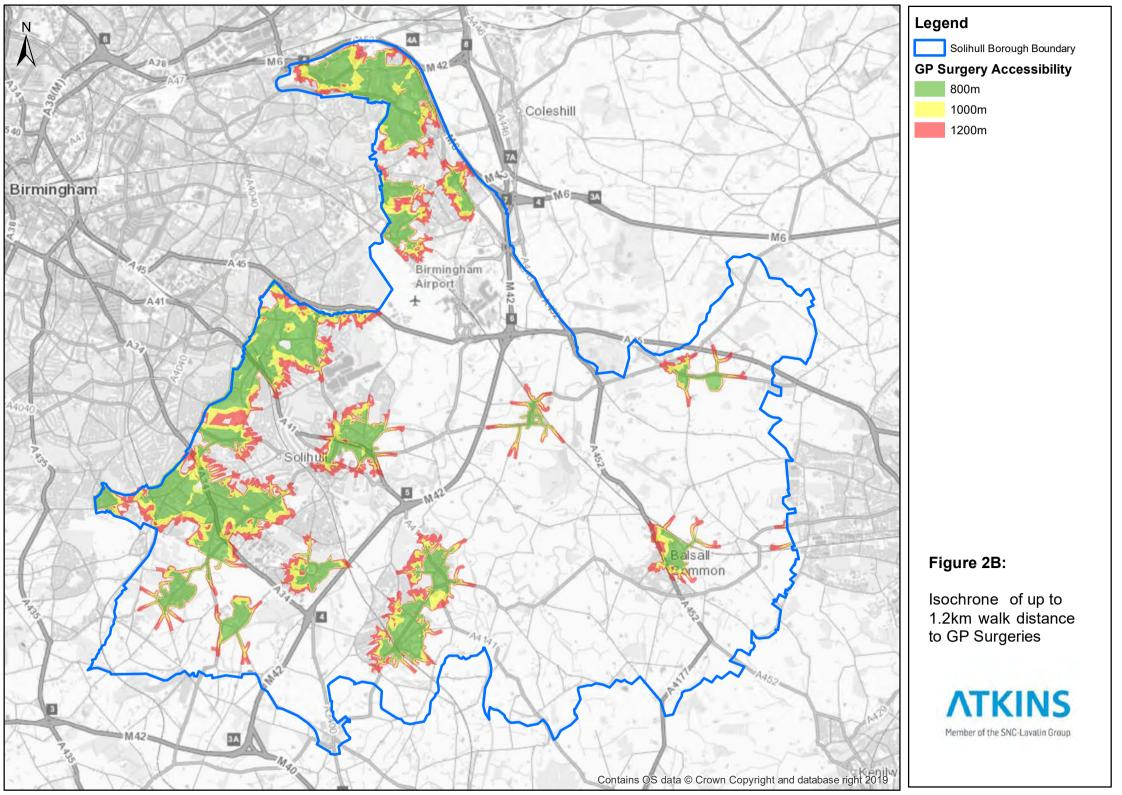


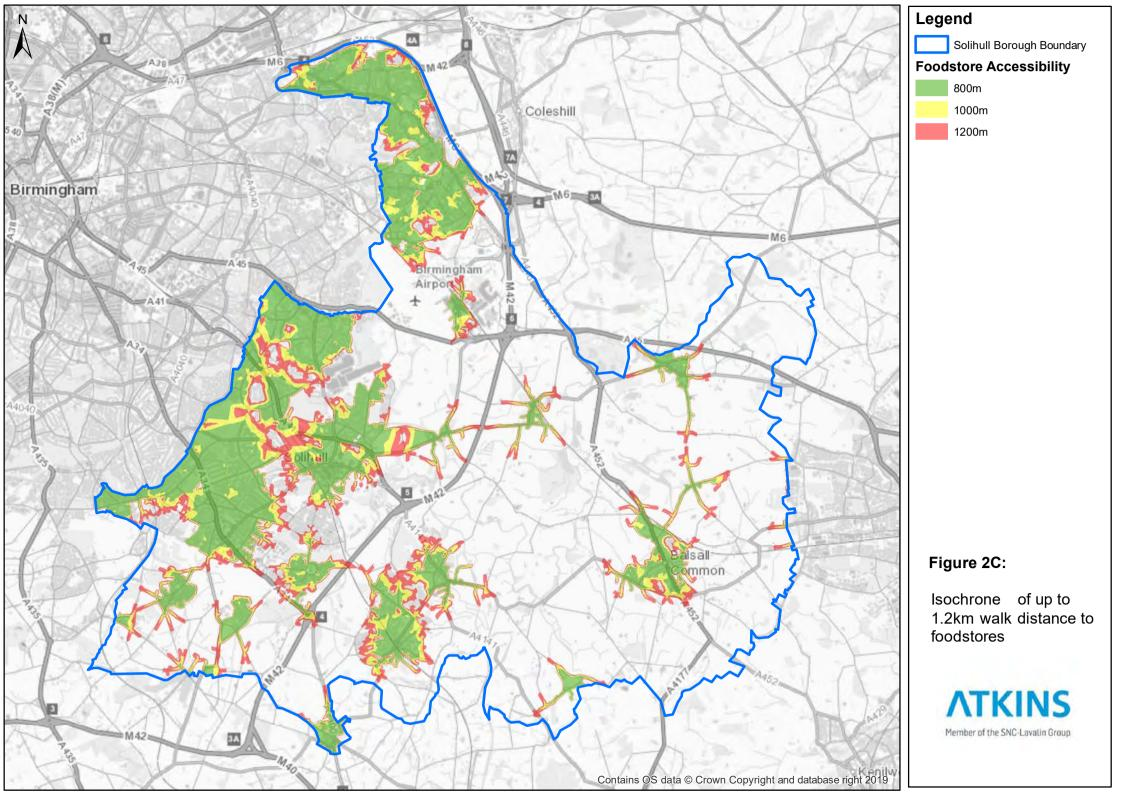


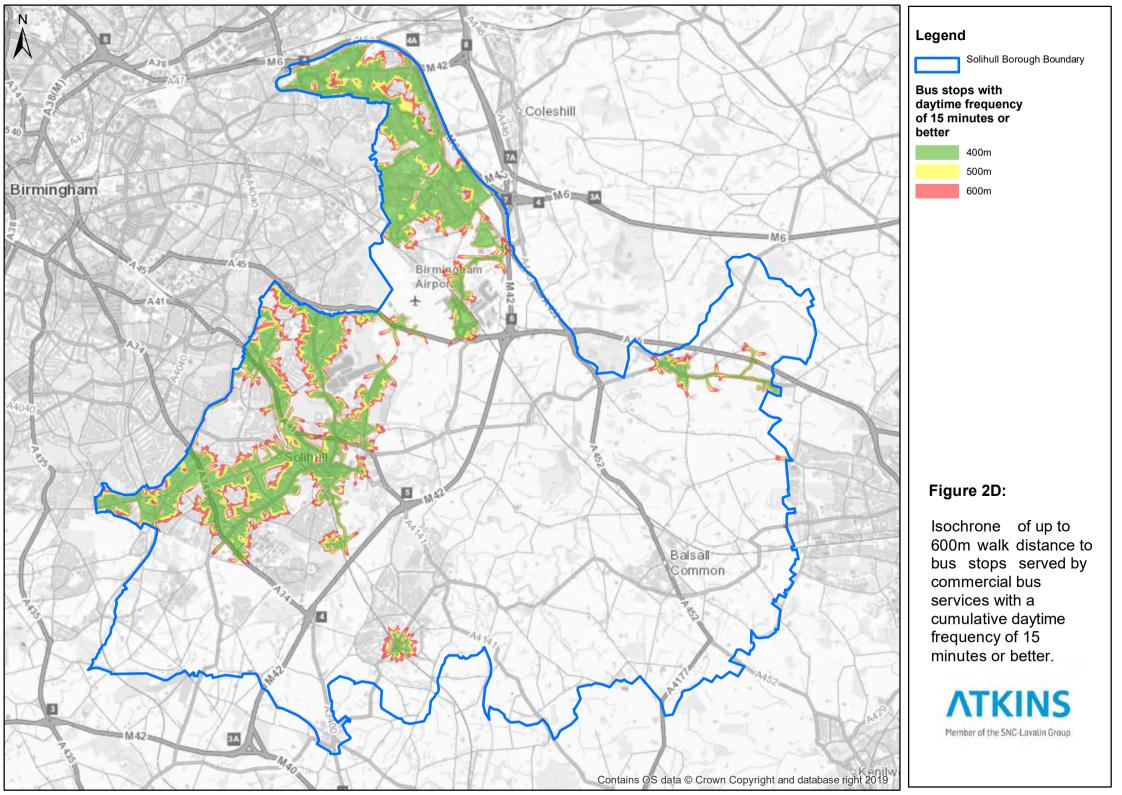


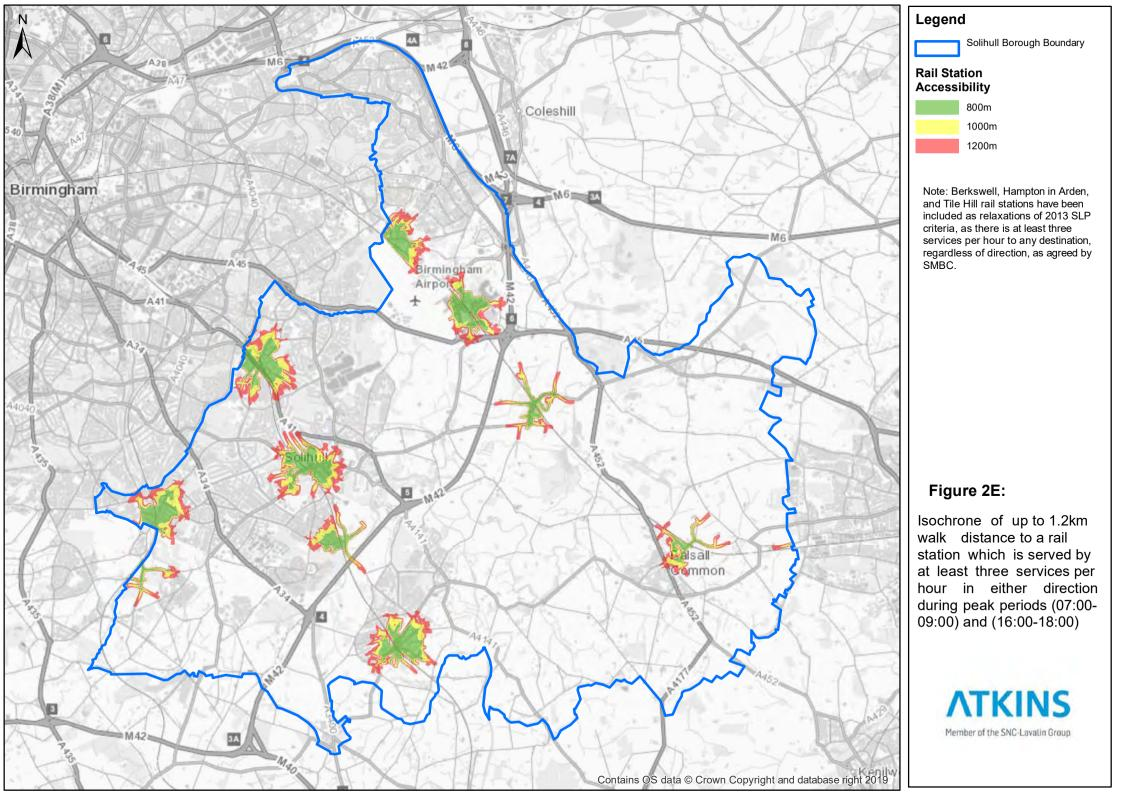
Appendix C. Relaxation Map Outputs

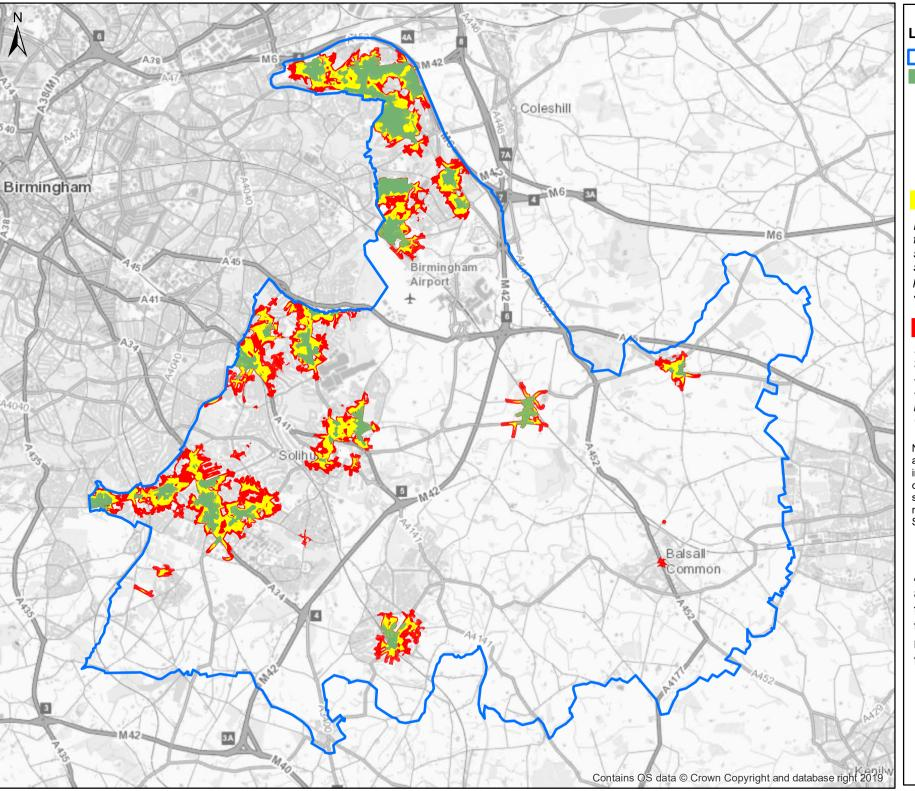












Legend



Solihull Borough Boundary



2013 SLP Criteria

Includes: 15 min davtime bus frequency (400m) or railway station with at least three services per hour during peak periods, food store, Primary School and GP Surgery (800m)



Relaxation 1

Includes: 15 min davtime bus frequency (500m) or railway station with at least three services per hour during peak periods, food store, Primary School and GP Surgery (1000m)



Relaxation 2

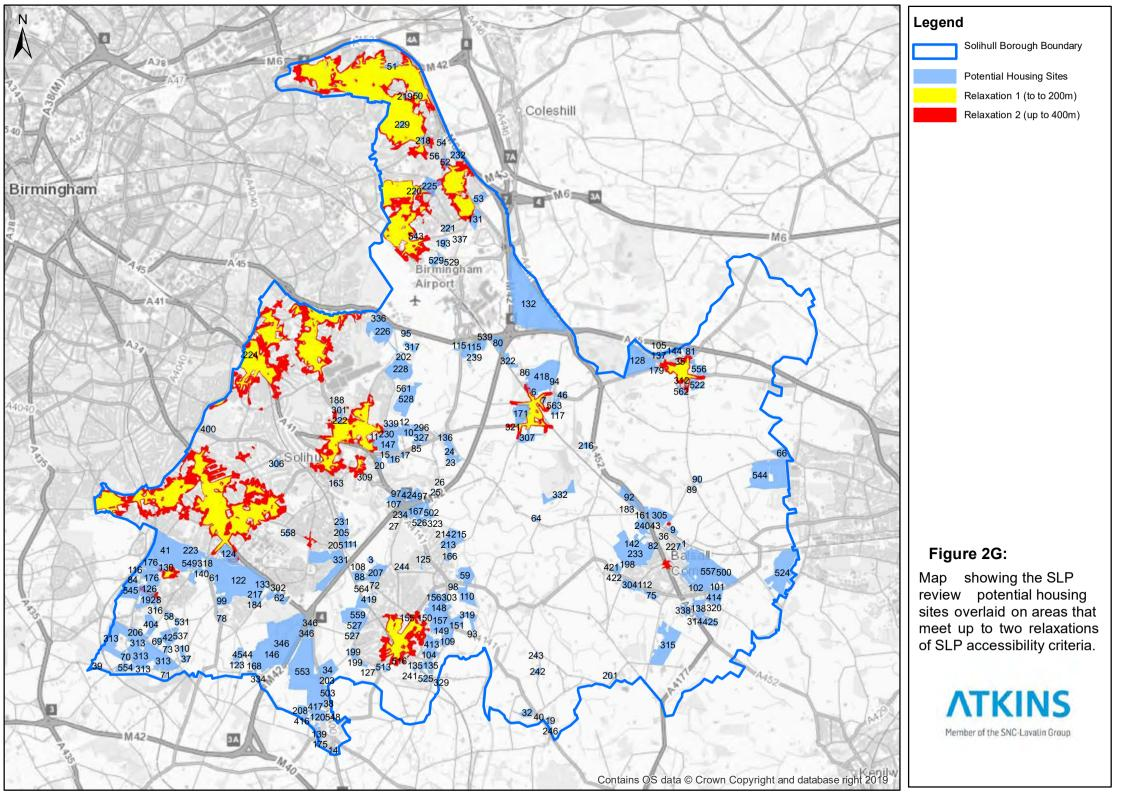
Includes: 15 min daytime bus frequency (600m) or railway station with at least three services per hour during peak periods, food store, Primary School and GP Surgery (1200m)

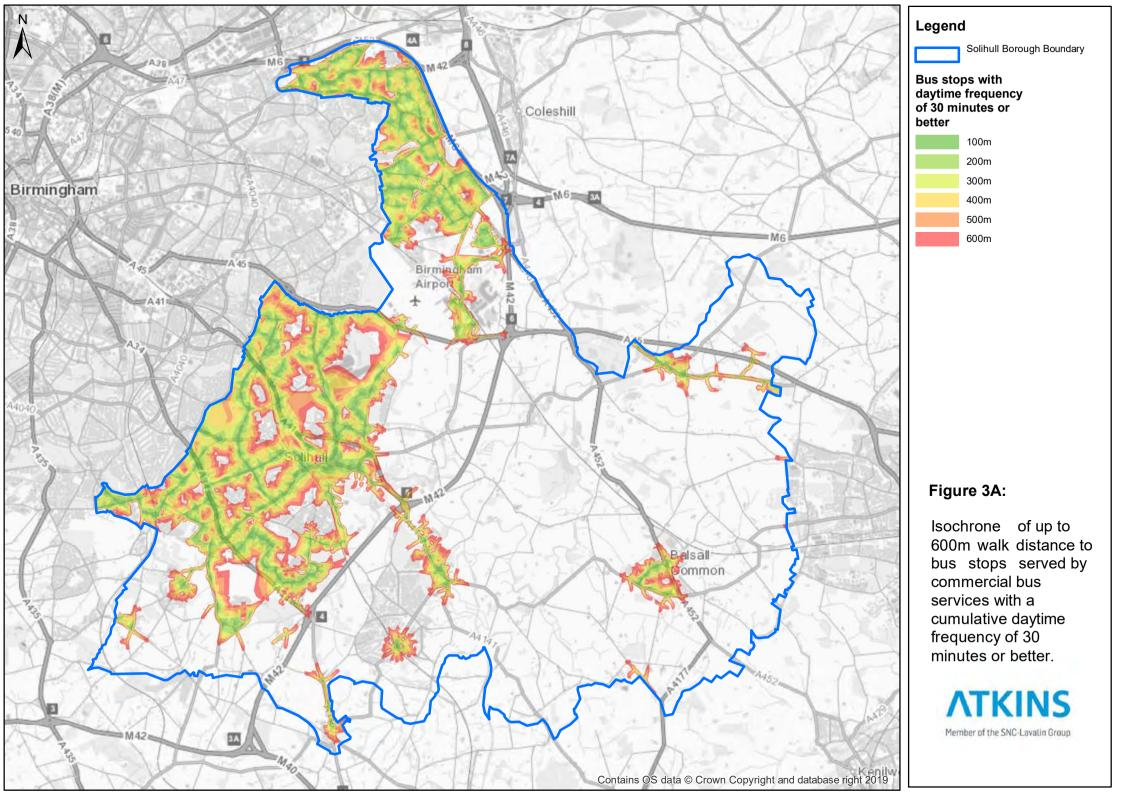
Note: Berkswell, Hampton in Arden, and Tile Hill rail stations have been included as relaxations of 2013 SLP criteria, as there is at least three services per hour to any destination, regardless of direction, as agreed by SMBC.

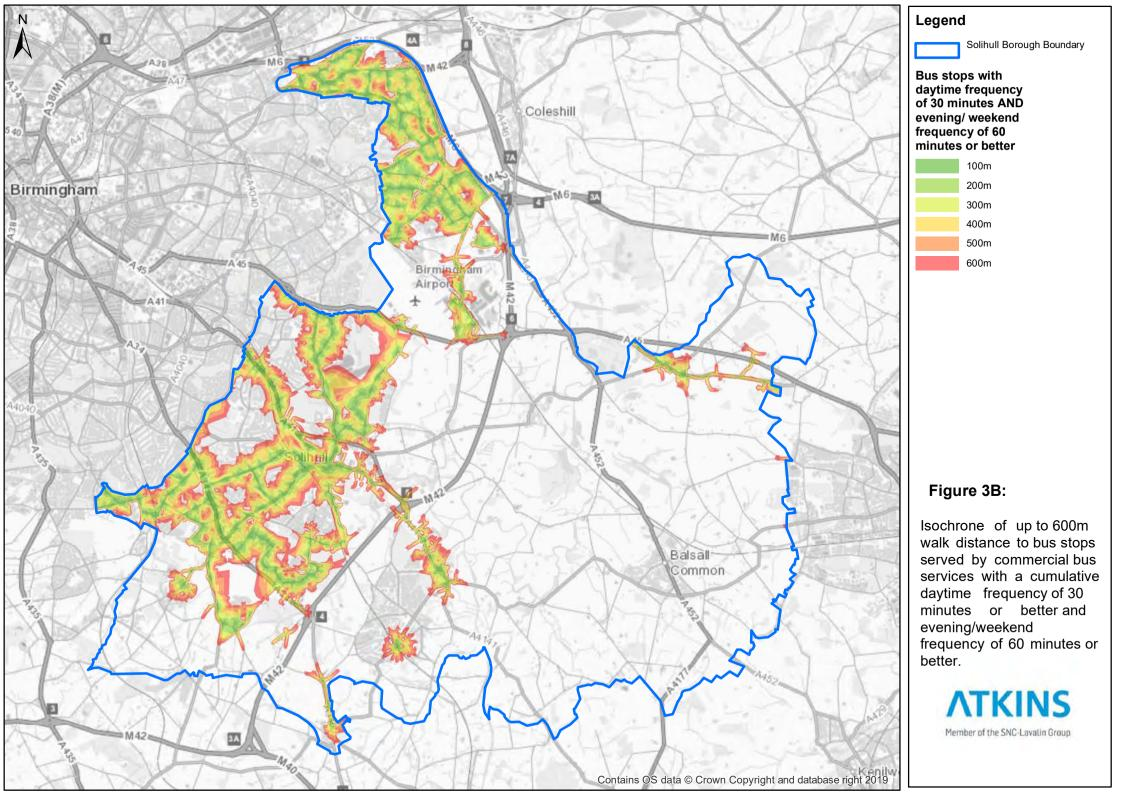
Figure 2F:

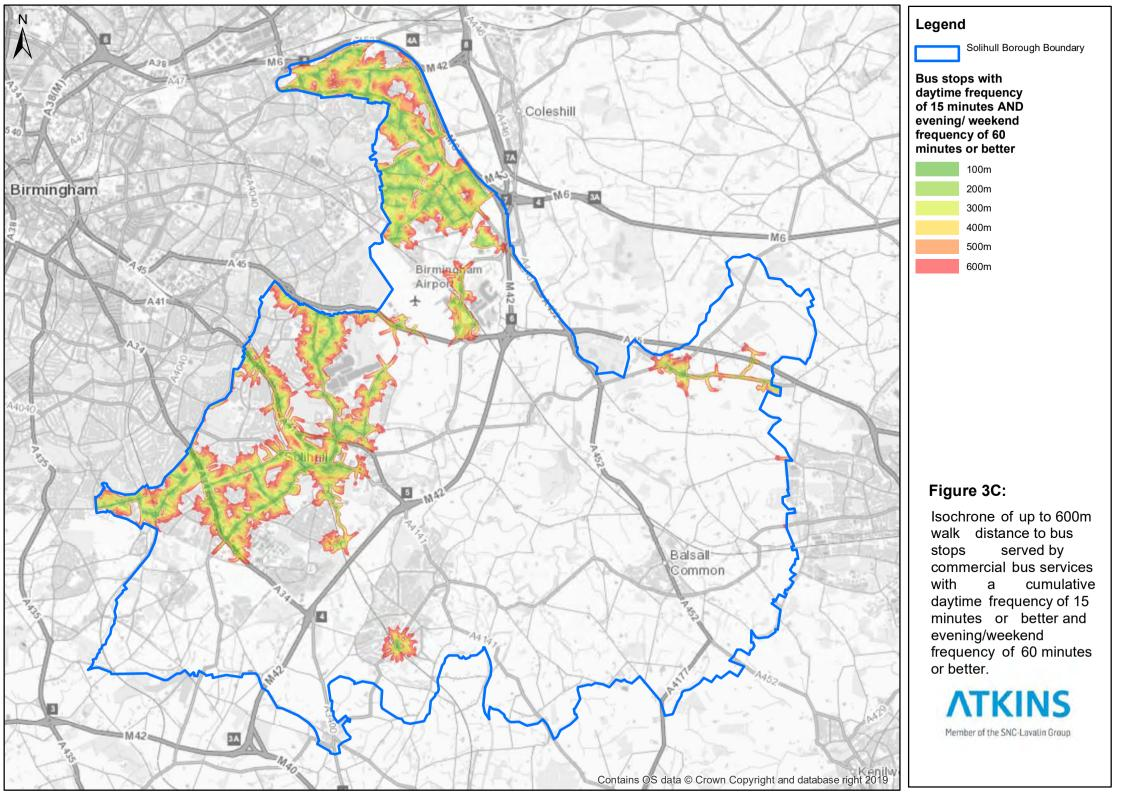
Aggregate isochrone of all areas meeting all local facility, bus or rail criteria in the 2013 SLP (including a relaxation of up to 400m for facilities).

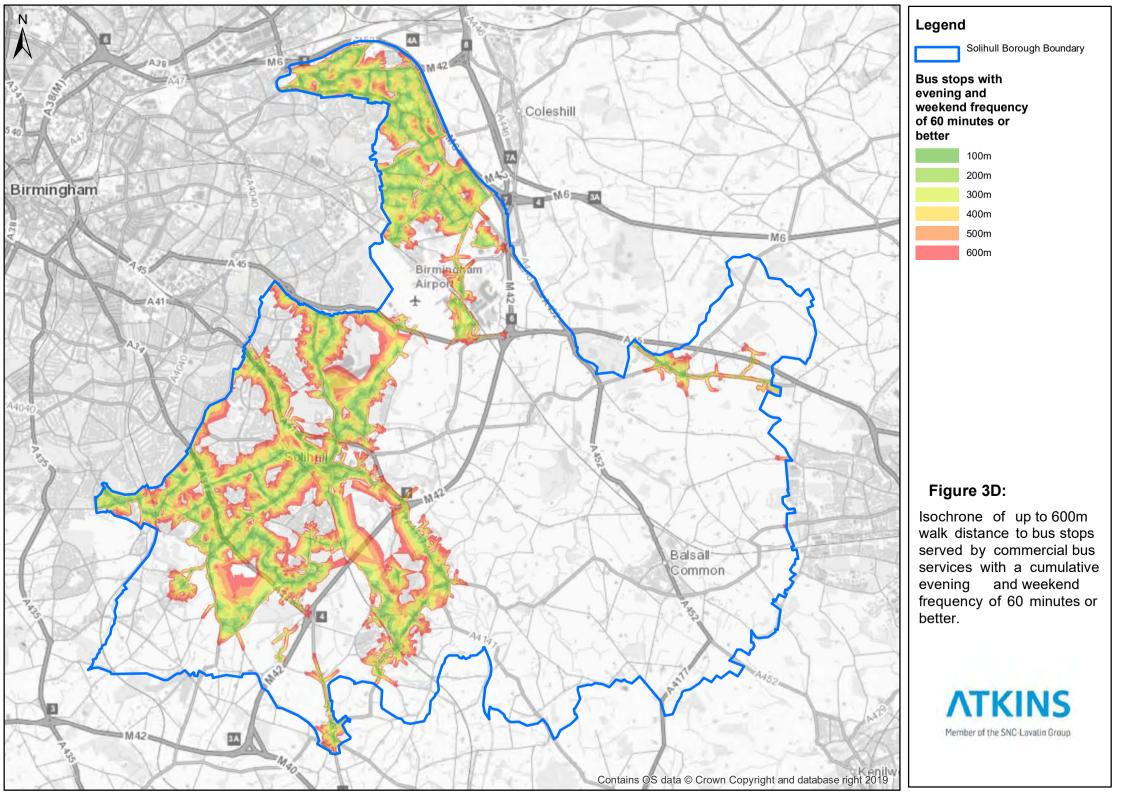


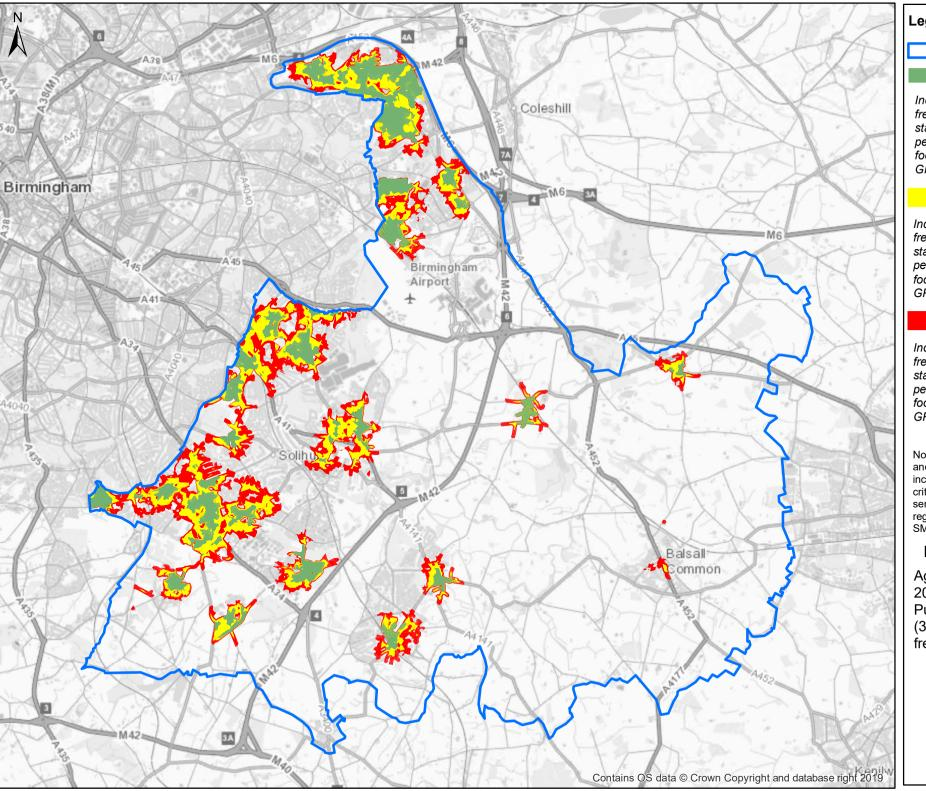












Leaend

Solihull Borough Boundary



2013 SLP Criteria

Includes: 30 min daytime bus frequency (400m) or railway station with at least three services per hour during peak periods, food store, Primary School and GP Surgery (800m)



Relaxation 1

Includes: 30 min davtime bus frequency (500m) or railway station with at least three services per hour during peak periods, food store, Primary School and GP Surgery (1000m)



Relaxation 2

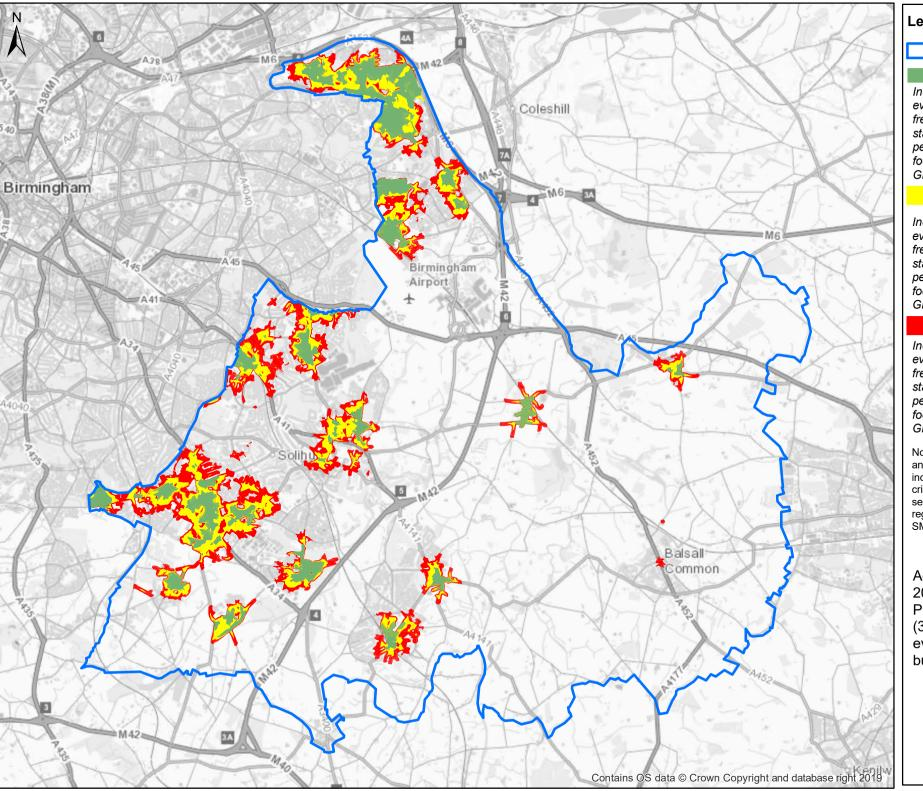
Includes: 30 min daytime bus frequency (600m) or railway station with at least three services per hour during peak periods, food store, Primary School and GP Surgery (1200m)

Note: Berkswell, Hampton in Arden, and Tile Hill rail stations have been included as relaxations of 2013 SLP criteria. as there is at least three services per hour to any destination, regardless of direction, as agreed by SMBC.

Figure 4A:

isochrone of Aggregate 2013 SLP and Additional Public Transport Criteria (30 minute daytime bus frequency)





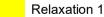
Legend

Solihull Borough Boundary



2013 SLP Criteria

Includes: 30 min daytime and evening/weekend 60 min bus frequency (400m) or railway station with at least three services per hour during peak periods, food store, Primary School and GP Surgery (800m)



Includes: 30 min daytime and evening/weekend 60 min bus frequency (500m) or railway station with at least three services per hour during peak periods, food store, Primary School and GP Surgery (1000m)

Relaxation 2

Includes: 30 min daytime and evening/weekend 60 min bus frequency (600m) or railway station with at least three services per hour during peak periods, food store, Primary School and GP Surgery (1200m)

Note: Berkswell, Hampton in Arden, and Tile Hill rail stations have been included as relaxations of 2013 SLP criteria, as there is at least three services per hour to any destination, regardless of direction, as agreed by SMBC.

Figure 4B:

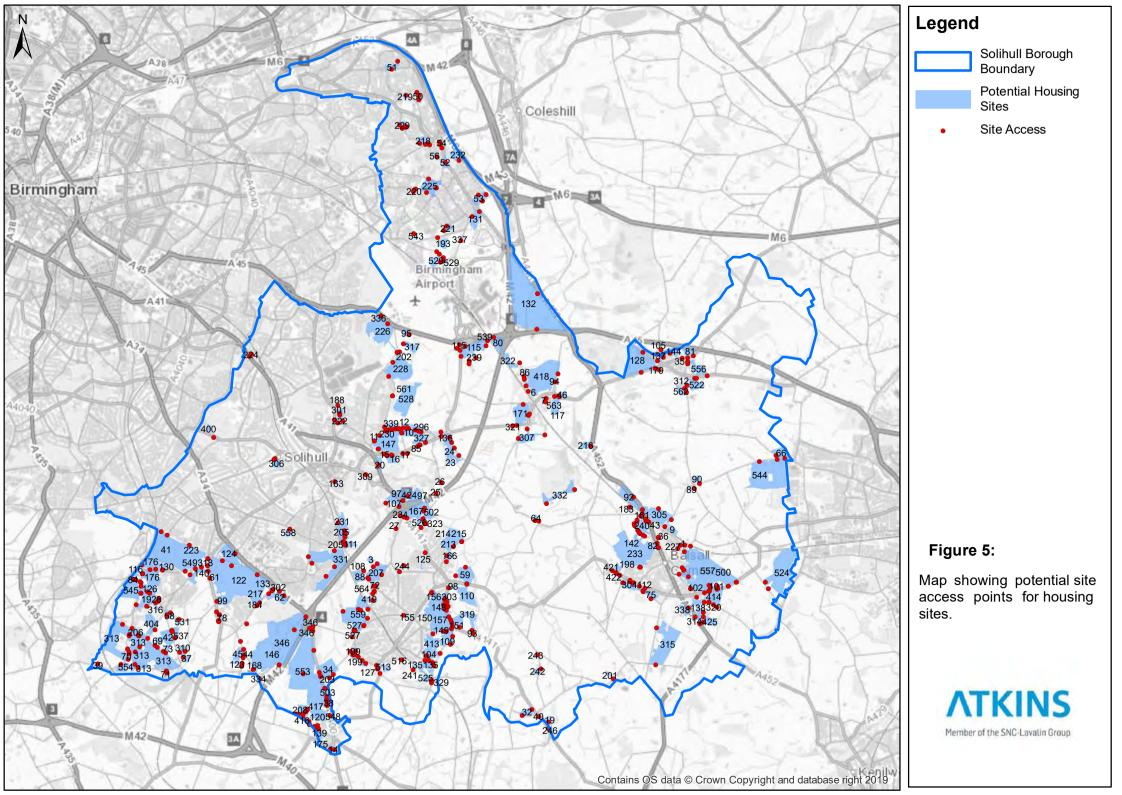
Aggregate Isochrone of 2013 SLP and Additional Public Transport Criteria (30 min daytime and evening/ weekend 60 min bus frequency)







Appendix D. Points of Access Map







Appendix E. Accessibility Summary Spreadsheet

		Accessibil	lity to Local Fa	cilities	Accessibility	to Public Transport	Suitability of Walking and Cycling Routes		
Site Reference	Site Name	Primary School	Food Store	GP Surgery	Bus	Rail	Footway along site frontage	Total Score	Comments
50	Land at Arran Way	100	100	100	100	10	Footway provision along site frontage	400	
51	Jenson House, Auckland Hall & Kingfisher PH	100	100	100	100	5	Footway provision along site frontage	400	
52	Chester Rd/Moorend Ave Roundabout	100	100	100	100	30	Footway provision along site frontage	400	
98	Land to the rear of 1761 Warwick Road	100	100	100	100	35	Footway provision along site frontage	400	
124	The Former TRW Site	100	100	100	100	30	Footway provision along site frontage	400	Proposals for this site to be mixed use with retail, employment and leisure use alongside housing development.
171	Hampton Manor	100	100	100	25	100	No footway provided along all of site frontage	400	
187	Land to the east of Leys Lane	100	100	100	100	10	Footway provision along site frontage	400	
218	Endeavour House, including Pavilions Sports Club and Allotments	100	100	100	100	20	Footway provision along site frontage	400	
220	Chapelhouse Depot, including Conservative Club and former Boys Club	100	100	100	100	45	Footway provision along site frontage	400	
224	Brookvale	100	100	100	100	100	Footway provision along site frontage	400	Proposal for a retail outlet and community facility on this site
229	Kingshurst Village Centre	100	100	100	100	15	Footway provision along site frontage	400	Mixed use site does not specify if this includes residential, included anyway
307	Land Eastcote Road / Bellemere Road	100	100	100	20	100	No footway provision along site frontage	400	
331	Widney Manor golf club	100	100	100	45	100	Footway provision along site frontage	400	
556	Land North of Main Road	100	100	100	100	5	Footway along site frontage	400	
543	Land to the rear of 74-108 Colehill Road	100	100	100	80	100	Footway along site frontage	400	
55	Bacons End Centre	100	100	80	100	20	Footway provision along site frontage	380	
173	Winterton Farm/Land to the north of Blythe Valley Park	100	100	100	80	10	No footway provision along site frontage	380	
186	Land to the east of Leys Lane	100	100	80	100	10	Footway provision along site frontage	380	
222	Moat Lane Depot and Vulcan House Industrial Estate	100	100	80	100	45	Footway provision along site frontage	380	
225	Chelmsley Wood Town Centre (ongoing regeneration masterplan including redevelopment of old library site)	100	100	80	100	40	Footway provision along site frontage	380	Mixed use site does not specify if this includes residential, included anyway
312	Meriden Hall Mobile Home Park site 2	80	100	100	100	10	No footway provision along site frontage	380	
522	Land SE of Meriden	80	100	100	100	5	Footway along site frontage	380	
6	Land at Old Station Road, Hampton in Arden	100	80	80	20	100	No footway provision along site frontage	360	
59	Golden End Farms	100	100	80	80	35	Footway provision along site frontage	360	
131	Birmingham Business Park, land adj to Coleshill Heath Road	100	100	60	100	35	No footway provided along all of site frontage	360	
156	Arden Academy	80	100	100	80	45	Footway provision along site frontage	360	

		Accessibi	lity to Local Fa	cilities	Accessibility	to Public Transport	Suitability of Walking and Cycling Routes		
Site Reference	Site Name	Primary School	Food Store	GP Surgery	Bus	Rail	Footway along site frontage	Total Score	Comments
157	Land to the east of Knowle forming part of the Arden Triangle	80	100	100	80	50	No footway provided along all of site frontage	360	Based on housing assumption this site would have a suitable population for a Primary School, Doctors Surgery and corner shop.
163	The former rectory and glebe land	100	100	60	100	60	Footway provision along site frontage	360	
166	Land north and south of Hampton Road, Knowle	60	100	100	100	30	No footway provision along site frontage	360	
192	Jordan Farm	100	80	80	30	100	No footway provided along all of site frontage	360	
241	-	60	100	100	40	100	No footway provision along site frontage	360	
303	Stripes Hill Farm	80	100	80	100	40	Footway provision along site frontage	360	
321	The Limes Solihull Road HIA	100	100	100	20	60	Footway provision along site frontage	360	
330	Land western side Darley Green Road	60	100	100	60	100	Footway provision along site frontage	360	
516	Land off Arden Drive	60	100	100	60	100	No footway provision along site frontage	360	
557	Barratts Farm - new sub	60	100	100	20	100	No footway provision along site frontage	360	
8	103 Birchy Leasowes Lane	100	100	100	30	50	No footway provided along all of site frontage	350	
119	Land at Birmingham Road, Meriden	100	100	50	100	15	Footway provision along site frontage	350	
137	The Firs	100	100	50	100	15	No footway provision along site frontage	350	
155	St George and St Teresa RC Primary School	100	100	100	40	50	Footway provision along site frontage	350	
179	Hampton Lane, Meriden	100	100	50	100	20	Footway provision along site frontage	350	
219	Land at Buckingham Road	100	100	100	50	10	Footway provision along site frontage	350	
223	Land at Tanworth Lane, Sans Souci, Land at Woodloes Road, and Land at Baxters Green	100	100	100	50	40	Footway provision along site frontage	350	
316	Land Fronting Dickens Heath Road & Cleobury Lane	100	100	100	30	50	No footway provision along site frontage	350	
140	Land at Dickens Heath Road	100	100	100	45	45	No footway provided along all of site frontage	345	
35	Green Meads	100	100	80	60	15	Footway provision along site frontage	340	
110	Land to rear of 114 Kenilworth Road	100	100	80	60	30	No footway provision along site frontage	340	
125	Land at Wychwood Roundabout	40	100	100	100	25	Footway provision along site frontage	340	
126	Land to north of Birchy Leasowes Lane, Dickens Heath	80	80	80	30	100	No footway provision along site frontage	340	
147	Land at Hampton Lane, Solihull	80	100	100	60	35	No footway provided along all of site frontage	340	
230	Land at Lugtrout Lane	80	100	100	60	15	No footway provided along all of site frontage	340	
311	Meriden Hall Mobile Home Park site 1	60	100	100	80	10	Footway provision along site frontage	340	
4	Land to the rear of houses in Tamworth Lane	80	100	100	50	20	Footway provision along site frontage	330	

		Accessibil	ity to Local Fa	cilities	Accessibility	to Public Transport	Suitability of Walking and Cycling Routes		
Site Reference	Site Name	Primary School	Food Store	GP Surgery	Bus	Rail	Footway along site frontage	Total Score	Comments
15	Former Pinfold Nursery (inc 67 Hampton Lane)	80	100	100	50	35	Footway provision along site frontage	330	
78	land to rear 575a to 587 tanworth lane and 587 to 597 Tanworth Lane (Site 2)	80	100	100	50	20	Footway provision along site frontage	330	
105	Land on Maxstoke Lane, Meriden	100	100	50	80	15	No footway provision along site frontage	330	
235	Land at Tanworth Lane	80	100	100	50	20	Footway provision along site frontage	330	
309	804 Warwick Road	100	80	50	100	45	Footway provision along site frontage	330	
345	CFS1004 extension, Tanworth Lane	80	100	100	50	20	Footway provision along site frontage	330	
501	Land to the north Lugtrout Lane	100	100	80	50	15	No footway provision along site frontage	330	
58	Land at Cleobury Lane, Dickens Heath	80	100	100	30	45	No footway provision along site frontage	325	
227	Land at Hallmeadow Road	25	100	100	25	100	Footway provision along site frontage	325	Mixed use site does not specify if this includes residential, included anyway
245	-	100	100	25	100	60	Footway provision along site frontage	325	
306	Land at Sharmans Cross Road and Arden Tennis Club	100	100	25	100	60	Footway provision along site frontage	325	
549	Land at Three Maypoles	80	100	100	45	40	Footway along site frontage	325	
41	Land at Whitlocks End Farm	60	100	60	50	100	Footway provision along site frontage	320	Based on housing assumption this site would have a suitable population for a Primary School, Doctors Surgery and corner shop.
56	Lambeth Close & Centurion PH	60	100	60	100	30	Footway provision along site frontage	320	
130	Land at Tythe Barn Lane	100	60	60	30	100	No footway provision along site frontage	320	
144	Land at Fillongley Road, Meriden	100	100	60	60	15	Footway provision along site frontage	320	
232	Simon Digby Campus	80	100	80	60	20	Footway provision along site frontage	320	
301	Vulcan Industrial Estate	80	80	60	100	40	No footway provision along site frontage	320	
530	Revised site 197 Berkswell Road	60	100	80	80	5	No footway provision along site frontage	320	
533	Land adj. 237 Tythe Barn Lane	100	60	60	35	100	Footway along site frontage	320	
562	Land at Berkswell Road, Meriden	60	100	80	80	5	No footway provision along site frontage	320	
11	Land adjoining SE side of Damson Parkway	60	100	100	50	35	No footway provision along site frontage	310	
54	Clopton Crescent Depot & British Legion Club	60	100	50	100	25	Footway provision along site frontage	310	

		Accessibil	lity to Local Fac	cilities	Accessibility	to Public Transport	Suitability of Walking and Cycling Routes		
Site Reference	Site Name	Primary School	Food Store	GP Surgery	Bus	Rail	Footway along site frontage	Total Score	Comments
81	Land at Fillongley Road, Meriden	100	100	60	50	10	Footway provision along site frontage	310	
188	Land at Rowood Drive and associated with Lode Heath School	80	80	50	100	40	Footway provision along site frontage	310	
400	Land at Moseley Cricket Club	60	100	100	45	30	Footway provision along site frontage	305	
513	Land east of Grange Road (1)	45	100	80	50	80	Footway along site frontage	305	
1	Springhill	20	80	100	25	100	Footway provision along site frontage	300	
45	Field surrounding lodge paddocks	50	100	100	50	10	No footway provision along site frontage	300	If retail provision is provided on site 123, this site would be less than 800m from a retail unit.
148	Lansdowne	80	100	60	60	40	No footway provided along all of site frontage	300	
418	Land off Old Station Road	80	60	60	25	100	No footway provision along site frontage	300	
545	Land at Tidbury Golf Club	100	50	50	35	100	Footway along site frontage	300	
221	Onward Club and Chelmsley Wood Town Council Offices	60	100	35	100	45	Footway provision along site frontage	295	
538	The Yew Tree	80	100	80	25	35	No footway provision along site frontage	295	
9	Land to rear Lavender Hall Farm	50	100	80	20	60	No footway provision along site frontage	290	
38	Stratford Road, Ashford Manor Farm, Hockley Heath	80	100	10	100	25	Footway provision along site frontage	290	
53	Bluebell Recreation Ground	50	80	60	100	25	No footway provided along all of site frontage	290	
57	Land adjoining 2102 Stratford Road	80	100	10	100	25	Footway provision along site frontage	290	
305	North of Balsall Common	80	100	60	20	50	Footway provision along site frontage	290	
405	Land adj. 237 Tythe Barn Lane	100	40	50	35	100	Footway provision along site frontage	290	
506	227 Lugtrout Lane	100	80	60	50	15	No footway provision along site frontage	290	
72	Land at Widney Road and Browns Lane	100	100	35	35	50	No footway provided along all of site frontage	285	
122	Dog Kennel Lane	80	60	100	45	35	No footway provided along all of site frontage	285	Based on housing assumption this site would have a suitable population for a Primary & Secondary School, Doctors Surgery, Public House, Corner Shop, local shopping centre, post office, community centre, and youth club.
176	Land to the west of Dickens Heath	100	40	45	40	100	No footway provided along all of site frontage	285	Based on housing assumption this site would have a suitable population for a corner shop facility
184	Rear of Cheswick Green Primary School	100	80	60	45	15	Footway provision along site frontage	285	
318	The Uplands 74 Dickens Heath Road	60	80	100	45	40	No footway provision along site frontage	285	

		Accessibil	lity to Local Fa	cilities	Accessibility	to Public Transport	Suitability of Walking and Cycling Routes		
Site Reference	Site Name	Primary School	Food Store	GP Surgery	Bus	Rail	Footway along site frontage	Total Score	Comments
135	Land at Dorridge Road, Dorridge	40	80	80	50	80	No footway provided along all of site frontage	280	
181	All or part of 20 Browns Lane, Knowle	100	100	35	30	45	Footway provision along site frontage	280	
182	18 Browns Lane	100	100	35	30	45	Footway provision along site frontage	280	
413	Land at Oak Green, Dorridge	80	60	80	45	60	No footway provision along site frontage	280	
36	Land adjacent to Oakwood House	35	100	80	20	60	No footway provision along site frontage	275	
333	2 Lavender Hall Lane	35	100	80	20	60	Footway provision along site frontage	275	Based on housing assumption this site would have a suitable population for a Primary School, Doctors Surgery and corner shop.
213	Land North of Hampton Road (1)	35	80	100	50	25	No footway provision along site frontage	265	
217	Land at Creynolds Lane	100	60	60	45	15	Footway provision along site frontage	265	
563	Land off Meriden Road	60	60	45	10	100	No footway provision along site frontage	265	
20	Land adj to Solihull bypass, south of Hampton Lane	50	80	80	50	35	No footway provision along site frontage	260	
62	Land adjacent to Shirley Golf Course, Stratford Road	100	80	40	40	20	No footway provided along all of site frontage	260	
89	Village Farm, Berkswell	100	100	15	30	45	No footway provision along site frontage	260	
175	Land to the south of School Road, Hockley Heath	100	100	10	50	15	No footway provision along site frontage	260	
14	2440 Stratford Road and land adjacent	100	100	5	50	15	No footway provided along all of site frontage	255	
49	Land adjacent 84 School Road, Hockley Heath	100	100	5	50	15	Footway provision along site frontage	255	
88	Land at Widney Manor Road	100	80	25	35	50	No footway provision along site frontage	255	
90	Land at Coventry Road, Berkswell	100	100	15	30	40	No footway provision along site frontage	255	
134	114-118 Widney Manor Road	100	35	20	100	100	Footway provision along site frontage	255	
139	Land south of School Road, Hockley Heath	100	100	10	45	15	No footway provision along site frontage	255	
207	Land bounded by Brown's Lane, Smiths Lane & Widney Manor Rd	100	80	25	35	50	No footway provided along all of site frontage	255	Proposal for a school on this site
313	Fulford Hall Farm	100	80	30	25	45	No footway provision along site frontage	255	

		Accessibil	lity to Local Fa	cilities	Accessibility	to Public Transport	Suitability of Walking and Cycling Routes		
Site Reference	Site Name	Primary School	Food Store	GP Surgery	Bus	Rail	Footway along site frontage	Total Score	Comments
313	Fulford Hall Farm	100	80	30	25	45	No footway provision along site frontage	255	
313	Fulford Hall Farm	100	80	30	25	45	No footway provision along site frontage	255	
328	Land at and RO 84 ,86 & 90 School Road	100	100	5	50	15	Footway provision along site frontage	255	
410	147 Lugtrout Lane	50	80	80	45	30	Footway provision along site frontage	255	
518	Nevin 136 Dorridge Road	35	60	80	50	80	No footway provision along site frontage	255	
142	Grange Farm, Balsall Common	40	100	60	20	50	No footway provided along all of site frontage	250	Based on housing assumption this site would have a suitable population for a Primary School, Doctors Surgery and corner shop.
143	Lugtrout Lane	45	80	80	45	30	No footway provision along site frontage	250	
231	Land at Widney Manor Road	100	35	15	100	100	No footway provision along site frontage	250	
233	Land North West of Balsall Common	40	100	60	20	50	No footway provided along all of site frontage	250	Based on housing assumption this site would have a suitable population for a Primary School, Doctors Surgery and corner shop.
300	Land adjacent 50 Hampton Lane	45	80	80	45	35	Footway provision along site frontage	250	
339	Land adj. 161 Lugtrout Lane	45	80	80	45	30	Footway provision along site frontage	250	
417	Land West of Stratford Road	60	80	10	100	25	No footway provision along site frontage	250	
558	Blossomfield Sports Club	100	60	40	45	50	Footway along site frontage	250	
44	Lodge Paddocks	40	80	80	45	10	No footway provision along site frontage	245	
46	Land fronting B4102 Meriden Road, Hampton in Arden	60	40	45	30	100	Footway provision along site frontage	245	
100	Land at Mount Dairy Farm	60	80	60	45	20	No footway provision along site frontage	245	
117	Meriden Road Depot	60	40	45	30	100	No footway provision along site frontage	245	
128	Area G, Meriden	60	100	35	50	25	No footway provided along all of site frontage	245	Based on housing assumption this site would have a suitable population for a Primary School, Doctors Surgery and corner shop.
205	Land adjacent to Widney Manor Road	80	35	30	100	100	Footway provision along site frontage	245	
564	Land West of Four Ashes Road	100	80	20	35	45	No footway provision along site frontage	245	
521	158 Tilehouse Lane	60	45	40	30	100	Footway along site frontage	245	
18	Land to the rear of 146/152 Tilehouse Lane	60	40	40	35	100	Footway provision along site frontage	240	

		Accessibil	lity to Local Fac	cilities	Accessibility	to Public Transport	Suitability of Walking and Cycling Routes		
Site Reference	Site Name	Primary School	Food Store	GP Surgery	Bus	Rail	Footway along site frontage	Total Score	Comments
74	Rear of 162 Tilehouse Lane/side of	60	40	40	30	100	Footway provision along site frontage	240	
82	Land at Kenilworth Road	30	100	60	20	50	Footway provision along site frontage	240	If site 142 contains retail provision as per proposal this site would be less than 800m away from a retail unit, although acces is off a dual carriageway.
104	Land off Blue Lake Road, Dorridge (Oak Green)	40	60	60	45	80	No footway provision along site frontage	240	
116	Land to and to the rear of 146-152 Tilehouse Lane	60	40	40	35	100	Footway provision along site frontage	240	
127	Woodford	40	80	60	45	60	Footway provision along site frontage	240	
150	Lansdowne Farm Part A	60	80	50	50	40	No footway provision along site frontage	240	
152	Lansdowne Farm Part C & Jacknett Barn	60	80	50	50	40	No footway provision along site frontage	240	
193	Land at the rear of 74 - 108 Coleshill Heath Road	80	60	50	50	50	No footway provision along site frontage	240	
423	Land at 123 Widney Manor Road	80	35	25	100	100	No footway provision along site frontage	240	
508	rear 571 Tanworth Lane	60	80	80	20	10	Footway along site frontage	240	
515	573/ rear of 575 Tanworth Lane	60	80	80	20	10	Footway along site frontage	240	
514	52 Houndsfield Lane	60	40	40	30	100	Footway along site frontage	240	
520	46 Houndsfield Lane	60	40	40	30	100	Footway along site frontage	240	
510	160 Tilehouse Lane	60	40	40	30	100	Footway along site frontage	240	
517	166 Tilehouse Lane	60	40	40	30	100	Footway along site frontage	240	
43	Land adjacent to Old Lodge Farm	25	100	60	20	50	No footway provision along site frontage	235	If retail provision is provided on this site as per secondary use discussed in proposal, facilities would be less than 800m from site.
86	Land at Old Station Road	50	40	45	20	100	No footway provision along site frontage	235	
112	Field at rear of Fernhill Court	100	60	35	15	40	No footway provided along all of site frontage	235	Proposals for this site to be mixed use, with housing, employment land, retail and leisure. If proposals went ahead housing development would be less than 800 m from a retail unit.
180	Site rear 122 School Road, Hockley Heath	100	80	10	45	15	No footway provision along site frontage	235	
552	Land at Warwick Road	60	80	60	35	35	No footway provision along site frontage	235	
529	Revised site 196 Bickenhill Road	80	60	45	50	50	No footway provision along site frontage	235	
509	44 Houndsfield Lane	60	35	40	30	100	Footway along site frontage	235	

		Accessibi	lity to Local Fac	cilities	Accessibility	to Public Transport	Suitability of Walking and Cycling Routes		
Site Reference	Site Name	Primary School	Food Store	GP Surgery	Bus	Rail	Footway along site frontage	Total Score	Comments
22	Land to the south of Houndsfield Lane (former Clementine Farm)	50	40	40	30	100	No footway provision along site frontage	230	
84	Land at Houndsfield Lane	50	40	40	30	100	No footway provision along site frontage	230	
102	Land at Meeting House Lane and Waste Lane	60	80	45	25	45	No footway provided along all of site frontage	230	
204	33.18 hectares of land at Oaklands Farm	80	80	30	15	40	Footway provision along site frontage	230	If site 112 contains retail provision as per proposal this site would be less than 800m away from a retail unit, although acces is off a dual carriageway.
336	Land off Coventry Road Elmdon	30	40	60	100	20	Footway provision along site frontage	230	
507	40 Houndsfield Lane	60	35	35	30	100	Footway along site frontage	230	
519	168 Tilehouse Lane	60	35	35	30	100	Footway along site frontage	230	
61	"Hilltop", 353 Tanworth Lane, Shirley	45	40	100	40	30	Footway provision along site frontage	225	
158	Land of rear of Kenilworth Road, Balsall Common	25	100	50	15	50	Footway provision along site frontage	225	If site 43 and/or 142 contains retail provision as per proposal this site would be less than 800m away from a retail unit, although acces is off a dual carriageway.
172	Service Station Site, Kenilworth road	25	100	50	20	50	No footway provision along site frontage	225	If site 43 and/or 142 contains retail provision as per proposal this site would be less than 800m away from a retail unit, although acces is off a dual carriageway.
198	Land north-west of Balsall Common, Solihull	40	100	40	15	45	No footway provided along all of site frontage	225	If site 142 contains retail provision as per proposal this site would be less than 800m away from a retail unit, although acces is off a dual carriageway.
206	Land at Norton Lane, Tidbury Green	100	40	40	30	45	Footway provision along site frontage	225	
304	Land at Oakes Farm	80	80	25	15	40	No footway provision along site frontage	225	
308	Land betw. Widney Manor Station & Widney Manor Rd	60	35	30	60	100	Footway provision along site frontage	225	
108	Blythe House	80	60	20	40	60	No footway provision along site frontage	220	
111	Land to Widney Manor Road	60	35	25	60	100	Footway provision along site frontage	220	

		Accessibi	lity to Local Fac	cilities	Accessibility	to Public Transport	Suitability of Walking and Cycling Routes		
Site Reference	Site Name	Primary School	Food Store	GP Surgery	Bus	Rail	Footway along site frontage	Total Score	Comments
240	Land at Wootton Green Lane and Kenilworth Road	25	100	45	15	50	No footway provided along all of site frontage	220	If site 142 contains retail provision as per proposal this site would be less than 800m away from a retail unit, although acces is off a dual carriageway.
551	Land East Widney Manor Road	80	20	20	100	100	No footway provision along site frontage	220	
66	Land NE side of Back Lane	10	100	5	100	30	No footway provision along site frontage	215	
161	Land at Wootton Green Lane	20	100	45	15	50	No footway provision along site frontage	215	If site 43 and/or 142 contains retail provision as per proposal this site would be less than 800m away from a retail unit, although access is off a dual carriageway.
238	33 Wootton Green lane	20	100	45	15	50	No footway provision along site frontage	215	If site 142 contains retail provision as per proposal this site would be less than 800m away from a retail unit, although acces is off a dual carriageway.
302	Land on SW side of Stratford Road	80	60	40	35	20	Footway provision along site frontage	215	
548	Land at rear of Stratford Road	100	100	5	10	10	Footway along site frontage	215	
160	Land adjacent 32 Wootton Green Lane, Balsall Common	20	100	45	15	45	No footway provision along site frontage	210	If site 43 and/or 142 contains retail provision as per proposal this site would be less than 800m away from a retail unit, although acces is off a dual carriageway.
244		45	60	60	45	35	Footway provision along site frontage	210	
416	Land North of School Road	100	60	10	40	10	No footway provision along site frontage	210	
419	60 Four Ashes Road	80	60	25	35	45	No footway provision along site frontage	210	
42	Big Cleobury Farm	45	60	60	30	40	No footway provision along site frontage	205	
75	Land at Frog Lane	100	40	25	15	40	No footway provided along all of site frontage	205	If site 112 contains retail provision as per proposal this site would be less than 800m away from a retail unit.
94	Land at Diddington Lane, Hampton in Arden	45	40	40	25	80	No footway provision along site frontage	205	
123	Brooklin	40	60	60	45	10	No footway provision along site frontage	205	Proposals for this site to be mixed use; if this includes retail provision then any housing would be less than 800m from the development would meet criteria.
162	Land at the Hollies, Kenilworth Rd & Wootton Green Lane	20	100	40	15	45	No footway provision along site frontage	205	If site 43 and/or 142 contains retail provision as per proposal this site would be less than 800m away from a retail unit, although acces is off a dual carriageway.
226	Land at Damson Parkway and Coventry Road	30	35	40	100	20	Footway provision along site frontage	205	Based on housing assumption this site would have a suitable population for a corner shop

		Accessibil	lity to Local Fac	cilities	Accessibility	to Public Transport	Suitability of Walking and Cycling Routes		
Site Reference	Site Name	Primary School	Food Store	GP Surgery	Bus	Rail	Footway along site frontage	Total Score	Comments
337	Land of Coleshill Heath Road	45	80	30	50	40	No footway provision along site frontage	205	
422	Land at and adjoining Rose Bank, Balsall Street	50	100	20	15	35	Footway provision along site frontage	205	
559	Land off Four Ashes Road, BH	60	60	35	45	50	No footway provision along site frontage	205	
67	Land to rear of 81, 81A and 83 Hampton Lane	40	60	60	40	35	Footway provision along site frontage	200	
159	Land fronting Wootton Green Lane, Balsall Common	15	100	40	15	45	No footway provision along site frontage	200	If site 43 and/or 142 contains retail provision as per proposal this site would be less than 800m away from a retail unit, although acces is off a dual carriageway.
404	Land at Fulford Hall Road	40	60	60	30	40	Footway provision along site frontage	200	
523	land rear 32 Creynolds Lane	80	45	35	40	15	Footway along site frontage	200	
531	Land at Braggs Farm Lane	45	60	60	15	35	No footway provision along site frontage	200	
535	Cleobury Lane - WM21924	45	60	60	15	35	No footway provision along site frontage	200	
10	Playing Fields at Lugtrout Lane	30	80	45	40	25	No footway provision along site frontage	195	
16	Land South of Hampton Lane	35	60	60	40	35	No footway provision along site frontage	195	
17	Land west of Ravenshaw Lane/South of Hampton Lane	30	80	45	40	30	No footway provided along all of site frontage	195	
28	Land lying to west of 227 Lugtrout Lane	35	60	60	40	25	No footway provision along site frontage	195	
99	Land at Tanworth Lane, Shirley	45	60	50	40	25	No footway provision along site frontage	195	
210	Land between 39 and 79 Earlswood Road	35	60	50	45	50	No footway provision along site frontage	195	
214	Land North of Hampton Road (2)	30	60	60	45	20	No footway provision along site frontage	195	
215	Land North of Hampton Road (3)	30	60	60	45	20	No footway provision along site frontage	195	
2	Land adj 339/337 Lugtrout Lane	20	100	35	35	20	No footway provision along site frontage	190	
7	Land Off Corbetts Close	40	35	35	25	80	Footway provision along site frontage	190	
47	Land south of Kelsey Court	80	40	30	20	40	No footway provision along site frontage	190	

		Accessibi	lity to Local Fac	cilities	Accessibility	to Public Transport	Suitability of Walking and Cycling Routes		
Site Reference	Site Name	Primary School	Food Store	GP Surgery	Bus	Rail	Footway along site frontage	Total Score	Comments
60	Land at Wootton Green Lane	10	100	35	15	45	No footway provision along site frontage	190	If site 43 and/or 142 contains retail provision as per proposal this site would be less than 800m away from a retail unit, although access is off a dual carriageway.
133	Creynolds Lane, Shirley	80	40	35	35	20	Footway provision along site frontage	190	
149	Lansdowne Farm Part D	50	40	50	40	50	No footway provision along site frontage	190	
151	Lansdowne Farm Part B & 1928 Warwick Road	45	60	40	45	40	No footway provision along site frontage	190	
342	Land RO 32 Creynolds Lane	80	40	35	35	20	Footway provision along site frontage	190	
346	Land incl BVP & Adj Jct 4 M42	25	80	45	40	25	Footway provision along site frontage	190	
346	Land incl BVP & Adj Jct 4 M42	25	80	45	40	25	Footway provision along site frontage	190	
346	Land incl BVP & Adj Jct 4 M42	25	80	45	40	25	Footway provision along site frontage	190	
527	Land at Four Ashes Road	50	60	30	40	50	No footway provision along site frontage	190	
5	Land at Grove House	15	35	35	100	15	No footway provision along site frontage	185	
21	The Paddock	20	100	30	35	20	No footway provision along site frontage	185	
203	Box Trees Farm	30	40	15	100	35	No footway provided along all of site frontage	185	
323	Land off Jacobean Lane Knowle	15	35	35	100	15	No footway provision along site frontage	185	
421	Silver Trees Farm	35	100	15	15	35	No footway provision along site frontage	185	
536	Cleobury Lane - WM12915	40	60	50	15	35	No footway provision along site frontage	185	
109	Land south of Grove Road	45	35	50	40	50	No footway provision along site frontage	180	
167	The Memorial Clubhouse and Grounds	10	35	35	100	25	No footway provided along all of site frontage	180	
234	Land at Lady Byron Lane	15	35	30	100	25	No footway provision along site frontage	180	Proposal for a mixed use development at this site
319	Land with 1939 Warwick Road	35	60	40	45	40	No footway provision along site frontage	180	
325	Land adj. 157 Hampton Lane Solihull	15	100	30	35	25	No footway provision along site frontage	180	
327	Land adj.378 Lugtrout Lane	15	100	30	35	20	Footway provision along site frontage	180	
338	Land at Kenilworth Road	80	40	25	20	35	Footway provision along site frontage	180	
412	Red Star Sports, Lugtrout Lane	25	80	40	35	25	No footway provision along site frontage	180	
511	Stoneycroft Wootton Green Lane	10	100	30	5	40	No footway provision along site frontage	180	
12	Land northside Lugtrout Lane - next to farm	30	60	45	40	25	No footway provision along site frontage	175	
34	Box tree Farm Craft Centre (no form)	25	35	15	100	40	No footway provision along site frontage	175	

		Accessibi	lity to Local Fac	cilities	Accessibility	to Public Transport	Suitability of Walking and Cycling Routes		
Site Reference	Site Name	Primary School	Food Store	GP Surgery	Bus	Rail	Footway along site frontage	Total Score	Comments
48	Earlsmere House	45	40	50	40	10	No footway provision along site frontage	175	If retail provision is provided on site 123, this site would be less than 800m from a retail unit.
85	Land adj to 179 Hampton Lane, Catherine de Barnes	15	100	25	35	25	Footway provision along site frontage	175	
96	Land on north side of Lugtrout Lane	15	100	25	35	20	No footway provision along site frontage	175	
228	Land at Whar Hall Farm	45	60	20	50	15	No footway provision along site frontage	175	Based on housing assumption this site would have a suitable population for a corner shop facility
237	Land at Bickenhill Road	50	40	40	45	45	Footway provision along site frontage	175	
326	Land RO 157 Hampton Lane	15	100	25	35	25	No footway provision along site frontage	175	
528	Revised site 195 - Damson Parkway	60	30	35	50	10	No footway provision along site frontage	175	
561	Damson Parkway	60	30	35	50	10	No footway provision along site frontage	175	
544	Broad Lane, Hawkhurst	20	80	15	60	20	No footway provision along site frontage	175	
3	The Chase Field	60	40	25	35	45	No footway provision along site frontage	170	
145	Land at School Road	80	40	10	40	10	No footway provision along site frontage	170	
208	Land at School Road/Ashford Lane	80	40	10	40	10	No footway provision along site frontage	170	
424	Land NE of Jn5 of M42	20	30	20	100	30	Footway provision along site frontage	170	
29	The Orchard, Earlswood Road	30	40	45	40	50	No footway provision along site frontage	165	
97	Land at Ravenshaw Way	15	30	20	100	25	No footway provided along all of site frontage	165	
106	Land at Oakfields Way, Catherine de Barnes	10	100	20	30	25	No footway provision along site frontage	160	
322	145 Old Station Road HIA	35	35	30	15	60	No footway provision along site frontage	160	
503	Land off Stratford Road	50	80	10	20	20	Footway along site frontage	160	
24	Vacant land off Friday Lane	10	100	15	30	25	No footway provision along site frontage	155	
83	Land at Catherine de Barnes	10	100	15	30	30	No footway provision along site frontage	155	
118	Fields adjacent to Rotton Row Farm	35	40	35	45	45	Footway provision along site frontage	155	
136	Oak Farm, Catherine de Barnes	10	100	15	30	30	No footway provision along site frontage	155	
183	Wootton Green Barn	10	80	25	15	40	No footway provision along site frontage	155	
199	Land at Four Ashes Road, Dorridge - Box Trees	25	40	40	40	50	No footway provision along site frontage	155	
411	Friday Lane Nurseries	10	100	15	30	30	No footway provision along site frontage	155	
537	Cleobury Lane - WM47626	35	45	45	10	30	No footway provision along site frontage	155	
27	Land at rear of 36 Lady Byron Lane	20	30	20	80	30	No footway provision along site frontage	150	

		Accessibility to Local Facilities		Accessibility to Public Transport		Suitability of Walking and Cycling Routes			
Site Reference	Site Name	Primary School	Food Store	GP Surgery	Bus	Rail	Footway along site frontage	Total Score	Comments
79	Land fronting Waste Lane, Balsall Common	50	35	25	25	40	No footway provision along site frontage	150	
138	Land between Kenilworth Road and Windmill Lane, Balsall Common	60	35	20	20	35	No footway provision along site frontage	150	
168	Land at Illshaw Heath	25	40	45	40	10	No footway provision along site frontage	150	
320	Land at Balsall Common, Pheasant Oak Farm, South V	50	35	25	25	40	Footway provision along site frontage	150	
408	Land at Waste Lane	50	35	25	25	40	Footway provision along site frontage	150	
120	Land at Ashford Land, Hockley Heath	60	40	10	35	10	Footway provision along site frontage	145	
310	Land fronting Lady Lane and Cleobury Lane	25	60	30	30	30	Footway provision along site frontage	145	
69	Norton Lane, Earlswood	40	35	30	25	35	Footway provision along site frontage	140	
92	New Mercote Farm	15	60	25	15	40	No footway provision along site frontage	140	
315	New Holly Lane Farm	60	35	15	15	30	No footway provision along site frontage	140	Based on housing assumption this site would have a suitable population for a Primary School, Doctors Surgery and corner shop.
70	Kidpile Farm	45	35	20	25	35	No footway provision along site frontage	135	
107	Land at Gentleshaw Lane	30	35	20	50	35	Footway provision along site frontage	135	
202	Parkway Kennels and Cattery	30	35	15	50	20	No footway provision along site frontage	130	
414	Land at Hob Lane	40	35	20	25	35	No footway provision along site frontage	130	
553	Land South of J4 M42	40	60	10	20	20	No footway provision along site frontage	130	
37	Bowyer Farm	20	60	15	30	25	No footway provision along site frontage	125	
101	Land at Old Waste Lane/Waste Lane, Balsall Common	35	35	20	25	35	No footway provision along site frontage	125	
314	Leam Corner House	45	35	15	20	30	No footway provision along site frontage	125	Based on housing assumption this site would have a suitable population for a Primary School, Doctors Surgery and corner shop.
329	Land eastern side Darley Green Road	15	35	30	35	45	Footway provision along site frontage	125	
334	Land Fronting Dickens Heath Road & Cleobury Lane	20	35	35	35	10	No footway provision along site frontage	125	
23	Land adjacent to "The Woodlands"	5	80	10	25	25	No footway provision along site frontage	120	
73	Earlswood Caravan/Ambleside Nursery.448 Norton Lane	30	40	20	25	30	Footway provision along site frontage	120	
95	Village Farm, Elmdon	10	30	20	60	30	Footway provision along site frontage	120	
170	Pheasant Oak Farm	35	35	15	20	35	No footway provision along site frontage	120	

Site Reference	Site Name	Accessibility to Local Facilities			Accessibility to Public Transport		Suitability of Walking and Cycling Routes		
		Primary School	Food Store	GP Surgery	Bus	Rail	Footway along site frontage	Total Score	Comments
317	Land at Dunstan Farm Old Damson Lane	20	35	15	50	25	No footway provision along site frontage	120	Based on housing assumption this site would have a suitable population for a Primary School, Doctors Surgery and corner shop.
525	Land Darley Green Road	15	20	30	40	50	No footway provision along site frontage	115	
71	Land at 149-163 Wood Lane	15	60	10	25	20	No footway provided along all of site frontage	110	
93	Land at Heronfield	20	35	20	35	35	No footway provision along site frontage	110	
146	Blythe Valley Park	10	40	20	40	15	Footway provision along site frontage	110	Based on housing assumption this site would have a suitable population for a primary school, doctors surgery and corner shop
415	Land off Wood Lane	15	60	10	25	20	No footway provision along site frontage	110	Based on housing assumption this site would have a suitable population for a corner shop facility
526	Land incl 15 Jacobean Lane	15	30	45	20	10	No footway provision along site frontage	110	
425	Land east of Windmill Lane	30	30	15	20	30	Footway provision along site frontage	105	
115	Land between Bickenhill Village and A45	5	40	5	50	50	No footway provision along site frontage	100	If site 80 contains retail provision as per proposal this site would be less than 800m away from a retail unit, although acces is off a dual carriageway.
80	Wyckhams Close	5	35	5	45	50	No footway provision along site frontage	95	Proposals for this site to be mixed use, with housing, employment land, retail and leisure. If proposals went ahead housing development would be less than 800 m from a retail unit.
26	Land at 201 Henwood Lane	5	40	10	35	15	No footway provision along site frontage	90	
243	-	25	35	5	25	10	No footway provision along site frontage	90	
25	Land at Barston Lane	5	35	10	35	15	No footway provision along site frontage	85	
40	Olton (Stable Cottage)	5	60	5	15	10	No footway provision along site frontage	85	
239	Land at Church Lane, Bickenhill	5	30	5	35	40	No footway provision along site frontage	80	If site 80 contains retail provision as per proposal this site would be less than 800m away from a retail unit, although acces is off a dual carriageway.
242	-	15	35	5	25	5	No footway provision along site frontage	80	
554	Land off Rumbush Lane	30	15	15	5	20	No footway provision along site frontage	80	
542	Mayfield & Melbourne	5	20	5	50	25	Footway along site frontage	80	
132	This one can't be done as not attached form	5	30	5	30	35	No footway provision along site frontage	75	Based on housing assumption this site would have a suitable population for a Primary School, Doctors Surgery and corner shop.
216	Land at Lincoln Farm Truckstop	5	30	10	25	30	No footway provision along site frontage	75	

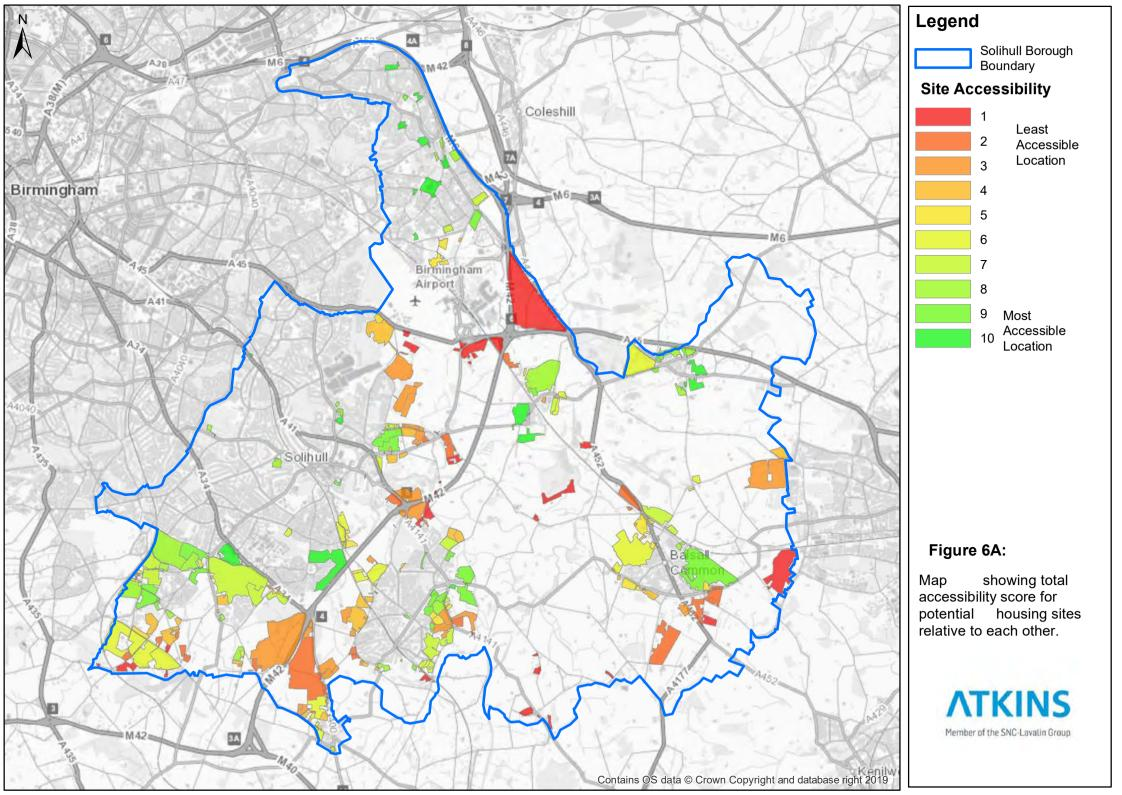
		Accessibility to Local Facilities			Accessibility to Public Transport		Suitability of Walking and Cycling Routes		
Site Reference	Site Name	Primary School	Food Store	GP Surgery	Bus	Rail	Footway along site frontage	Total Score	Comments
500	Land at Balsall Common	25	10	15	20	25	No footway provision along site frontage	75	
32	Land at Netherwood Lane	5	40	5	20	10	No footway provided along all of site frontage	70	
39	Field adjacent to Tudor Croft	10	30	10	15	20	No footway provision along site frontage	70	
19	Land adj to Bakehouse Lane/Wheeler Close	5	40	5	15	10	Footway provision along site frontage	65	
64	Land at Barston Lane/Oak Lane	5	30	10	20	15	Footway provision along site frontage	65	
201	Brook Farm	5	40	5	15	10	No footway provision along site frontage	65	
539	Land West of Church Lane	5	10	5	45	35	No footway provision along site frontage	65	
246	Land at Warwick Road, Chadwick End	5	35	5	15	10	No footway provision along site frontage	60	
332	Land at West Midlands golf club	5	30	5	20	15	No footway provision along site frontage	60	
524	Land east Nailcote Farm	5	5	15	25	25	No footway provision along site frontage	50	
502	Land off Jacobean Lane	5	5	20	10	5	No footway provision along site frontage	40	





Appendix F. Accessibility Assessment Maps

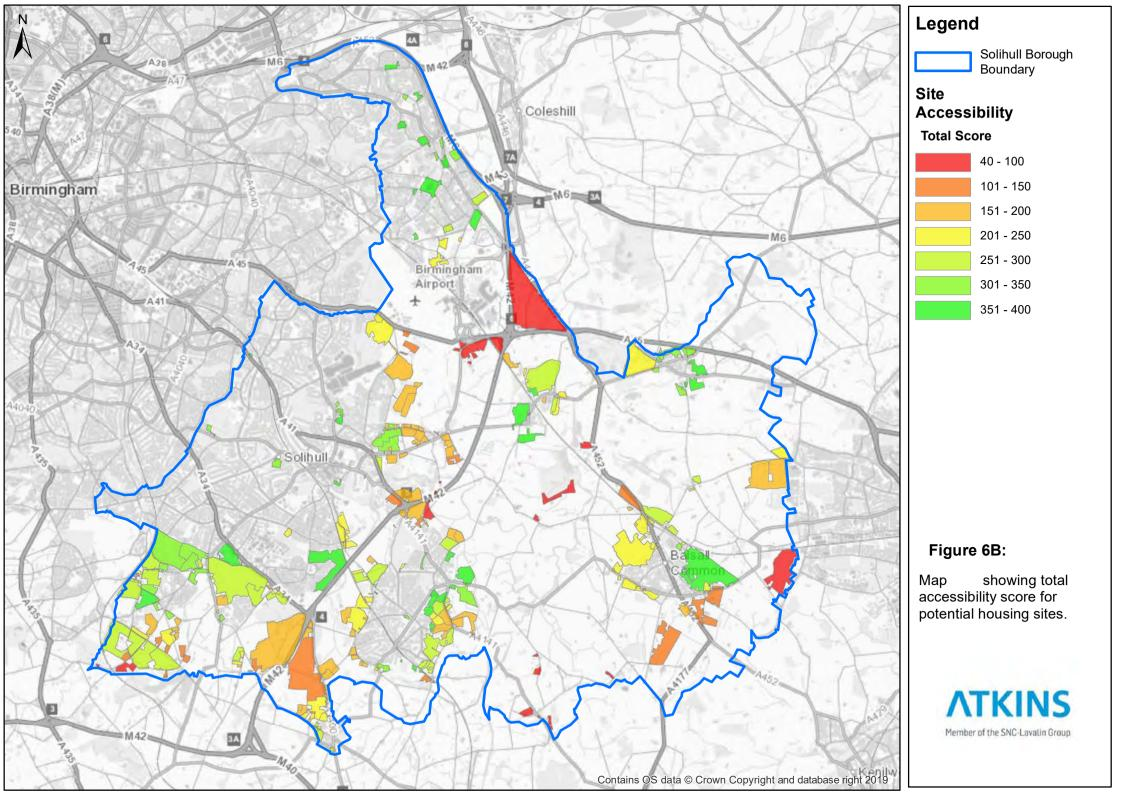
F.1. Relative Banding of Accessibility Scores







F.2. Banding of Accessibility Scores







Tim Colles Atkins Limited The Axis 10 Holliday Street Birmingham B1 1TF

Tel: +44 (0)121 483 5000 Fax: +44 (0)121 483 5252

© Atkins Limited except where stated otherwise