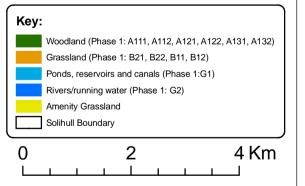


Figure 1.2: LBAP Habitats



Source: HBA 2011 Phase 1 data Ecorecord 2010

Date: Nov 2011 Revision:

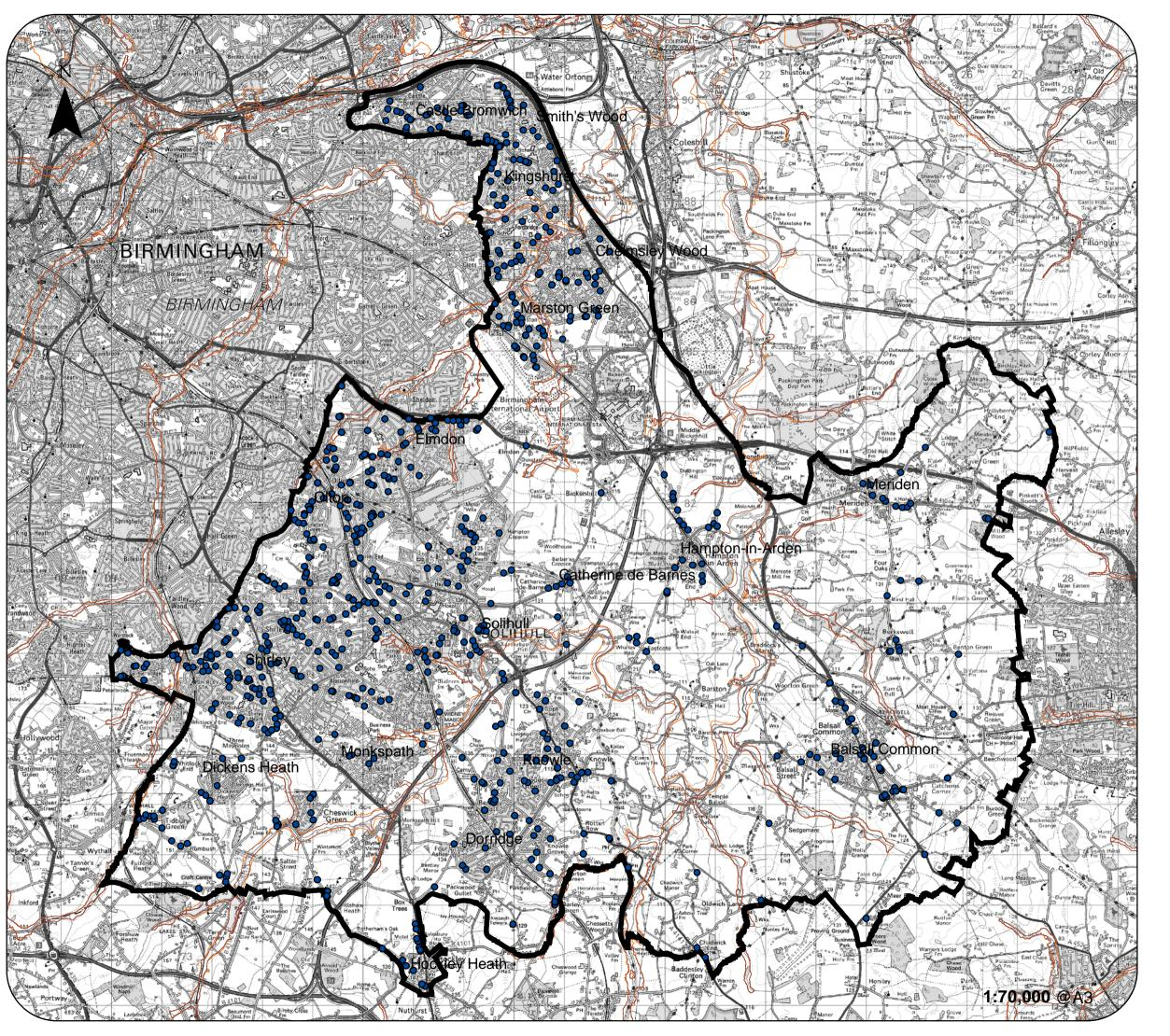



Figure 2.1: Flood Risk - Fluvial flooding and flooding hotspots



© Crown copyright. Unauthorised reproduction infringes Crown copyright and may lead to prosecution or civil proceedings. Metropolitan Borough of Solihull - 100023139 [2011]

Date: Jan 2011

Revision:

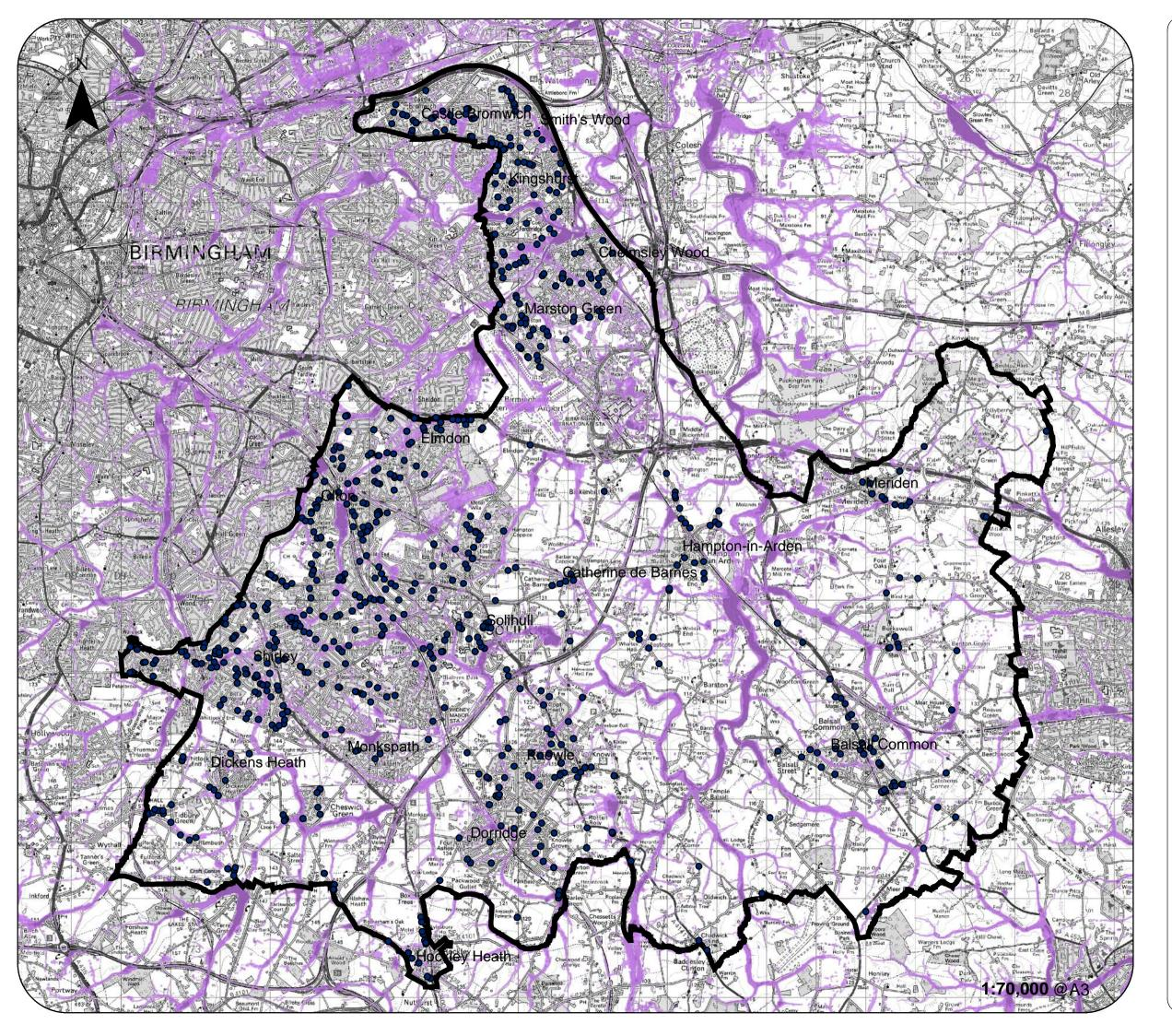
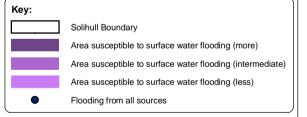



Figure 2.2: Flood Risk - Areas susceptible to surface water flooding and flooding hotspots





Source: SMBC,

**Environment Agency** 

Date: Jan 2011 Revision:

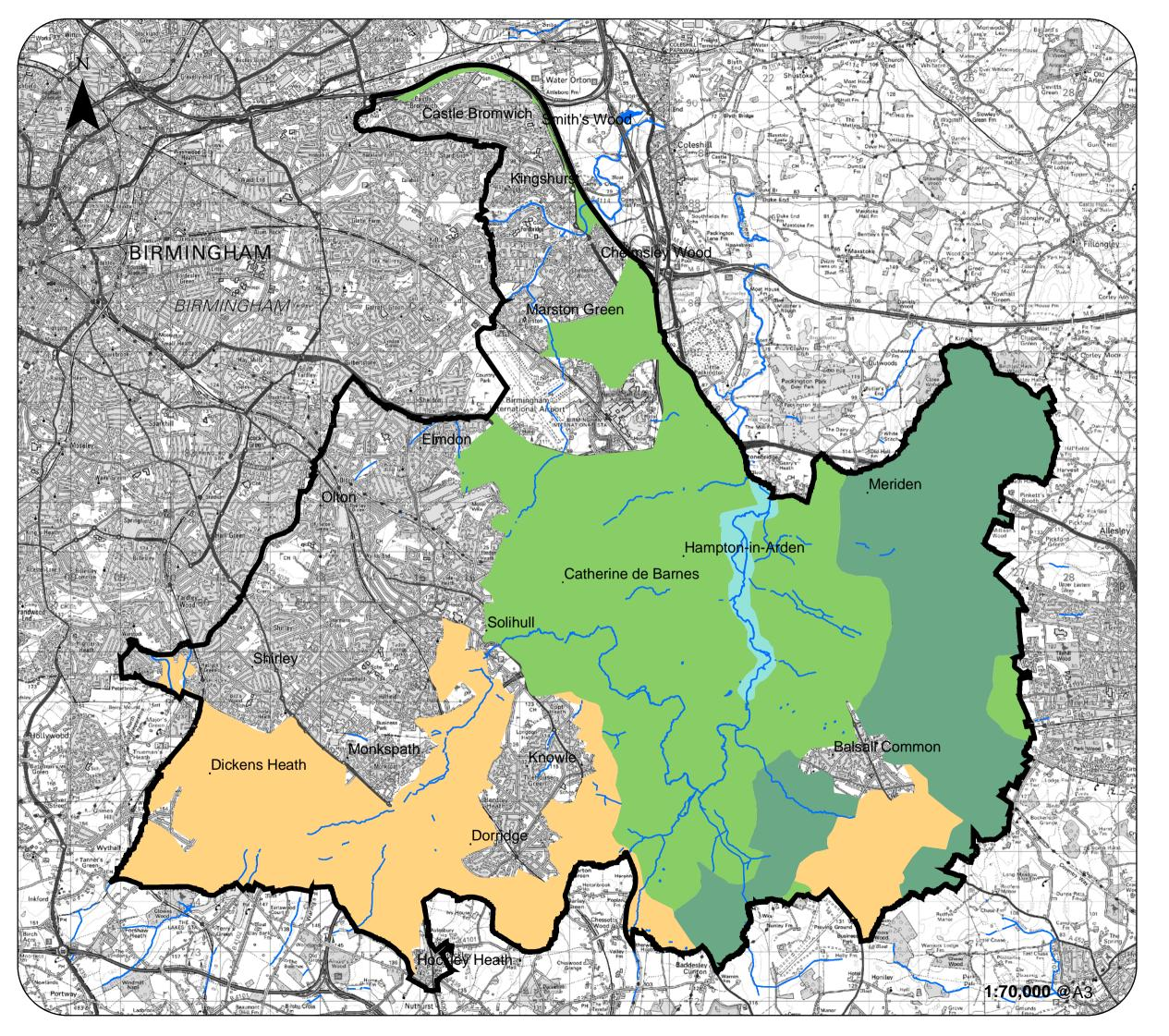



Figure 3.1: Landscape Character



Source: SMBC Date: Jan 2011 Revision:

© Crown copyright. Unauthorised reproduction infringes Crown copyright and may lead to prosecution or civil proceedings. Metropolitan Borough of Solihull - 100023139 [2011]

4 Km

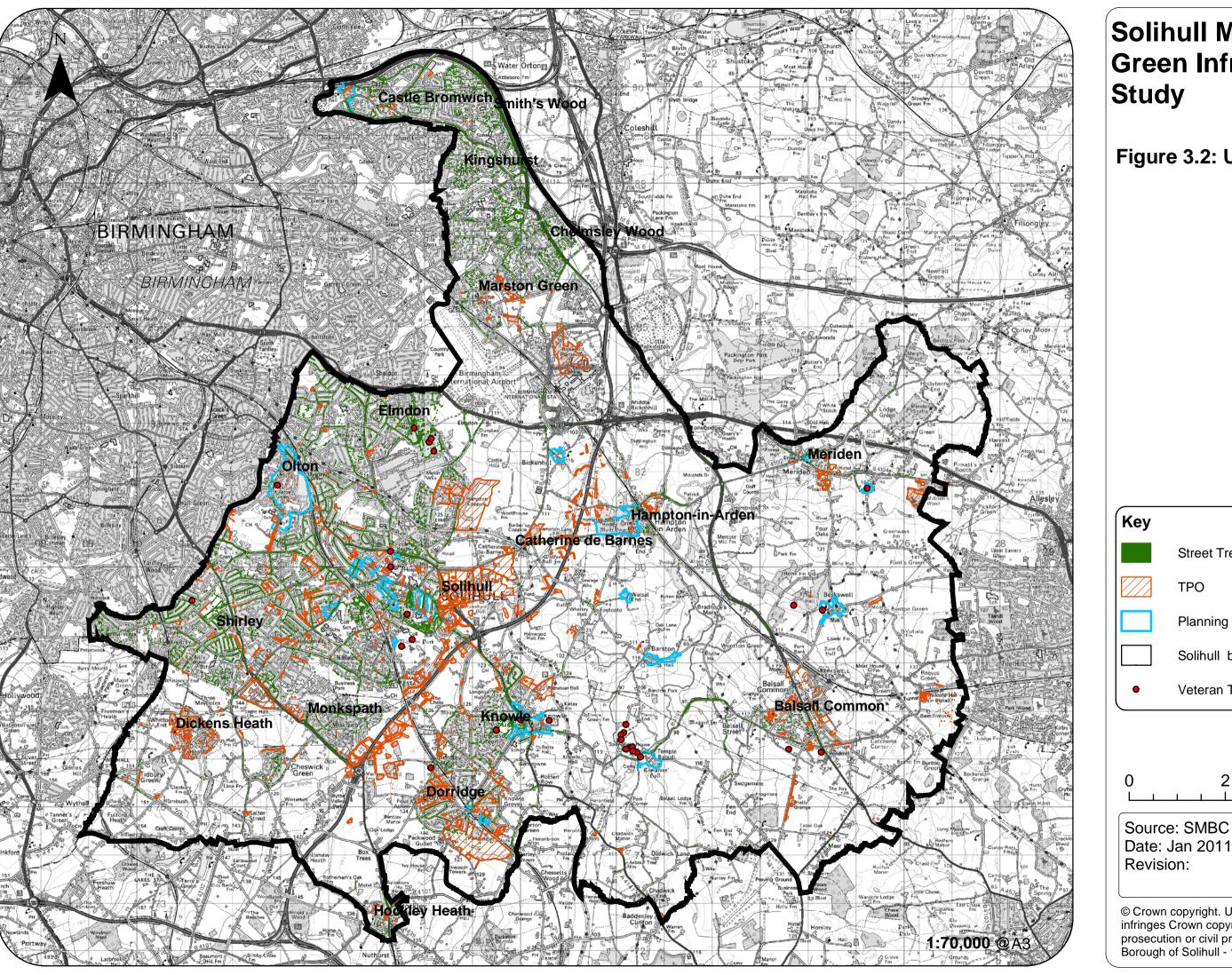
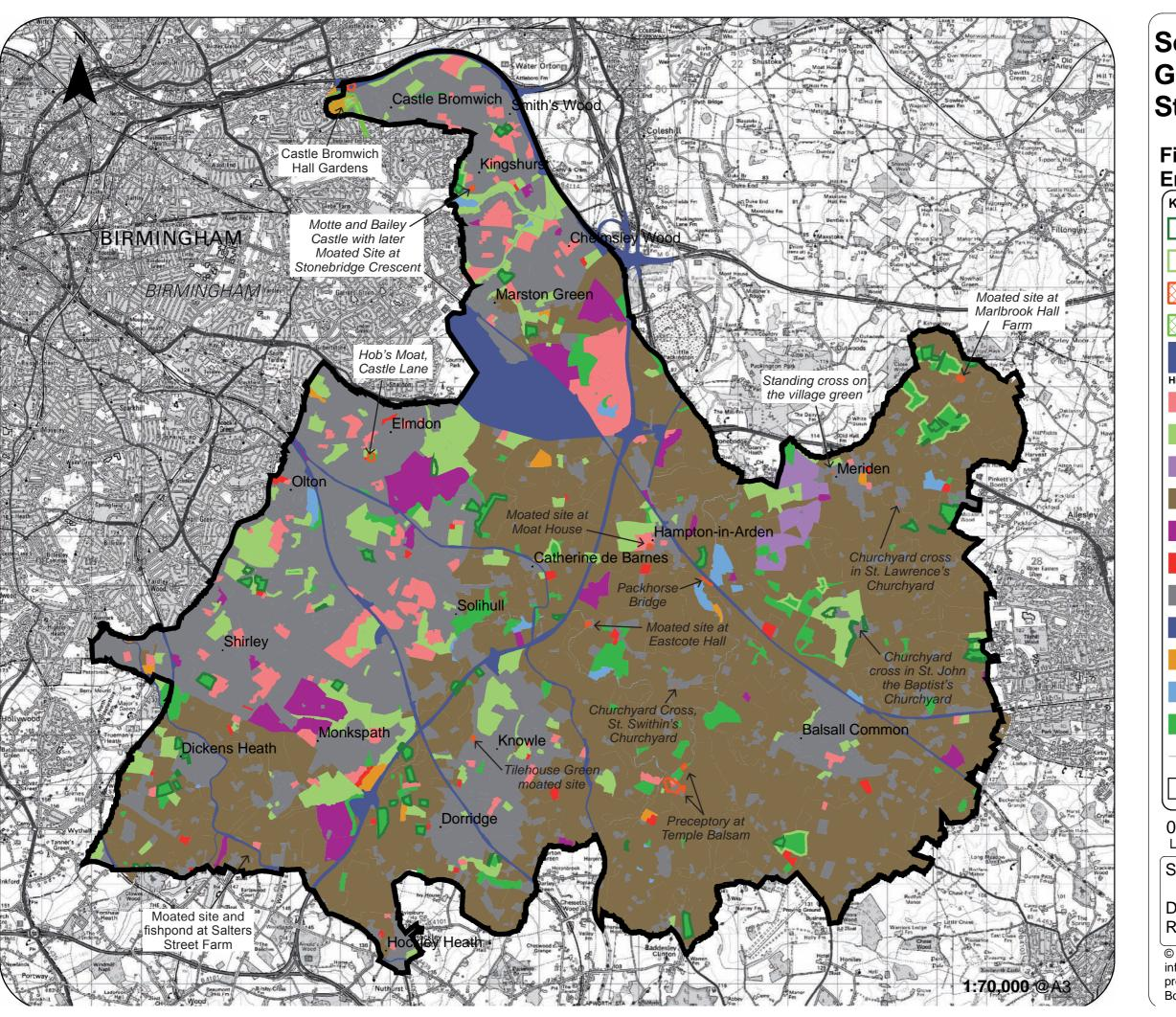



Figure 3.2: Urban Forest





## Figure 4: Historic Environment



Source: English Heritage, Natural England

Date: Jan 2011 Revision: