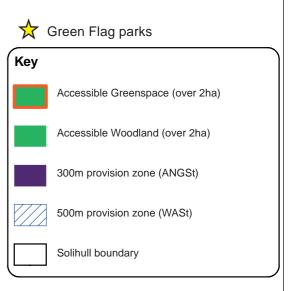


Figure 5.1: Accessible
Greenspace Provision
(Neighbourhood Scale
- 2ha within 300m of home)



4 Km

Source: SMBC, BCC
English Heritage,
Natural England,
Forestry Commission
Woodland Trust

Date: Feb 2011 Revision:

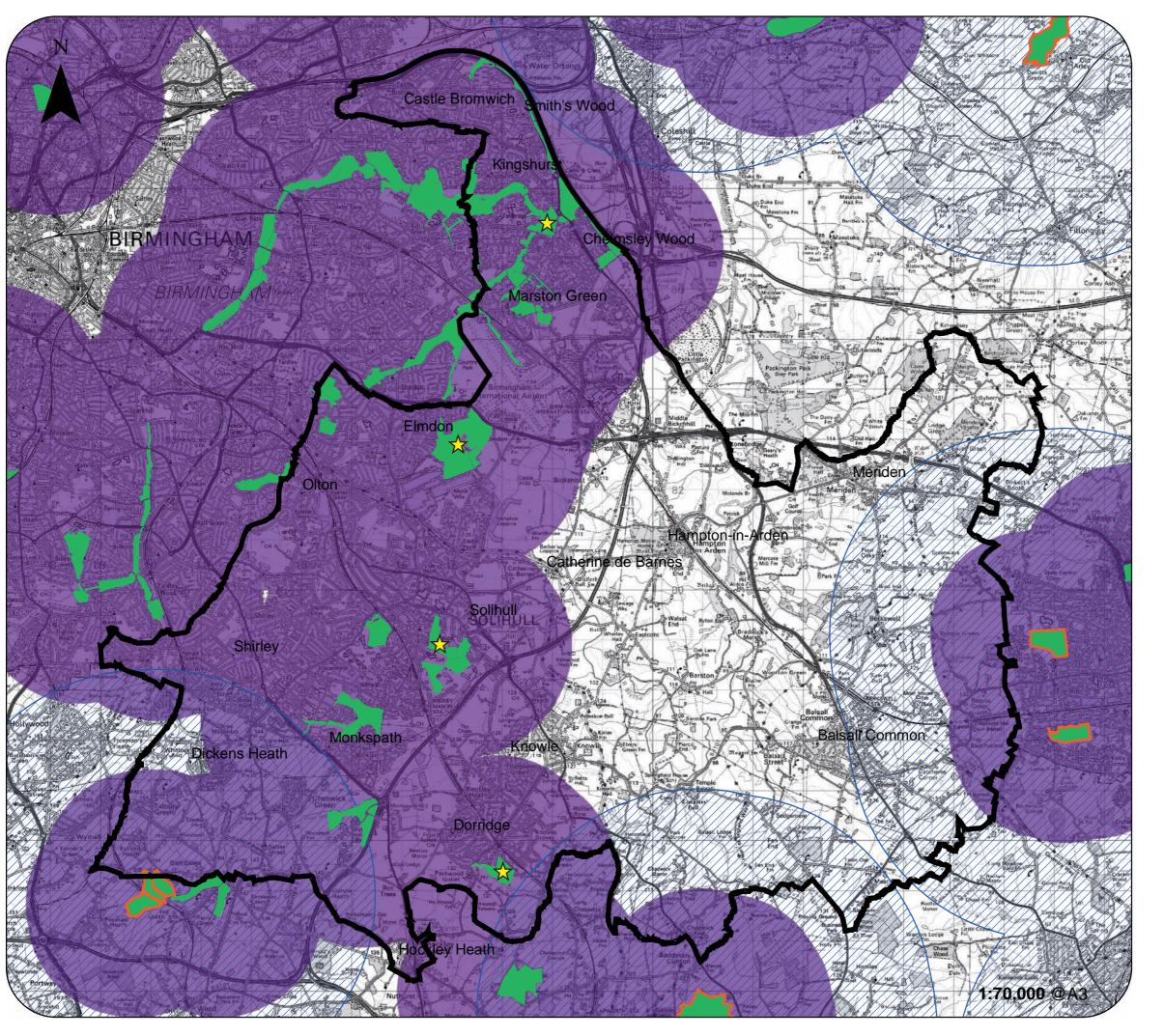


Figure 5.2: Accessible **Greenspace Provision** (District Scale

- 20ha within 2km of home)



Green Flag parks



4 Km

Source: SMBC, BCC, English Heritage, Natural England, Forestry Commission **Woodland Trust** 

Date: Feb 2011

Revision:

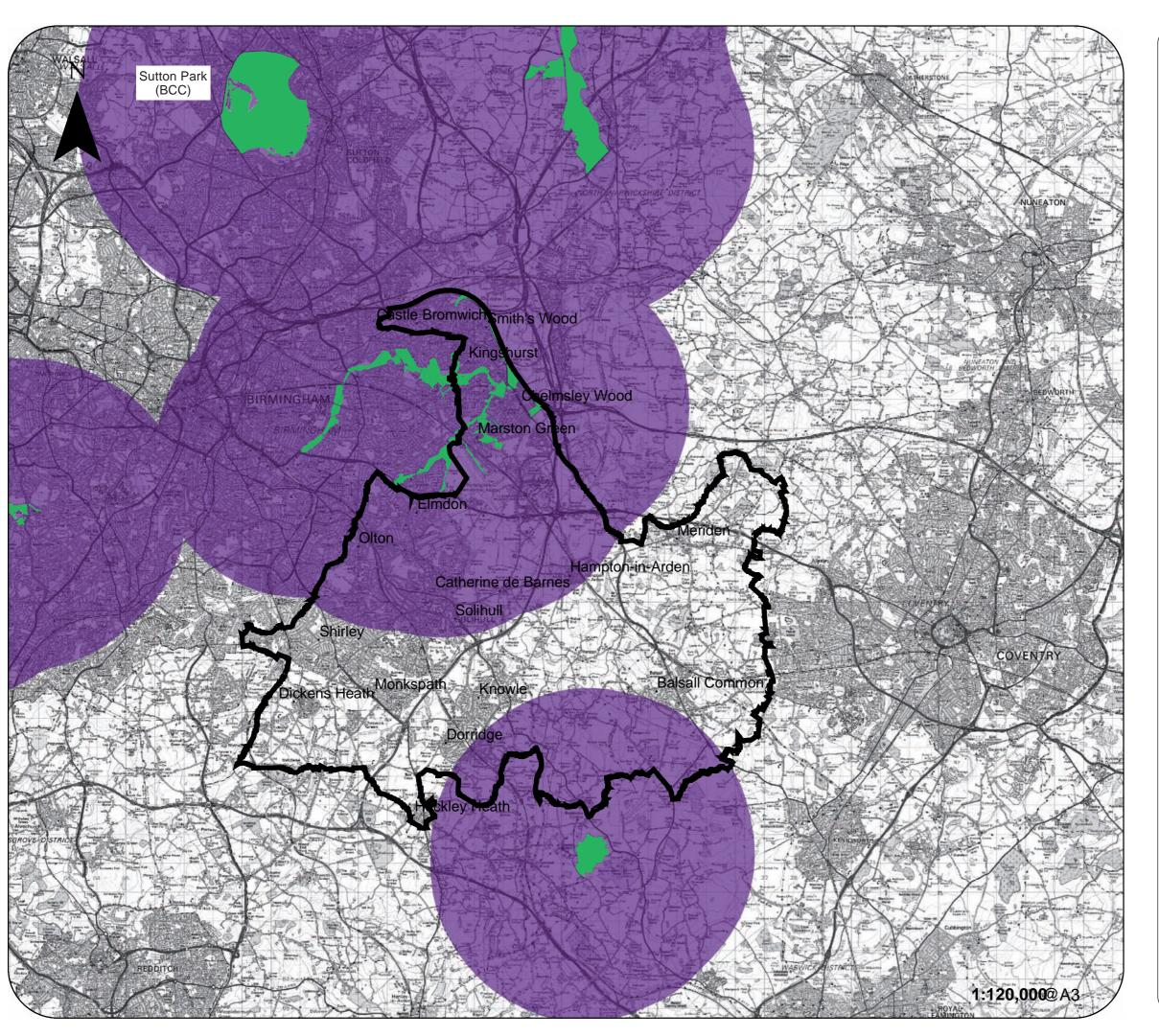
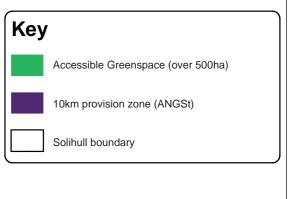


Figure 5.3: Accessible Greenspace Provision (County Scale - 100ha within 5km of home)



8 Kn

Source: SMBC, BCC, English Heritage, Natural England, Forestry Commission Woodland Trust Date: Feb 2011

Revision:

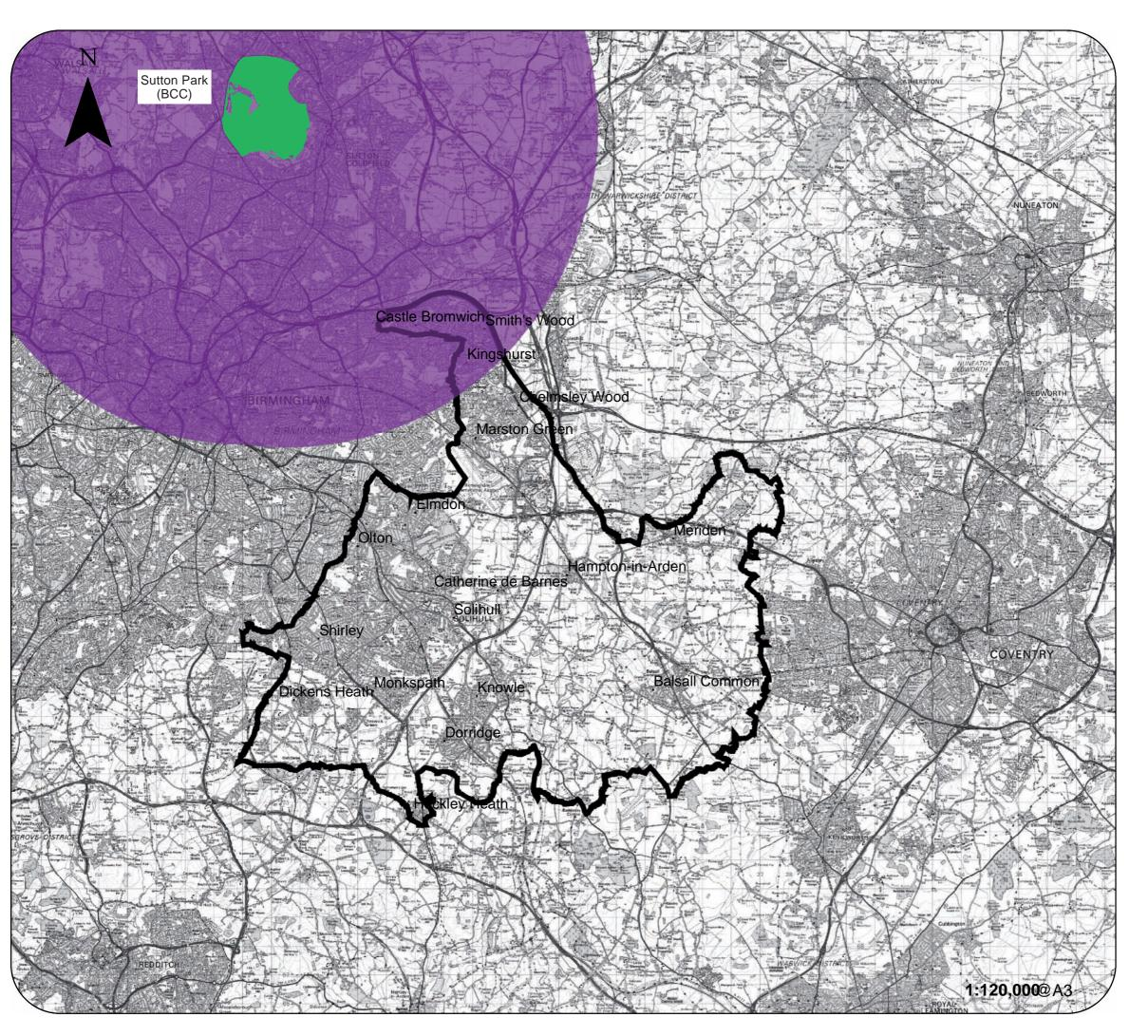
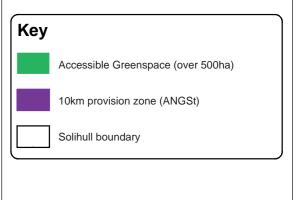


Figure 5.4: Accessible Greenspace Provision (Regional Scale - 500ha within 10km of home)



8 Km

Source: SMBC, BCC, English Heritage, Natural England, Forestry Commission Woodland Trust

Date: Feb 2011 Revision:

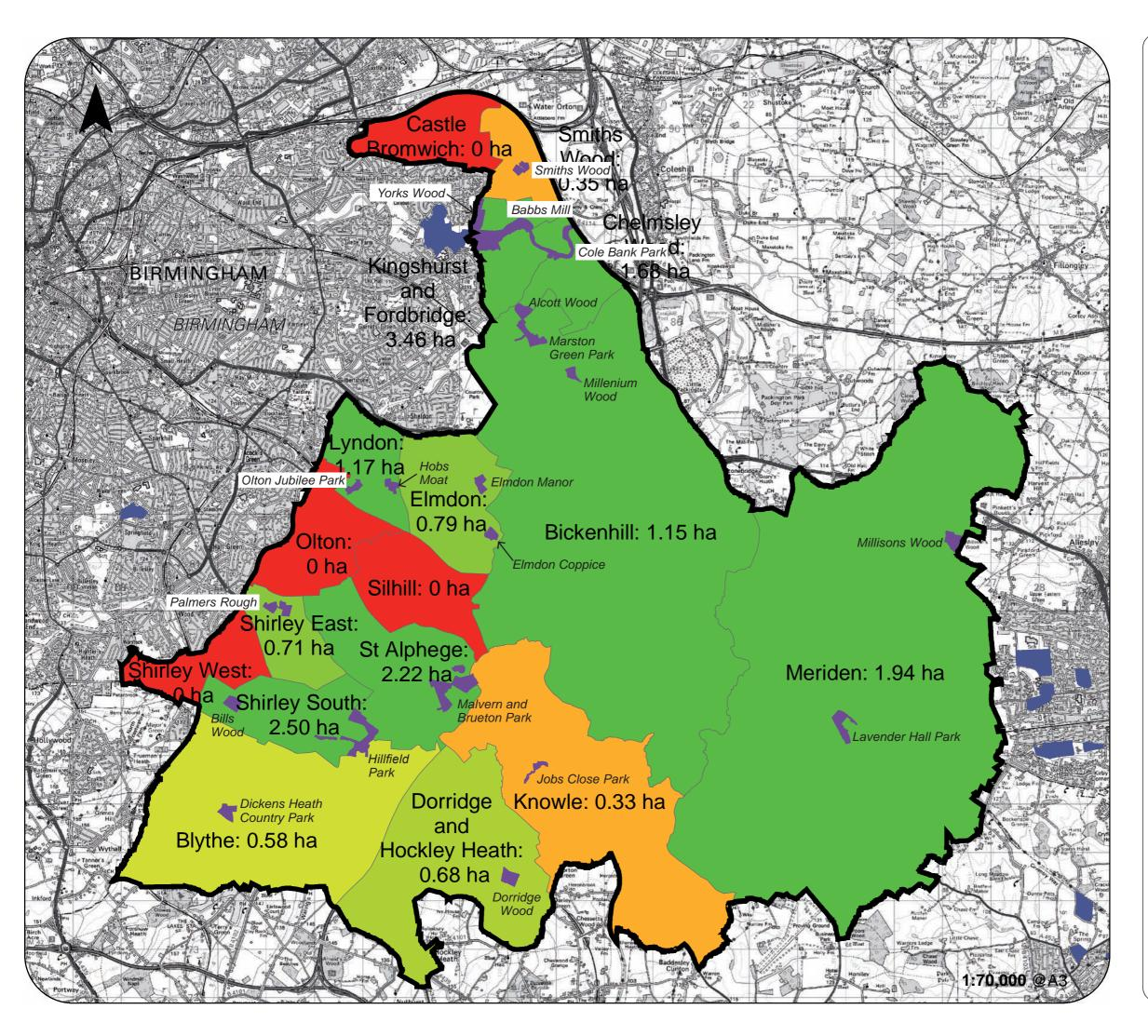
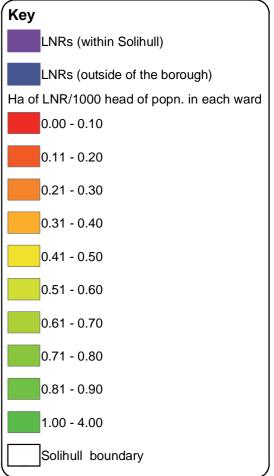
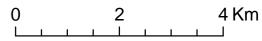
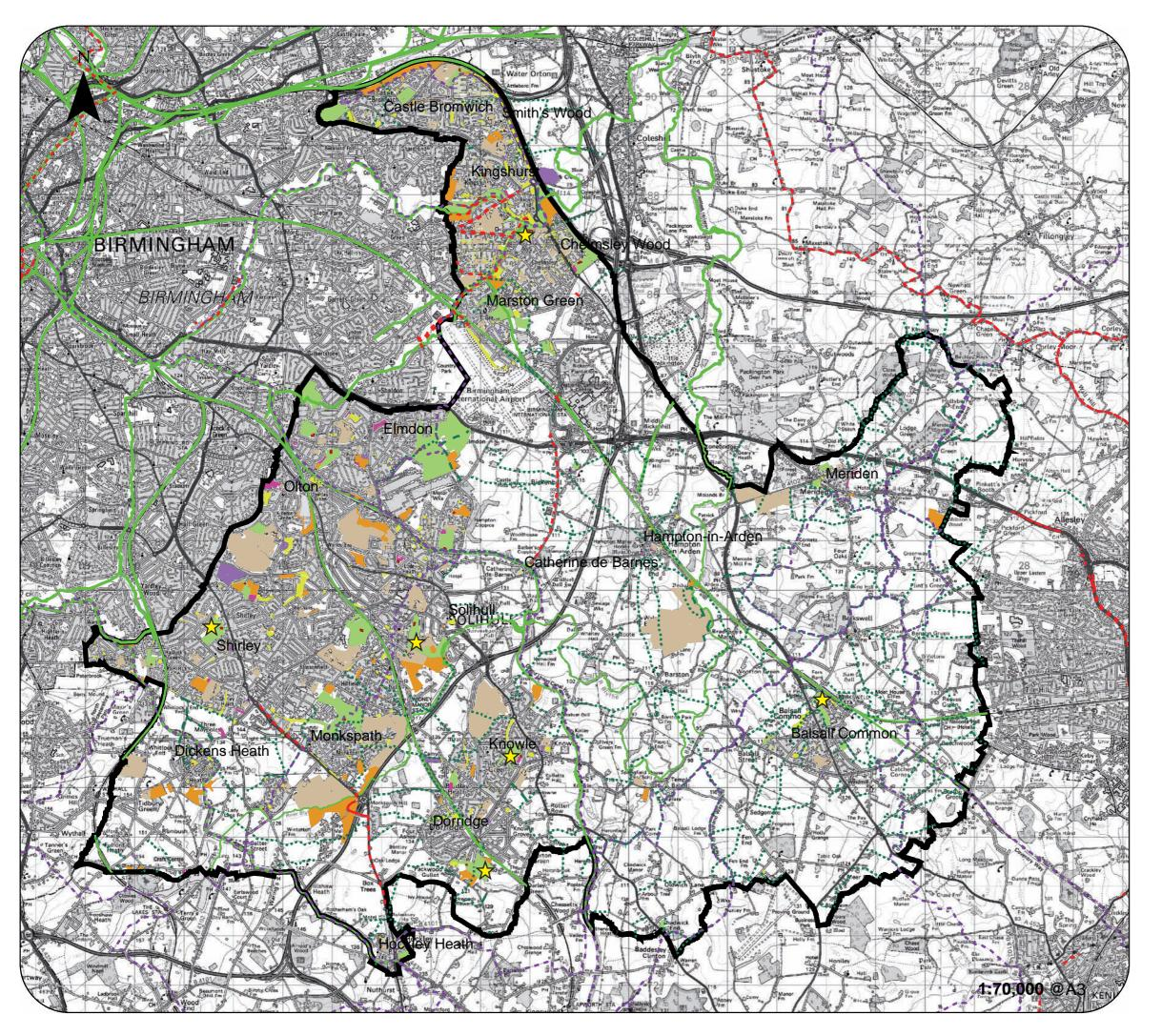


Figure 5.5: LNR Provision (Ha of LNR per 1000 head of population using 2007 ward census data)






Source: SMBC, ONS Date: Feb 2011 Revision:



## Figure 6.1: Greenspace: Access and Links



0 2 4 Km

Source: SMBC, English Heritage, Natural England, Forestry Commission

Date: Feb 2011

Revision:

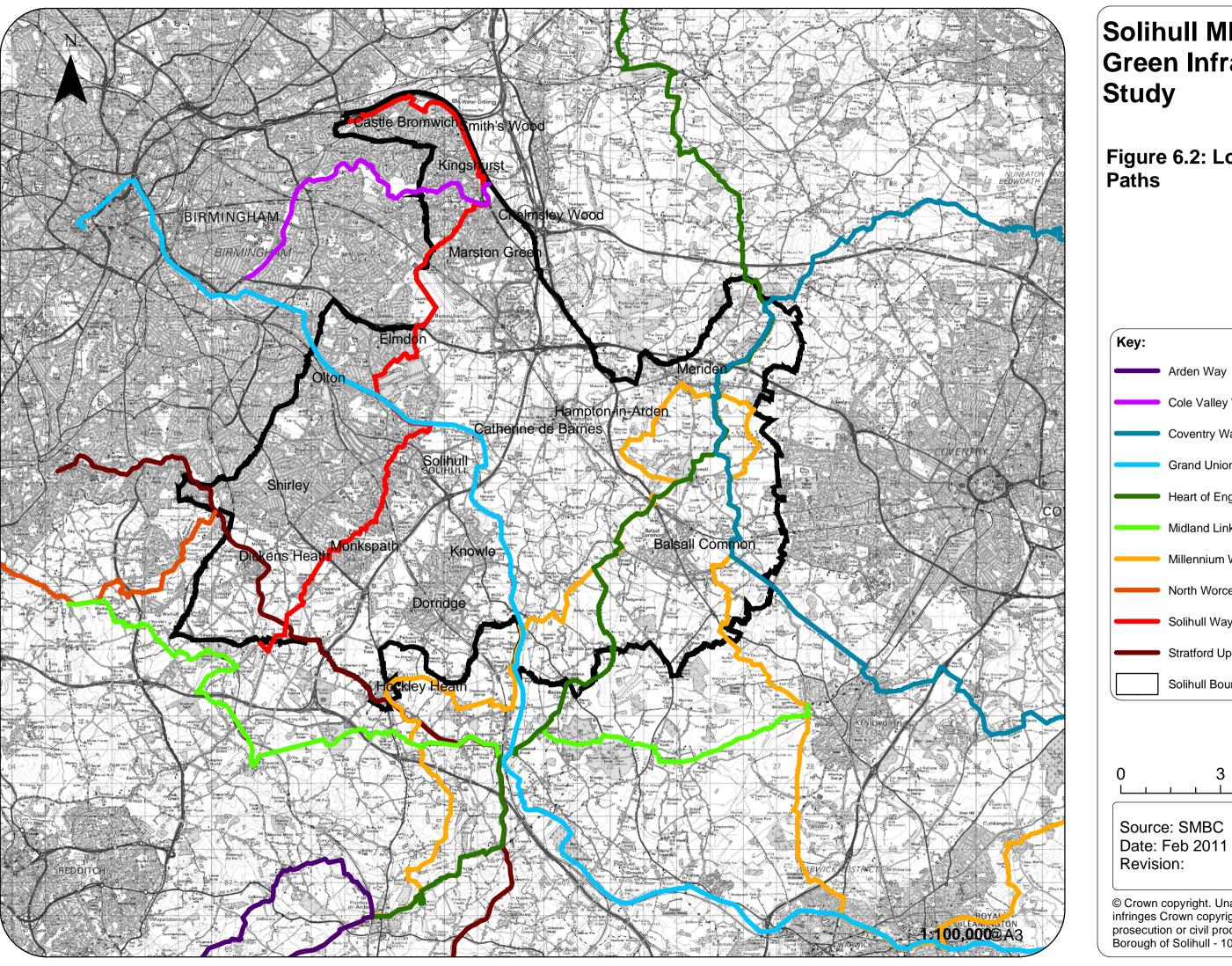
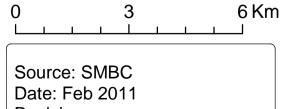


Figure 6.2: Long Distance





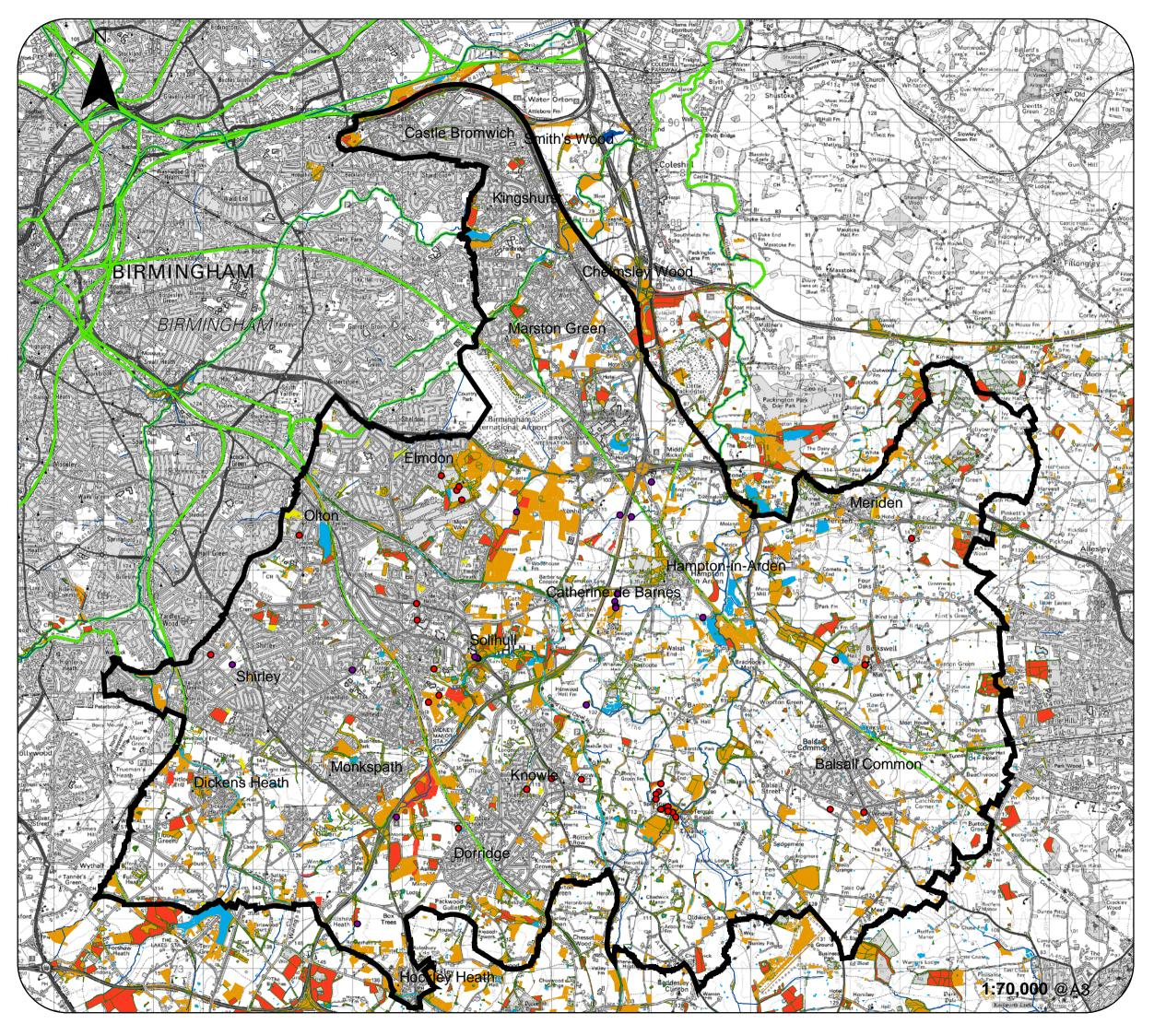



Figure 7.1: Ecosystem **Services - Provisioning Services (products)** 



Source: HBA 2011 Phase 1 data Ecorecord 2010 Natural England **SMBC** 

4 Km

Date: Nov 2011

Revision:

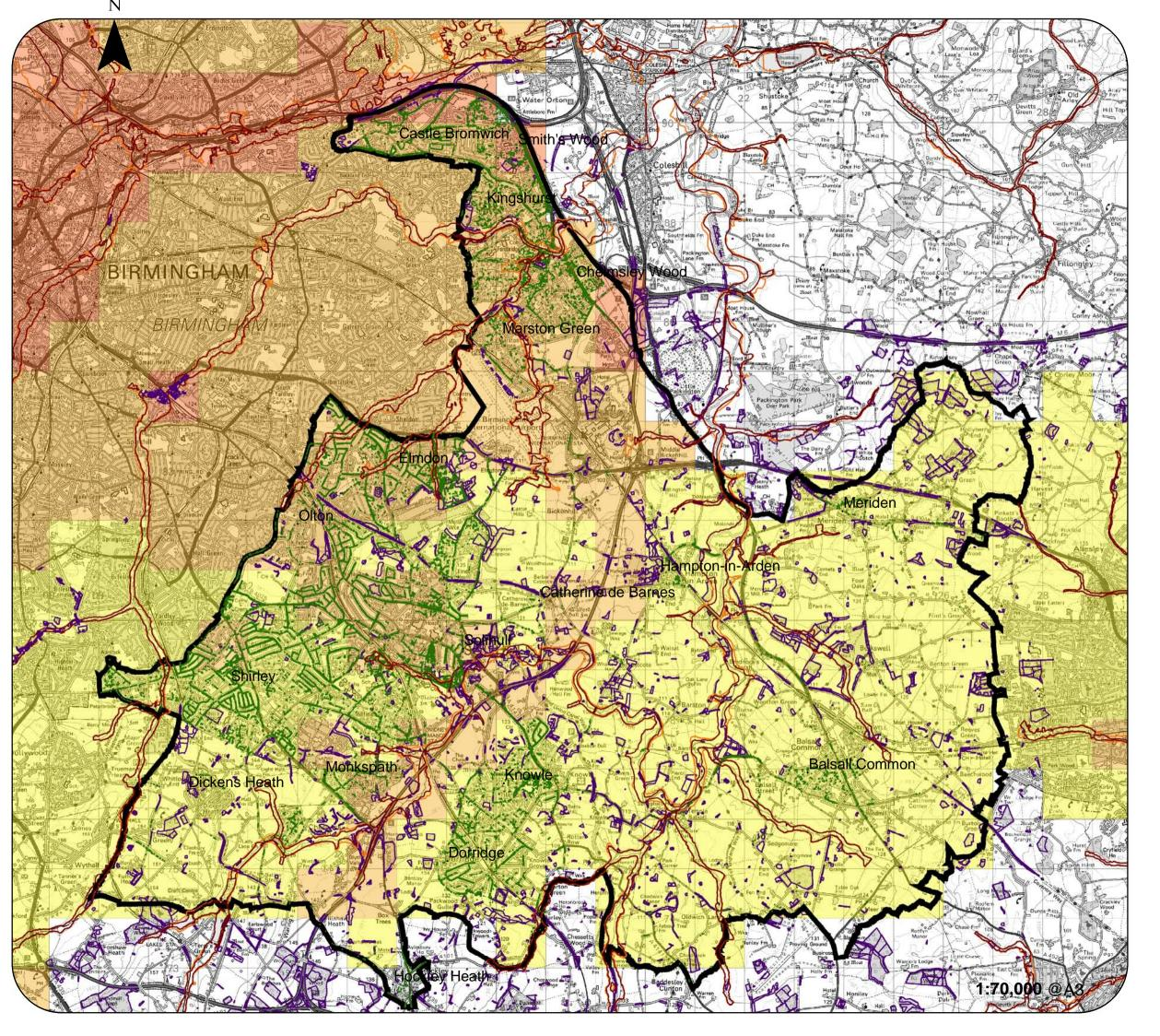



Figure 7.2: Ecosystem **Services - Regulating** Services (regulation of natural processes)



Source: NAEI 2009 **SMBC** Date: Nov 2011

Revision:

© Crown copyright. Unauthorised reproduction infringes Crown copyright and may lead to prosecution or civil proceedings. Metropolitan Borough of Solihull - 100023139 [2011]

4 Km

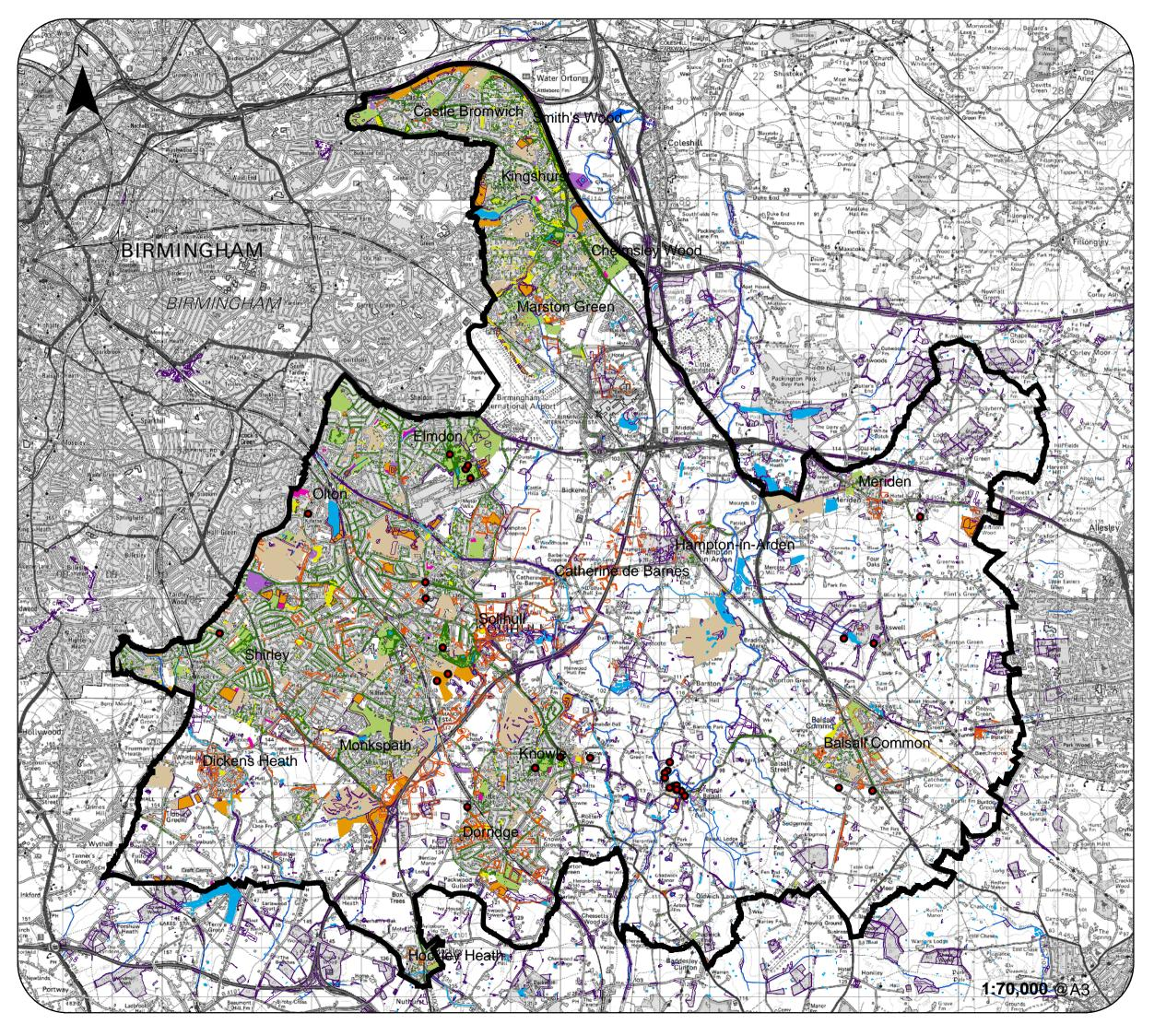



Figure 7.3: Ecosystem Services - Cultural



0 2 4 Km

Source: HBA 2011 Phase 1 data, Ecorecord 2010 data, SMBC, English Heritage, Natural England, Forestry Commission

Date: Nov 2011 Revision: