

Winter Service Plan

2018 / 2023

WINTER SERVICE PLAN 2018 / 2023

INDEX

Page No.	
1	Index
2	Introduction
4	Policy Statement
6	Plant and Vehicle Inventory
7	Conditions That Determine the Salting Procedure
8	Response and Treatment Times
9	Operational Decision Making Process
11	Winter Service Route Planning
13	Grit Bins
15	Information and Publicity
16	Continuous Improvement
Appendix 1	Gritting Routes
Appendix 2	Grit Bin Locations
Appendix 3	High Amenity Footways precautionary hand salting routes

INTRODUCTION

In England, weather is unpredictable and the occurrence of wintry conditions varies considerably through the season and from year to year. Generally severe conditions might reasonably be expected in December, January and February; are less likely in November and March and are possible but unlikely in October and April.

Operational winter maintenance periods need to be defined, to strike a balance between economy and an effective service. To plan resources regularly on the assumption of a long hard winter would be wasteful, but to do so on the assumption of a short, mild winter may lead to a deficient service at times.

Planning should be undertaken between these extremes, but with enough support at reasonable notice to react to unforeseen circumstances.

Put simply, resources should be directed:

- In the right way;
- In the right place; and
- At the right time.

Winter Maintenance comprises the treatment of the highway to:

- i) Prevent ice from forming (Precautionary salting);
- ii) Melt ice that has already formed (Post salting); and
- iii) Remove snow.

Winter Maintenance forms an integral part of the highway maintenance function and as a highway authority Solihull MBC spends in the region of £465,000 per year on salting and snow clearing operations. Most of this money is spent on salting, either pre-salting to prevent the build-up of ice, or post salting to disperse ice that has already formed.

Although there are times during a winter when a true emergency exists, occasioned by heavy or drifting snow, most winter maintenance operations can be planned in a systematic manner. The extent of this planning will be dependent upon the nature of each authority and the severity of its average winter.

This Plan sets out standards for the treatment of the Borough's roads under the varying conditions of ice and snow, and sets out a framework of good practice within which the winter maintenance operation is managed.

The standards set out in this Plan for snow and ice clearance reflect the recommendations contained in the Code of Practice for Highway Maintenance Management – "Well Managed Highway Infrastructure" published October 2016.

POLICY STATEMENT

In England and Wales Section 41 (1A) of the Highways Act 1980, revised by the introduction of Section 111 of the Railways and Transport Act 2003, places a duty on local councils to provide a winter service.

"in particular, a Highway Authority are under a duty to ensure, so far as is reasonably practicable, that safe passage along a highway is not endangered by snow or ice". The objective of the winter service operation within Solihull is, as far as reasonably possible, to maintain safe movement of vehicular traffic on the Strategic Network.

Nine gritting routes have been identified for both pre salting and snow clearing. The routes have been designed to ensure efficient route treatment of the network.

The Plan includes treatments to provide safe pedestrian routes in high amenity areas such as town centres and shopping areas.

The policy of the Council is to carry out gritting on our strategic highway network and 'Centro' bus routes where the service operates up to and including 30 minute intervals. When roads are removed from the 'Centro' bus routes, they will not be deleted from the approved routes as road users have become accustomed to these areas being gritted.

It is particularly important that both the policy and the operational plan for the Winter Service are developed within the wider context and the following issues have been considered:

- Treatment of facilities for walking and cycling.
- Treatment of facilities for public transport users.
- Treatment of transport interchanges.
- Treatment of "promoted" facilities.
- Extent of priority for emergency and other key facilities.
- Extent of priority for potentially vulnerable users.
- Other local circumstances.

The service standards adopted for this purpose are:

The Winter Service period runs from **mid-November to mid-March each year**, when the following standards apply (outside this period resources are available to respond to the occasional problem):

 All routes forming part of the Winter Service Plan will be gritted within 3 hours. Refer to route plan for detail of routes gritted.

- High Amenity Footways, comprising of the Town Centres of Solihull, Shirley, Knowle, Hobs Moat, Marston Green, Chelmsley Wood and Dorridge will be gritted by 8-00am, or as and when the prevailing weather conditions dictate.
- Other roads and other footways will be treated only in exceptional circumstances of severe weather.
- Salt bins are located on roads, which meet the calculated criteria of need described in the
 operational plan and at important centre such as schools, hospitals, railway stations and
 Council owned old peoples residential homes not sited on the treated highway.
- Pre salting operations will as far as possible be consistent for each occasion in accordance
 with the Code's advice. However, in times of freezing rain, sleet or snow the timing and
 process used may be varied by the Standby Officer to best deal with the prevailing difficult
 conditions.
- Where flooding occurs due to run off from fields in rural areas, road signs will be erected indicating water on the surface of the road.
- When third party requests are received, the Police will be given priority over other requests and all requests will need to be considered against the available resources.

PLANT AND VEHICLE INVENTORY

The plant and vehicles used in the Winter Service Operations include:

- 3 no. Dedicated Gritters 9m³ capacity.
- 4 no. Dedicated Gritters 6m³ capacity
- 2 no. Demountable Gritters and Bodies 5m³ capacity.
- 9 no. Snow ploughs (Mountable when required).
- 8 no. Handsalt Spreaders -52ltr capacity
- 1 no. Loading Shovel 1.5m³ capacity.

The contractor shall ensure that all equipment has been fully serviced and certified at least four-weeks prior to commencement of the winter period.

CONDITIONS THAT DETERMINE THE SALTING PROCEDURE

The following table sets out the action required in terms of salting dependent upon road and weather conditions:

ROAD CONDITIONS		Wet	Known Wet Patches	Dry	Pre-salted within the last 24 hours with no rain since
Road Surface	Precipitation				
Temperature	etc. <u>No Fog</u>				
May fall below	<u>No</u> Rain	1	2	6	6
Freezing	No Hoar frost				
	No Fog				
Expected to fall	No Rain	1	2	6	6
below freezing	No Hoar Frost				
Expected to fall	Expected Hoar	1	2 & 4	6	6
below freezing	frost				
	Expected Frost				
Expected to fall	Expected Rain	1	3	3	3
below freezing	Before Freezing				
Expected to fall	Expected Rain	1 &	1 & 4	4	4
below freezing	<u>During</u> Freezing	4			
Expected to fall	Possible Rain	4	5	5	5
below freezing	Possible Hoar				
	frost				
	Possible Fog				

Action

1	Salt early evening
2	Salt wet patches early evening
3	Salt after rain stops

4	Salt Early morning
5	Supervisor inspect early morning with crews standing in depot for instruction
6	No action

High Amenity Footways will be treated when road salting is carried out except where surface temperatures are expected to rise, and stay, above freezing by 5:00am.

RESPONSE AND TREATMENT TIMES

The response time is defined as the period between the instruction to treat the network being given, and when the vehicles have been loaded for salting and are due to leave the depot. This period should be no longer than **one hour**.

The treatment time is defined as the period between loaded vehicles leaving the depot and the completion of treatment on all routes.

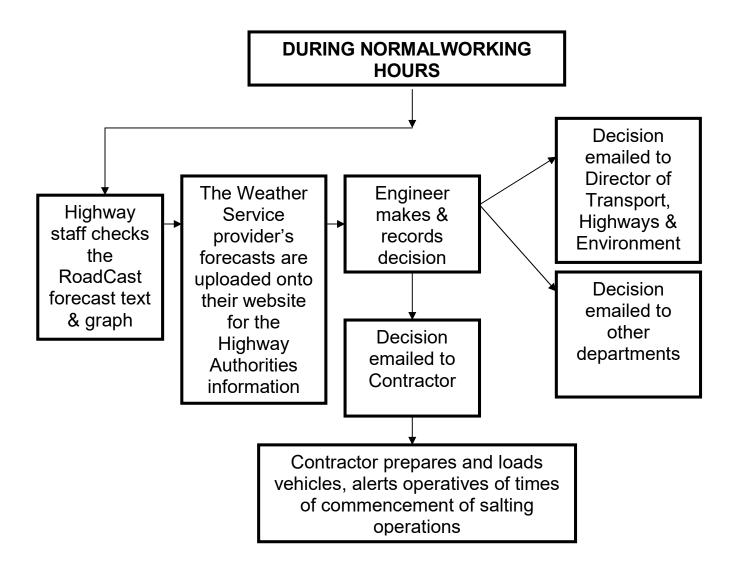
The times contained on the table below detail the maximum treatment times for various Winter Service treatments:

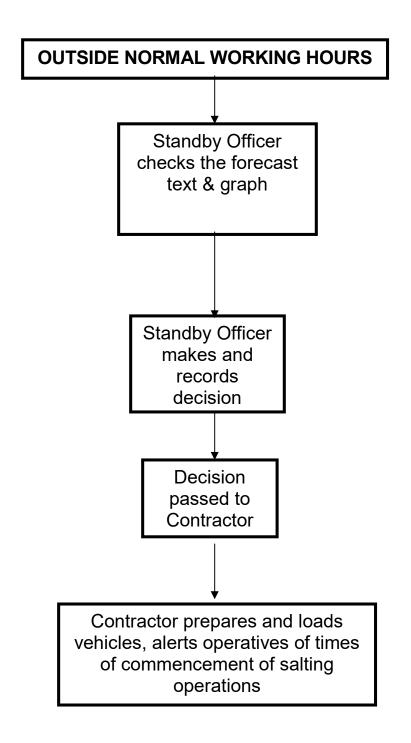
Salting Type	Coverage	Response Time	Treatment Time
Precautionary Gritting	All Routes	1 hour	3 hours
Footways (High amenity priority) before	As per	1 hour	3 hours
0800 hrs. Others as per plan	plan		
Post or Increased Spread Rate Gritting	All Routes	1 hour	3 hours
*Ploughing	All Routes	1 hour	3 hours
*Snow Clearing	All Routes	2 hours	6 hours
*Heavy Snow Clearing	All Routes	2 hours	24 hours

^{*}In the event of severe conditions, or snow ploughing conditions, the service will give priority to clearing principal / strategic roads.

OPERATIONAL DECISION MAKING PROCESS

Officers of Highway Services check the forecasts during normal working hours. The forecasts are supplied by Metdesk. A decision is then made based on the procedure detailed above. The decision is then communicated to the contractor, shown diagrammatically below.





WINTER SERVICE ROUTE PLANNING

Carriageways

In considering the Borough's Strategic Route Network, and Bus Routes, we have identified nine precautionary salting routes. These roads are salted each time winter conditions dictate.

During extreme conditions operations will be directed towards keeping the Principal and the Strategic Road Network open to traffic.

Route details are shown in Appendix 1.

Footways

Under normal winter maintenance operations (i.e. precautionary salts) footways are treated as follows:

 High Amenity Footways, comprising of the Town Centres of Solihull, Shirley, Knowle, Hobs Moat, Marston Green, Chelmsley Wood and Dorridge, will be gritted by 8-00am as per attached plans shown in Appendix 2.

However, when severe conditions are encountered and the **criteria detailed below is met then** treatment to footways will be carried out using the Strategic Highways Contract partner, and / or the Council's "StreetCare" partnership operatives. They are contracted by the Authority to "clear snow from specified areas, by applying grit and / or salt as instructed by the Highway Services Manager and when they are unable to undertake their normal duties".

"TRIGGERS" (FOR SEVERE CONDITIONS)

- 1. 100mm and over of deep undisturbed snow.
- 2. Severe climatic Conditions, where severe frosts, ice or light snow (less than 100mm deep) occur for long periods.

Footpaths will be categorised in the following priority:-

High Amenity Footways

The town centres of Solihull, Shirley, Knowle, Hobs Moat, Marston Green Chelmsley Wood and Dorridge.

Priority One Footways

These comprise of the Council's Town Centre **core** areas. They are Solihull, Shirley, Hobs Moat, Chelmsley Wood, Knowle, Dorridge, Balsall Common, Berkswell, Kingshurst, Smithswood, Castle Bromwich, Meriden, Hampton in Arden, Hockley Heath, Elmdon/Lyndon, and Marston Green. Footways on public highways which serve Bus Stations, Railway Stations, Schools and Hospitals will also be treated.

Priority Two Footways

These footways in this category consist of other commercial areas of the Borough subway / overbridge ramps.

Priority Three Footways

The footways in this category will receive reactive treatment during more severe wintry conditions and will consist of areas around council owned residential homes, Day Centres and senior citizens housing and is linked to the previous social inclusion section.

GRIT BINS

The Council locates Grit Bins as an aid to road safety. These will be sited off the treated Highway Network in locations where the criterion for grit bins is met. Bins will also be placed at accesses to important centres such as schools, hospitals, railway stations and older people' residential homes not sited on the treated Highway Network or having a grit bin placed based on the criteria for a bin Regular Winter Service analysis will identify locations where additional grit bins may be required; i.e. known "accident hotspots".

The grit bins shall be provided for the members of the public using their own spreading equipment; however the salt is not intended for use on private areas, except by the Emergency Services. For environmental reasons salt will not be deposited at the roadside without some form of containment. Grit Bin Locations can be found in appendix 3

Grit Bins: Site Assessment Criteria

The traffic groups are as defined below:

	Type of Road	<u>Definition</u>
1	Primary Road	A - classified roads
2	Town Centre	High amenity areas
3	Principal Road	Other A class roads
4	District Distributors	B – classified roads, bus and cycle routes and links to industrial areas from Traffic group 3
5	Residential Distributors	
6	Minor Residential Roads	cul-de-sac

Grit Bins: Site Assessment Forms

Road Name Name of Assessor Location Requested by Ward Date of Assessment 1. Gradient of a Carriageway a) Less than 1 in 30 Nil b) 1 in 15 to 1 in 29 40 c) Greater than 1 in 14 75 2. Carriageway Horizontal Alignment a) Sharp Bend 60 b) No Bend Nil 3. Close proximity (25m)and falling towards a) Heavily trafficked road (Groups 1,2,3) 90 b) Moderate (Group 4) 75 c) Lightly trafficked road (Group 5) 50 d) Lightly trafficked road (Group 6) 30 4. Traffic Density at Peak Times a) Heavy (Groups 1,2 & 3) 60 b) Moderate (Groups 4) 40 c) Light (Group 5) 20 d) Light (Group 6) Nil 5. Number of Premises for which only access (cul-de-sac)

a) Over 50	30
b) 20 – 50	20
c) 0 – 20	Nil

6. Disabled or elderly persons in Council or privately operated older persons' Residential homes are served and there is not an existing grit bin provided either privately or publicly

a) Yes 20 b) No Nil

Assessment Total	Grit Bin Approved	Yes/No
Score		

Approval Score to exceed 100

INFORMATION AND PUBLICITY

This document has been produced in consultation with the following key stakeholders who will also receive a copy of this document:

Chief Executive Cabinet Members Corporate Directors **Emergency Planning Officer** Director of Transport, Highway & Environmental Police AA and RAC Centro Ambulance Service Fire Service Freight Transport Association **National Exhibition Centre** Birmingham Airport Birmingham City Council Coventry C.C Warwickshire C.C Strategic Highways Contract Partner Amey (Maintenance Agent for the Highway Agency Areas 11 & 12)

Media Information

To provide information to the public, the winter weather service provider informs the media of the weather conditions likely to be expected especially any **severe** conditions that can be predicted through their normal forecasting procedures.

To ensure the community is made aware of the salting routes treated; a Borough map will be displayed in the following locations:

Libraries, Solihull Connect, Housing offices at Smiths Wood, Chelmsley, Kingshurst, Urban Traffic Control centre, Police Stations, Ambulance Stations, Fire Stations, public transport operators, motoring organisations, leisure centres, Social Care offices, Keepers Lodge, Sans Souci and other Information centres.

In addition the Council's web page has links to this plan and the public can browse information on the gritting routes for both roads and footways and the location of grit bins within the borough.

Prior to the winter service start date the plans will be distributed by the Neighbourhood Coordinators in their areas. Where there is a need to inform the road users of a change to the policy or other messages during the winter Maintenance Period, an approved press release will be distributed by the Communications team to both radio and local press and the Contact Centre, the Web pages will also be updated to reflect such changes. This will be monitored to ensure the message is being relayed regularly to ensure the majority of road users are aware of the message.

CONTINUOUS IMPROVEMENT

All aspects of the Winter Service Plan are reviewed throughout the winter season. Any new initiatives are identified and relevant changes to the service made.

Participation with the Highway Infrastructure Management Group will continue to be undertaken to ensure new developments and co-operation with other West Midlands Councils continues.

If you have any comments on this Winter Services Plan or want to contribute to developing this service then please contact:

Contact Centre

0121 704 6000

GRITTING ROUTE 1

N.B Ensure that <u>ALL</u> Roundabout are gritted. Traffic calmed roads must <u>NOT</u> be ploughed.

START: MOAT LANE DEPOT

Turn right & **GRIT** MOAT LANE
Turn right & **GRIT** LODE LANE

Ahead & GRIT HOBS MOAT ROAD
Ahead & GRIT HOBS MOAT ROAD
Turn left & TRAVEL A45 COVENTRY ROAD

Turn left & **GRIT** LYNDON ROAD
Turn left & **GRIT** MELTON AVENUE

Circuit & GRIT MELTON AVENUE /HOBS MOAT ROAD ISLAND

<u>Travel</u> MELTON AVENUE

Turn right & **TRAVEL** LYNDON ROAD (to COVENTRY ROAD)

Turn left & **TRAVEL** A45 COVENTRY ROAD (to ALDI SUPERMARKET)

Turn around & **TRAVEL** A45 COVENTRY ROAD (to T/LIGHTS HOBS MOAT ROAD)

Turn right & **GRIT** HOBS MOAT ROAD (to RBT CASTLE LANE)
Circuit & **GRIT** ISLAND AT HOBS MOAT RD/CASTLE LANE

Turn right & **GRIT** CASTLE LANE (to RBT)

Turn around & <u>TRAVEL</u> CASTLE LANE
Turn right & GRIT LODE LANE

Turn left & **GRIT** ROWOOD DRIVE (to DAMSON LANE)

Turn right & **TRAVEL** DAMSON LANE

Turn right & GRIT WALSGRAVE DRIVE
Turn left & TRAVEL ROWOOD DRIVE
Turn left & GRIT LODE LANE
Turn left & GRIT MOAT LANE

GRIT CORYNX LANE
YEW TREE LANE

Turn left & GRIT

Turn right & GRIT

Ahead & GRIT

Turn right & GRIT

AHEAD ROVER)

DAMSON PARKWAY (to RBT LAND ROVER)

DAMSON PARKWAY (to T/LIGHTS A45)

BIRMINGHAM FREEPORT COMPLEX

A45 COVENTRY ROAD (to B'HAM BDRY)

TRAVEL turn around

A45 COVENTRY ROAD (to SOLIHULL BDRY)

GRIT A45 COVENTRY ROAD (to STONEBRIDGE FLYOVER)

STOP GRITTING - TRAVEL A45 COVENTRY ROAD (to SHEPARDS LANE)

Turn left & **TRAVEL** SHEPARDS LANE

Turn right & <u>TRAVEL</u> MAXTOKE LANE (OVER NEW BRIDGE)
Turn left & **GRIT** BIRMINGHAM ROAD (and CIRCUIT of RBT)

Turn left & <u>GRIT</u> FILLONGLEY ROAD (to WCC BDRY)

TRAVEL turn around WALL HILL ROAD (to SOLIHULL BDRY)

GRIT FILLONGLEY ROAD

Turn left at Rbt & **GRIT** MAIN ROAD

Ahead at Rbt & **GRIT** BIRMINGHAM ROAD (to RBT COVENTRY RD)

Turn around at Rbt & <u>GRIT</u> BIRMINGHAM ROAD
Turn right at Rbt & <u>GRIT</u> SHOWELL LANE
Turn right & <u>GRIT</u> A45 SLIP ROAD

TRAVEL
A45 COVENTRY ROAD
Turn AROUND at Rbt
COVENTRY HILL HOTEL
A45 COVENTRY ROAD

Turn left & **GRIT** BIRMINGHAM ROAD (SLIP RD to MERIDEN)

Ahead & travel BIRMINGHAM ROAD

Ahead & GRIT MAIN ROAD

Ahead & **GRIT** BIRMINGHAM ROAD to A45 (INC SLIP ROAD)

Merge onto & **TRAVEL** A45 COVENTRY ROAD (to M42 RBT)

Ahead & **GRIT** A45 COVENTRY ROAD (from SLIP ROAD ONTO M42 RBT)

Turn left & GRIT DAMSON PARKWAY to RBT

Turn left & GRIT DAMSON PARKWAY
Ahead & GRIT YEW TREE LANE
Turn left & GRIT SOLIHULL BY PASS
Turn left & GRIT HAMPTON LANE

Circuit & **GRIT** ISLAND AT HAMPTON LANE/SOLIHULL ROAD

Ahead & **GRIT** SOLIHULL ROAD **GRIT** HIGH STREET

GRIT MERIDEN ROAD to RBT A452

Ahead at Rbt & **GRIT** HAMPTON LANE to RBT MERIDEN

Turn around & **GRIT** HAMPTON LANE to RBT A452 KENILWORTH RD

Ahead & <u>GRIT</u> MERIDEN ROAD <u>GRIT</u> HIGH STREET

GRIT SOLIHULL ROAD to RBT

Turn right & **GRIT** CATHERINE DE BARNES LANE

Circuit & **GRIT** CLOCK ISLAND
Exit & **GRIT** BICKENHILL LANE

Circuit & **GRIT** ISLAND BICKENHILL LANE/STATION WAY
Turn left & **GRIT** BICKENHILL LANE TOWARDS AIRPORT

Circuit & GRIT ISLAND BICKENHILL LANE

Ahead & GRIT BICKENHILL LANE

Circuit & **GRIT** ISLAND BICKENHILL LANE

Ahead & GRIT BICKENHILL LANE

Circuit & **GRIT** ISLAND BICKENHILL LANE/STARLEY WAY

Ahead & GRIT BICKENHILL PARKWAY

Circuit & GRIT ISLAND BICKENHILL PARKWAY

Ahead & GRIT BICKENHILL PARKWAY

Circuit & **GRIT** ISLAND BICKENHILL PARKWAY

Ahead & GRIT BICKENHILL PARKWAY

Circuit & **GRIT** NORTHWAY ISLAND/CHESTER ROAD

Ahead & GRIT BICKENHILL PARKWAY

Turn right at Rbt & GRIT BICKENHILL PARKWAY

Ahead & **GRIT** BICKENHILL LANE to CLOCK ISLAND

Ahead & **GRIT** CATHERINE DE BARNES LANE

Turn right at Rbt & GRIT

Turn right & GRIT

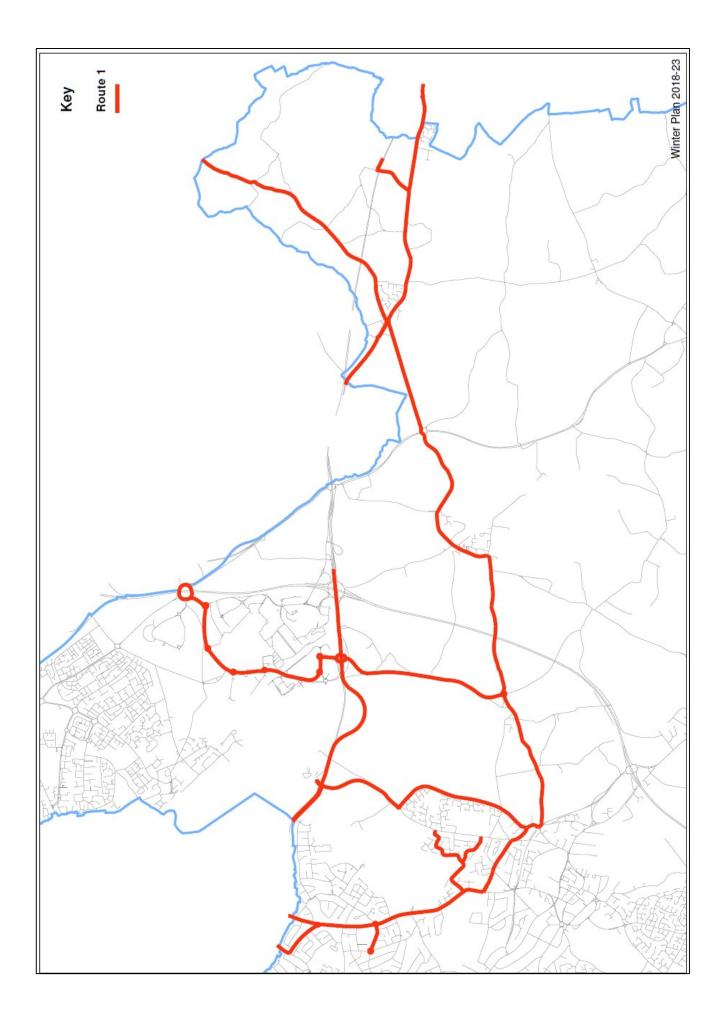
SOLIHULL BY PASS

Turn right & GRIT

Turn left & GRIT

Ahead & GRIT

CORYNX LANE



GRITTING ROUTE 2

N.B Ensure that <u>ALL</u> Roundabout are gritted.

Traffic calmed roads must NOT be ploughed.

START: MOAT LANE DEPOT

Turn left & travel MOAT LANE

TRAVEL CORYNX LANE

YEW TREE LANE

Turn left & travel DAMSON PARKWAY

Turn right & GRIT LUGTROUT LANE

Turn left & <u>travel</u> HAMPTON LANE (to RBT)

Turn left & travel CATHERINE DE BARNES LANE

Turn right & GRIT SHADOWBROOK LANE

Turn left & travel HIGH STREET

Turn left & GRIT OLD STATION ROAD

Turn **around** in gateway BOTTOM EXIT FROM WYCKHAM BLACKWELL OLD STATION ROAD BACK TO HIGH STREET

Turn left & <u>travel</u> MERIDEN ROAD
Turn left & <u>GRIT</u> DIDDINGTON LANE

Turn left & **GRIT** KENILWORTH ROAD (to RBT S/BRIDGE)
Circuit Rbt STONEBRIDGE RBT TOWARDS B/COMMON

GRIT KENILWORTH ROAD

Circuit & GRIT Rbt KENILWORTH ROAD TOWARDS B/COMMON

Ahead & GRIT KENILWORTH ROAD
Circuit & GRIT Rbt BRADNOCKS MARSH
Ahead & GRIT KENILWORTH ROAD

GRIT Rbt KENILWORTH ROAD (GEORGE IN THE TREE)

Left & GRIT HALLMEADOW ROAD

GRIT Rbt LAVENDER HALL LANE

GRIT HALLMEADOW ROAD

GRIT Rbt STATION ROAD

Return & GRIT

Ahead & GRIT

Turn left & GRIT

Ahead at Rbt and GRIT

Ahead at Rbt and GRIT

KENILWORTH ROAD

KENILWORTH ROAD

KENILWORTH ROAD

KENILWORTH ROAD

Turn right & **GRIT** MEER END ROAD (to WCC BDRY)

TRAVEL HOLLY END BUSINESS PARK ENTRANCE
Turn around & travel MEER END ROAD (to SOLIHULL BDRY)

GRIT MEER END ROAD

Turn left & **GRIT** KENILWORTH ROAD (to TRAFFIC LIGHTS)

Turn left & **GRIT** ALDER LANE

GRIT BALSALL STREET EAST

GRIT BALSALL STREET

GRIT KENILWORTH ROAD to KNOWLE

Turn left & GRIT
Turn left & GRIT
WILSONS ROAD
Turn right & GRIT
KENILWORTH ROAD
GRIT
BALSALL STREET

GRIT BALSALL STREET EAST

GRIT ALDER LANE

Turn left & **GRIT**Ahead at Rbt and **GRIT**Ahead at Rbt and **GRIT**Ahead at Rbt and **GRIT**Ahead at Rbt and **GRIT**KENILWORTH ROAD
KENILWORTH ROAD
KENILWORTH ROAD

Ahead at Rbt and **GRIT** KENILWORTH ROAD (to STONEBRIDGE RBT)

Ahead & Travel CHESTER ROAD

Filter left & **GRIT** CHESTER ROAD (inc DENBIGH FORK)

Circuit & GRIT RBT NEC ENTRANCE
Ahead & GRIT CHESTER ROAD
Circuit & GRIT Rbt CHESTER ROAD
Ahead & GRIT CHESTER ROAD

Circuit & GRIT Rbt CHESTER ROAD/MOOREND AVENUE

Right at Rbt and **GRIT** COLLECTOR ROAD

Circuit & **GRIT** Rbt COLLECTOR ROAD/BIRMINGHAM ROAD Ahead & **GRIT** COLLECTOR ROAD (to B'HAM BDRY)

Circuit Rbt return & <u>GRIT</u> COLLECTOR ROAD
Ahead at Rbt and <u>GRIT</u> COLLECTOR ROAD
Right at Rbt and <u>GRIT</u> CHESTER ROAD

Circuit & GRIT Rbt CHESTER ROAD/COOKS LANE

Ahead & **GRIT** CHESTER ROAD

Circuit & GRIT Rbt CHESTER ROAD/WINDWARD WAY

Ahead and **GRIT** CHESTER ROAD

Circuit & GRIT Rbt CHESTER ROAD/OVER GREEN DRIVE

Ahead & **GRIT** CHESTER ROAD

GRIT BRADFORD ROAD (to B'HAM BDRY)

NEWPORT ROAD RBT Travel turn around **BRADFORD ROAD GRIT CHESTER ROAD GRIT CHESTER ROAD** Ahead at Rbt and GRIT Ahead at Rbt and GRIT CHESTER ROAD **CHESTER ROAD** Ahead at Rbt and **GRIT** CHESTER ROAD Ahead at Rbt and GRIT **CHESTER ROAD** Ahead at Rbt and **GRIT** CHESTER ROAD Ahead at Rbt and GRIT

GRIT CHESTER ROAD (to END of SLIP ROAD) DENBIEGH FORK

Filter right & <u>Travel</u> CHESTER ROAD (to STONEBRIDGE RBT)

Ahead & Travel KENILWORTH ROAD to RBT

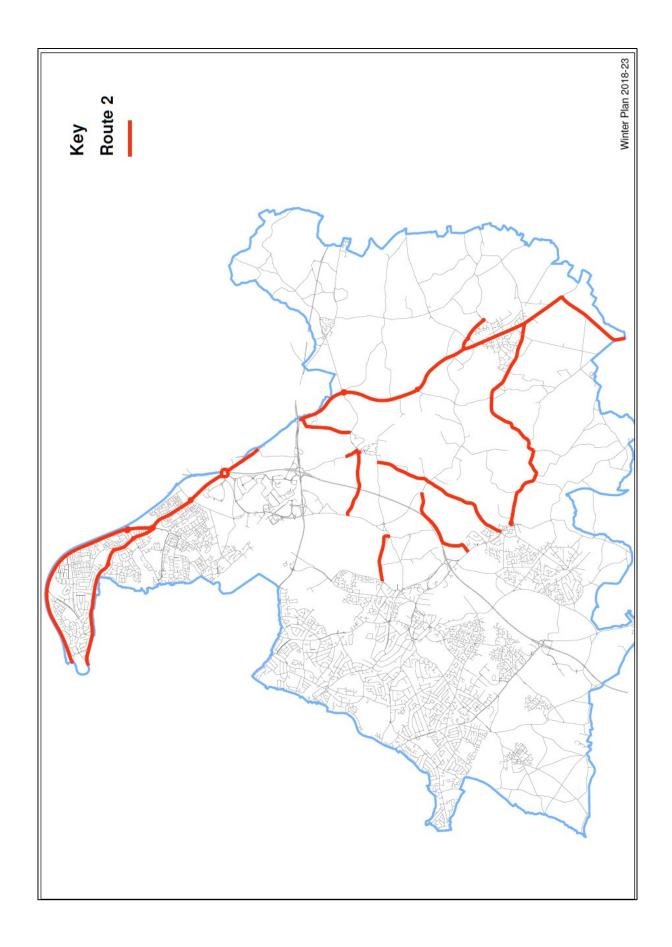
Turn right & <u>Travel</u> MERIDEN ROAD

TRAVEL HIGH STREET

SOLIHULL ROAD

Turn left & GRIT EASTCOTE LANE

GRIT KNOWLE ROAD
GRIT HAMPTON ROAD
Turn right & Travel WARWICK ROAD
Turn right & GRIT JACOBEAN LANE
Ahead & GRIT BARSTON LANE
Turn left & travel FRIDAY LANE



GRITTING ROUTE 3

N.B Ensure that ALL Roundabout are gritted.

Traffic calmed roads must **NOT** be ploughed.

START: MOAT LANE DEPOT

Turn left & travel MOAT LANE

Turn right & **GRIT** HERMITAGE ROAD

Turn left & travel LODE LANE

Turn right & **GRIT** SEVEN STAR ROAD
Turn right & **GRIT** WARWICK ROAD

Turn around & GRIT WARWICK ROAD Rbt OLTON BOULEVARD

GRIT WARWICK ROAD

Ahead & GRIT WARWICK ROAD to SOLIHULL TOWN CENTRE RBT

Ahead & GRIT WARWICK ROAD to WARWICK ROAD BUS CONTRAFLOW

Turn Left & GRIT WARWICK ROAD BUS CONTRAFLOW

Turn Left & GRIT LODE LANE

Turn Left & GRIT WARWICK ROAD

Turn Left & GRIT UNION ROAD to REAR ENTRANCE OF HOSPITAL

Turnaround & **GRIT** UNION ROAD

Turn Left & GRIT WARWICK ROAD to BRUETON AVENUE

Circuit Rbt & GRIT BRUETON RBT

GRIT SLIP ROAD to A41 SOLIHULL BYPASS

Ahead & GRIT SOLIHULL BYPASS to M42 RBT Circuit & GRIT M42 RBT to SOLIHULL BYPASS

Ahead & GRIT SOLIHULL BYPASS

Filter left & **GRIT** SLIP ROAD to BRUETON RBT

GRIT WARWICK ROAD to SEVEN STAR ROAD

Turn right & **GRIT** SEVEN STAR ROAD

Turn right & **GRIT** LODE LANE

Turn left & **GRIT** HOSPITAL COMPLEX (AS PER MAP)

Turn left & GRIT GROVE ROAD
Turn left & travel LODE LANE

Turn left & **GRIT** HOSPITAL ENTRANCE RBT & EXIT TO LODE LANE

Turn left & **GRIT** LODE LANE

Turn left & GRIT WARWICK ROAD BUS CONTRAFLOW

Ahead & GRIT POPLAR ROAD
Ahead & GRIT STATION ROAD

Circuit & GRIT STREETSBROOK RD/TOWN CENTRE Rbt

Ahead & GRIT STATION ROAD
Ahead & GRIT POPLAR ROAD
Turn Left & GRIT WARWICK ROAD

Turn Left & GRIT LODE LANE

Circuit & <u>travel</u> STREETSBROOK RD/TOWN CENTRE Rbt

TRAVEL LODE LANE

Ahead & travel LODE LANE

Turn right & TRAVEL HOSPITAL ENTRANCE RBT & EXIT TO LODE LANE

Turn left & GRIT LODE LANE

Circuit & GRIT WARWICK ROAD/LODE Rbt

GRIT LODE LANE

Turn right & GRIT SOLIHULL BYPASS
Ahead & GRIT SOLIHULL BYPASS

Circuit Rbt & travel M42 RBT / A4141 WARWICK ROAD

Ahead & **GRIT** A41 SOLIHULL BY PASS

Turn left & **GRIT** HAMPTON LANE
Turn right & **GRIT** WARWICK ROAD

Turn left & GRIT NEW ROAD SLIP ROAD

Ahead & <u>GRIT</u> NEW ROAD
Turn right & <u>GRIT</u> MANOR SQUARE

GRIT FOLLOW AROUND COUNCIL HOUSE

GRIT AROUND QUADRANGLE

GRIT EXIT VIA GATE TO MANOR SQUARE

Turn right & GRIT MANOR SQUARE

Turn right & GRIT CHURCH HILL ROAD

Cicuit & GRIT CHURCH HILL ROAD Rbt

Return & GRIT CHURCH HILL ROAD TOWARDS ST ALPHEGE CHURCH

Ahead & GRIT NEW ROAD to TRAFFIC LIGHTS

Turn right & GRIT WARWICK ROAD
Turn left & GRIT HAMPTON LANE
Turn left & GRIT SCHOOL LANE
GRIT GROVE ROAD
Turn right & GRIT LODE LANE

Turn left & GRIT

Turn right & travel

Turn left & GRIT

BURYFIELD ROAD

WARWICK ROAD

Turn left & GRIT

BROAD OAKS ROAD

Turn right & **GRIT** STREETSBROOK ROAD to Rbt

Circuit & GRIT Rbt STREETSBROOK ROAD/ST. BERNARDS ROAD

Ahead & <u>GRIT</u> STREETSBROOK ROAD
Turn right & <u>GRIT</u> REDSTONE FARM ROAD

GRIT GOSPEL LANE to SEVERNE ROAD

Turn around & **GRIT** GOSPEL LANE

GRITREDSTONE FARM ROADTurn left & GRITSTREETSBROOK ROAD

Circuit & GRIT STREETSBROOK RD/TOWN CENTRE Rbt

EXIT & GRIT PRINCES WAY
Turn left & GRIT HOMER ROAD

Circuit & GRIT HOMER ROAD/PRINCES WAY Rbt

GRIT PRINCES WAY

Turn left & travel MONKSPATH HALL ROAD

Turn left & GRIT MONKSPATH HALL ROAD CAR PARK

Turn right & travel MONKSPATH HALL ROAD

Turn left & GRIT PRINCES WAY
At Rbt turn 4th exit & travel STATION ROAD
Turn right & GRIT HERBERT ROAD

Turn left & GRIT HOMER ROAD

Turn right & GRIT STREETSBROOK RD/TOWN CENTRE Rbt

GRITPRINCES WAYCircuit RbtPRINCES WAYGRITHOMER ROADTurn left & GRITPRINCES WAYCircuit RbtPRINCES WAYGRITPRINCES WAY

Turn left at Rbt & GRIT

BLOSSOMFIELD ROAD
BLOSSOMFIELD ROAD
Ahead & GRIT

MARSHALL LAKE ROAD
Circuit & GRIT

MARSHALL LAKE ROAD
MARSHALL LAKE ROAD
Circuit & GRIT

MARSHALL LAKE ROAD

Turn left & GRIT STRATFORD ROAD
GRIT STRATFORD ROAD

Circuit & GRIT Rbt STRATFORD ROAD/CRANMORE BOULEVARD

GRIT STRATFORD ROAD

Circuit & **GRIT** Rbt STRATFORD ROAD/DOG KENNEL LANE

GRIT STRATFORD ROAD

Circuit & **GRIT** Rbt STRATFORD ROAD/MONKSPATH HALL ROAD

GRIT STRATFORD ROAD

Circuit & **GRIT** Rbt STRATFORD ROAD/TESCO

GRIT STRATFORD ROAD

Circuit & GRIT X 2

Ahead & GRIT

Circuit & GRIT

STRATFORD ROAD (TOWARDS H/HEATH)

STRATFORD ROAD/BOX TREES ROAD

Ahead & **GRIT** STRATFORD ROAD to BDRY (HOCKLEY HEATH)

TRAVEL STRATFORD ROAD to ROYAL OAK

Turn around & travel STRATFORD ROAD to BDRY

Ahead & **GRIT** STRATFORD ROAD Ahead & **GRIT** STRATFORD ROAD

Ahead & GRIT M42 RBT TO STRATFORD ROAD

Ahead & GRIT STRATFORD ROAD
Ahead & GRIT STRATFORD ROAD
Ahead & GRIT STRATFORD ROAD

Circuit & **GRIT** Rbt STRATFORD ROAD/MARSHALL LAKE ROAD

Ahead & GRIT STRATFORD ROAD

Circuit & GRIT Rbt STRATFORD ROAD/SAINSBURY RBT

Ahead & GRIT STRATFORD ROAD

Circuit & GRIT Rbt STRATFORD ROAD/UNION ROAD

Ahead & GRIT STRATFORD ROAD

Circuit & **GRIT** Rbt STRATFORD ROAD/ASDA RBT Ahead & **GRIT** STRATFORD ROAD to BHAM BDRY

Turn around & <u>GRIT</u> STRATFORD ROAD

Turn left & <u>GRIT</u> MARSHALL LAKE ROAD

Ahead & **GRIT** BLOSSOMFIELD ROAD

Ahead & GRIT LODE LANE

Turn left & **GRIT** WARWICK ROAD
Turn left & **GRIT** ASHLEIGH ROAD

Ahead & **GRIT** STATION APPROACH to BLOSSOMFIELD ROAD

Turn left & GRIT

Circuit Rbt & return

BLOSSOMFIELD ROAD

BLOSSOMFIELD ROAD

Turn right & GRIT

STATION APPROACH

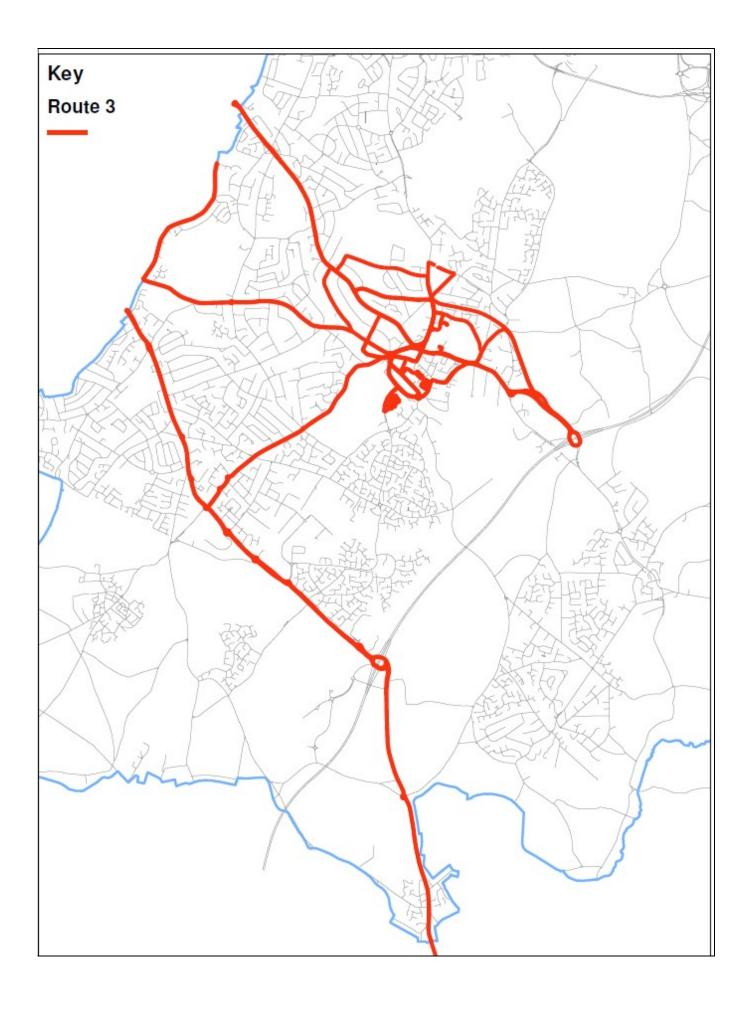
Ahead & **GRIT** STATION APPROACH to STREETSBROOK ROAD

Turn left & GRIT LODE LANE
Ahead & GRIT LODE LANE
Turn right & GRIT MOAT LANE

AND M42 ROUNDABOUTS. INCLUDE ALL SLIP ROADS ON APPROACHES ESPECIALLY BLYTHE VALLEY/

M42 SLIP FROM TRAFFIC SIGNALS AS HIGHLIGHTED ON PLAN.

^{***}A34 SRATFORD ROAD, M42/TESCO/BYLTHE VALLY INTERCHANGE ENSURE DOUBLE CIRCUIT OF TESCO



GRITTING ROUTE 4

N.B Ensure that ALL Roundabout are gritted. Traffic calmed roads must NOT be ploughed.

START: MOAT LANE DEPOT

Turn left & travel

Turn left & travel

MOAT LANE Turn left & **travel** CORYNX LANE **TRAVEL** YEW TREE LANE **TRAVEL** DAMSON PARKWAY Turn right & travel SOLIHULL BY PASS Turn left & travel HAMPTON LANE Turn left & travel FRIDAY LANE Turn right at Rbt & **GRIT** BARSTON LANE Turn left & GRIT **KNOWLE ROAD** Turn right & GRIT **BARSTON LANE** Turn left & GRIT **WOOTON LANE** Ahead & GRIT

BRADNOCKS MARSH LANE

Turn left & GRIT

BARSTON LANE Ahead & GRIT around Godcake BARSTON LANE **GRIT BALSALL STREET** Turn right & travel

FEN END ROAD WEST Turn left & GRIT FEN END ROAD Ahead & GRIT **HONILEY ROAD** Ahead & GRIT Turn left & travel MEER END ROAD TABLE OAK LANE Turn left & GRIT HOLLY LANE Turn right & **GRIT**

GIPSY LANE Ahead & GRIT KENILWORTH ROAD

STATION ROAD TO NEW LOW BRIDGE Turn right & GRIT

******* WARNING************** DO NOT ATTEMPT TO GO UNDER LOW BRIDGE

KENILWORTH ROAD

STATION ROAD Turn around & GRIT STATION ROAD Ahead at Rbt & GRIT STATION ROAD Ahead at Rbt & GRIT BALSALL STREET Turn right & **travel** NEEDLERS END LANE Turn right & **GRIT**

STATION ROAD Turn left & **travel**

KEMPS GREEN ROAD Turn right & GRIT KEMPS GREEN ROAD Turn left & GRIT

Turn left & **GRIT** WILTON ROAD
Turn right & **GRIT** ASBURY ROAD

Turn right & GRIT

Turn left & GRIT

STONETON CRESCENT

Ahead & <u>Travel</u> KEMPS GREEN ROAD TO ASBURY ROAD

Ahead & **GRIT** KEMPS GREEN ROAD
Turn left & **travel** BALSALL STREET EAST

TRAVEL
Ahead & GRIT
KELSEY LANE
WASTE LANE
Turn right & GRIT
Turn right & GRIT
CROMWELL LANE

Ahead & GRIT CROMWELL LANE
Ahead & GRIT HOB LANE

Turn right & GRIT

Turn right & travel

Turn left & travel

WINDMILL LANE

WASTE LANE

HODGETTS LANE

Turn left & **GRIT** TRUGGIST LANE TO NEW LOW BRIDGE

Turn around & TRAVEL
Turn right & GRIT
Turn left at Rbt & GRIT
Turn around at boundary & travel
Turn right at Rbt & GRIT
Turn right at Rbt & GRIT
Turn right at Rbt & GRIT
SPENCERS LANE
SPENCERS LANE

Turn left & GRIT

DUGGINS LANE

Turn right & GRIT

Turn around at boundary & travel DUGGINS LANE (JNC NAILCOTE AVENUE)

Ahead & GRIT SPENCERS LANE
GRIT MERIDEN ROAD
GRIT BERKSWELL ROAD

Turn left & <u>travel</u>

Turn left at Rbt & <u>travel</u>

Turn left at Rbt & <u>GRIT</u>

MAIN ROAD

HAMPTON LANE

CORNETS END LANE

Ahead & GRIT BACK LANE
Turn left & GRIT BROAD LANE

Turn around at **boundary** BROAD LANE (ENT TO MASSEY FERGUSON)

GRIT BROAD LANE

Turn left & **GRIT** BENTON GREEN LANE

Turn right & <u>travel</u>

Turn around at Rbt & <u>travel</u>

TANNERS LANE
TANNERS LANE

Turn around at Rbt & <u>travel</u>

Turn left & <u>travel</u>

Turn left & <u>GRIT</u>

TANNERS LANE

BENTON GREEN LANE

COVENTRY ROAD

Turn left & GRIT

Ahead & GRIT

Ahead & GRIT

LAVENDER HALL LANE

LAVENDER HALL LANE

LAVENDER HALL LANE

LAVENDER HALL LANE

KENILWORTH ROAD

KENILWORTH ROAD

Turn right & GRIT

Slip to PARK LANE

Ahead & GRIT

Turn right & <u>travel</u>
Turn right & <u>travel</u>
Turn right & <u>travel</u>

Turn left at Rbt & travel

Turn right & GRIT
Turn left & GRIT
Ahead & GRIT
Turn left & GRIT
Turn around

<u>GRIT</u>

Turn left & travel

TRAVEL

PARK LANE

LAVENDER HALL LANE
HALL MEADOW ROAD
KENILWORTH ROAD to Rbt

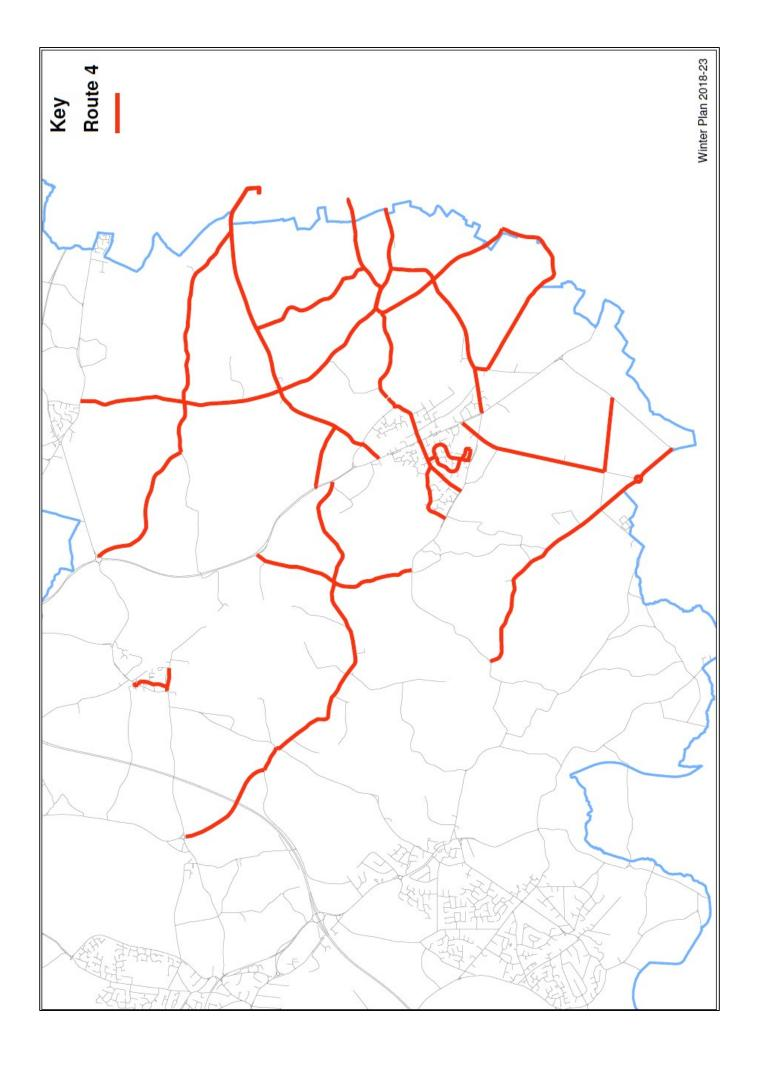
MERIDEN ROAD

SHADOWBROOK LANE (BUS TERMINUS) SHADOWBROOK LANE (TO MEMORIAL)

FENTHAM ROAD MARSH LANE

MARSH LANE (JNC PEEL CLOSE)

MARSH LANE SOLIHULL ROAD HAMPTON LANE



GRITTING ROUTE 5

N.B Ensure that ALL Roundabout are gritted.

Traffic calmed roads must NOT be ploughed.

START: MOAT LANE DEPOT

Turn left & travel MOAT LANE

TRAVEL CORYNX LANE

YEW TREE LANE

Turn right & travel YEW TREE LANE

Turn left & travel SOLIHULL BY PASS

Turn left & travel M42 MOTORWAY to JUNCTION 6

Turn left & **GRIT** OFF SLIP ROAD ONTO A45 BIRMINGHAM BOUND

TRAVELA45 COVENTRY ROADGRITOFF RAMP CLOCK RBT

GRIT ON RAMP A45

TRAVEL A45 COVENTRY ROAD

Turn right & turn around FREEPORT

Turn left & <u>travel</u> A45 COVENTRY ROAD **GRIT** OFF RAMP CLOCK RBT

Turn left & travel
Turn left & travel
Turn left & travel
Ahead & travel
Turn around & travel
Ahead & travel
Ahead & travel
Ahead & travel
BICKENHILL LANE
RBT NEC HOUSE
BICKENHILL LANE

Turn left & GRIT STATION WAY (INTERNATIONAL STATION)

Turn into & **GRIT** SHORT STAY CAR PARK (SEE MAP)

Turn left & GRIT STATION WAY
Ahead & GRIT STATION WAY

Turn around RBT BICKENHILL LANE

Ahead & GRIT STATION WAY
Ahead & GRIT STATION WAY
Turn around & GRIT STATION WAY
Ahead & GRIT STATION WAY
Turn left & GRIT BICKENHILL LANE

Turn left & **GRIT** ON RAMP A45 COVENTRY ROAD

GRIT A45 COVENTRY ROAD OFF RAMP M42 RBT

Circuit & GRIT M42 RBT

GRIT ON RAMP A45 COVENTRY ROAD COVENTRY BOUND

GRIT A45 COVENTRY ROAD

GRIT OFF RAMP STONEBRIDGE RBT

GRIT ON RAMP A45 COVENTRY ROAD COVENTRY BOUND

TRAVEL A45 COVENTRY ROAD

Turn left & travel SHEPARDS LANE

Turn right & **travel** MAXSTOKE LANE OVER NEW BRIDGE

Turn right & <u>travel</u> BIRMINGHAM ROAD

Merge onto & <u>travel</u> A45 COVENTRY ROAD

GRIT OFF RAMP STONEBRIDGE RBT

GRIT ON RAMP A45 COVENTRY ROAD BIRMINGHAM BOUND

TRAVELA45 COVENTRY ROADGRITOFF RAMP TO M42 RBT

GRIT ON RAMP A45 COVENTRY ROAD BIRMINGHAM BOUND

TRAVEL A45 COVENTRY ROAD

GRIT NEW SLIP ROAD TO AIRPORT

GRIT & circuit BIRD ISLAND

GRIT NEW SLIP ROAD ONTO A45 **TRAVEL** A45 COVENTRY ROAD

Circuit & <u>travel</u> M42 RBT

GRIT ON RAMP A45

TRAVEL A45 COVENTRY ROAD

GRIT OFF RAMP A45 TO CLOCK ISLAND

TRAVEL CLOCK RBT

TRAVEL ON RAMP A45 COVENTRY BOUND

TRAVEL A45 COVENTRY ROAD(EB) COVENTRY BOUND

TRAVEL ON RAMP M42 ISLAND

GRIT OFF SLIP ROAD TO MIDDLE BICKENHILL LANE

Turn left & GRIT EASTWAY TO PENDICO WAY

T/around & **GRIT** EASTWAY TO A45 **TRAVEL** A45 COVENTRY ROAD

TRAVEL SLIP ROAD STONEBRIDGE ISLAND

Cicuit & TRAVEL STONEBRIDGE RBT
TRAVEL ON RAMP A45 (WB)
Bear left & GRIT A45 OLD SECTION
Turn left & GRIT EASTWAY LOOP

Turn left & TRAVEL EASTWAY

Turn left & GRIT PENDIGO WAY

Turn left & GRIT SOUTHWAY

Turn left & GRIT SLIP ROAD TO M42
TRAVEL M42 MOTORWAY

EXIT Motorway WORKS UNIT SLIP ROAD

TRAVEL SLIP ROAD (*UNLOCK GATES*)

Turn right & GRIT COLESHILL HEATH ROAD
Ahead at Rbt COLESHILL HEATH ROAD
TRAVEL COLESHILL HEATH ROAD

Turn right & GRIT BICKENHILL ROAD
GRIT STATION ROAD
Ahead at Rbt & GRIT STATION ROAD
GRIT STATION ROAD
STATION ROAD

Turn left at Rbt & **GRIT** STATION APPROACHES BUS TERMINUS

Ahead at Rbt & GRIT HOLLY LANE

Turn around at **boundary** HOLLY LANE/BELL LANE

HOLLY LANE

<u>GRIT</u>

STATION ROAD Turn left at Rbt & GRIT STATION ROAD Ahead at Rbt & GRIT **ELMDON ROAD** Turn right & GRIT **ELMDON ROAD** Circuit Rbt & GRIT Rbt **ELMDON ROAD GRIT ELMDON LANE** Turn right & GRIT LAND LANE Turn right & GRIT LAND LANE Ahead & GRIT

Ahead & **GRIT** COLESHILL ROAD

Turn left & <u>travel</u> COLESHILL HEATH ROAD

Turn left & travel

Turn left & GRIT

Turn right & GRIT

MOOREND AVENUE

Circuit & GRIT Rbt PINE SQUARE

Return & **GRIT** MOOREND AVENUE

GRIT ALCOTT LANE

Circuit & **GRIT** Rbt STATION ROAD RBT

TRAVEL ALCOTT LANE

TRAVEL
Turn right at Rbt & GRIT
Turn right & travel
Turn left & GRIT
Turn left & travel

Turn right & GRIT

Turn right and travel

Ahead and travel

Turn right and travel

Turn right and travel

Turn right and travel

Turn left & travel

Ahead and GRIT

COLESHILL HEATH ROAD

BICKENHILL PARKWAY

BICKENHILL LANE

A45 COVENTRY ROAD

DAMSON PARKWAY

DAMSON LANE

Turn left & **GRIT** WHERRETS WELL LANE

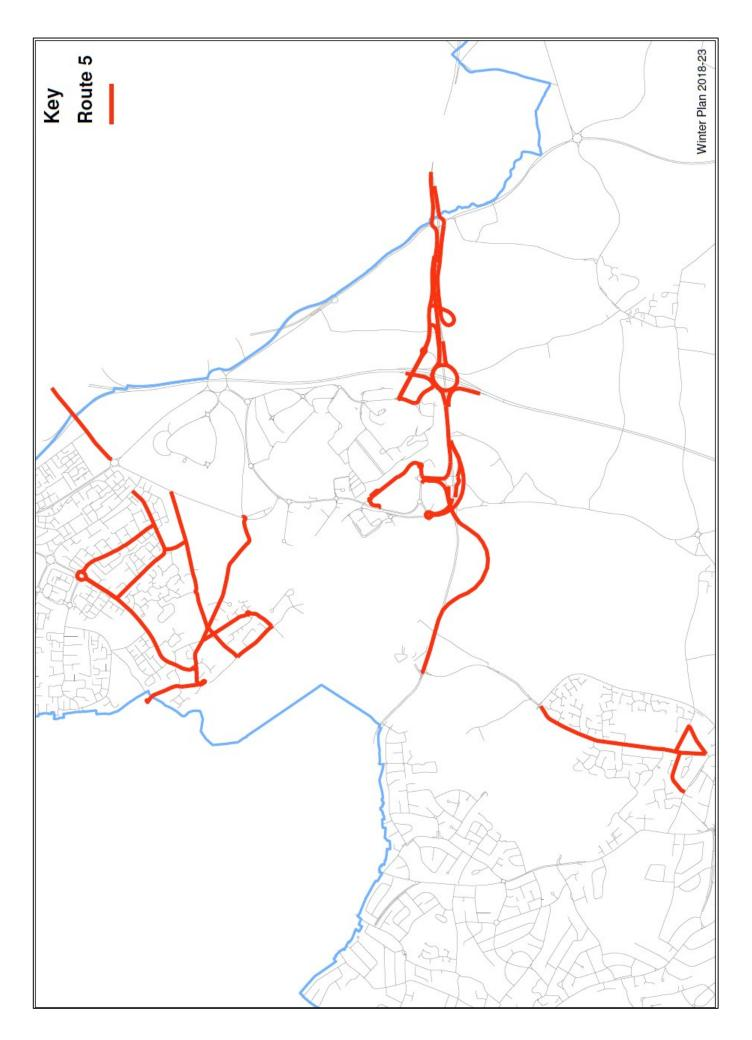
Turn left & GRIT

Turn left & travel

Turn right & GRIT

Turn right & Turn right & CORYNX LANE

Turn right & Turn right &



N.B Ensure that ALL Roundabout are gritted.

Travel

Traffic calmed roads must NOT be ploughed.

START: MOAT LANE DEPOT

MOAT LANE Turn left & travel **ALSTON ROAD** Turn left & travel Turn left & travel DAMSON LANE DAMSON PARKWAY

Ahead & travel

A45 COVENTRY ROAD to CLOCK ISLAND Turn right & travel

Filter left & GRIT SLIP ROAD off A45 COVENTRY ROAD to AIRPORT WAY

Ahead & GRIT **BICKENHILL LANE** AIRPORT WAY Left at Rbt & GRIT

AIRPORT WAY ISLAND Circuit & travel

AIRPORT WAY **GRIT BICKENHILL LANE** Turn left & travel STARLEY WAY Turn left & GRIT STARLEY WAY Circuit & GRIT Rbt STARLEY WAY

BICKENHILL PARKWAY Turn left & travel COLESHILL HEATH R Turn left & GRIT **CHELMSLEY ROAD** Turn left & GRIT

CHELMSLEY ROAD/MOOREND Rbt Circuit & GRIT Rbt

CHELMSLEY ROAD Ahead & GRIT **CHELMSLEY ROAD** Ahead at Rbt & GRIT

CHELMSLEY ROAD/COOKS LANE Circuit & GRIT Rbt

CHELMSLEY ROAD to MOOREND AVENUE Ahead & GRIT

CHELMSLEY ROAD Ahead at Rbt & travel YORKMINSTER DRIVE Turn left & travel

PIKE DRIVE Turn left & GRIT **DUNSTER ROAD** Ahead & GRIT **CRAIG CROFT** Turn right & **GRIT** POMEROY WAY Ahead & GRIT Turn left & GRIT **HEDINGHAM GROVE CHESTER ROAD** Turn right & travel

CHESTER ROAD/COLESHILL HEATH ROAD RBT Circuit & travel rbt

Return & travel CHESTER ROAD **HEDINGHAM GROVE** Turn left & GRIT Turn left & GRIT CARISBROOKE AVENUE CHELMSLEY ROAD Turn left & travel

COLESHILL HEATH ROAD Turn left & GRIT **COLESHILL HEATH ROAD** Ahead at Rbt & travel

Turn left & GRIT YORKMINSTER DRIVE
Turn right & travel CHELMSLEY ROAD

Turn left & GRIT MOOREND AVENUE to PINE SQUARE

Turn right & **GRIT** BOSWORTH DRIVE to BDRY

BOSWORTH DRIVE Turn around & travel CHAPELHOUSE ROAD Turn right & GRIT **GLOUCESTER WAY** Turn right & GRIT **GLOUCESTER WAY** Turn around & travel Turn right & GRIT CHAPELHOUSE ROAD **BOSWORTH DRIVE** Turn right & travel CHELMSLEY CIRCLE Turn left & GRIT CHELMSLEY ROAD Turn left & travel CEOLMUND CRESCENT Turn left & GRIT

Bear right & GRIT STEPHENSON DRIVE
Bear right & GRIT CEOLMUND CRESCENT

Turn right at Rbt & **GRIT** CHELMSLEY ROAD

Turn right at Rbt (4TH EXIT)& **GRIT** CHELMSELY CIRCLE

Turn left & GRIT MOOREND AVENUE TO CHELMSLEY ROAD

Ahead & GRIT MOOREND AVENUE
Ahead & travel COLLECTOR ROAD
Turn left & GRIT BIRMINGHAM ROAD

Ahead & GRIT

Turn left & GRIT

Turn left & GRIT

Turn left & GRIT

COOKS LANE

FORTH DRIVE

CHESTER ROAD

Turn left & **GRIT** COOKS LANE to BDRY

Turn around & **GRIT** COOKS LANE

Turn left & GRIT FORDBRIDGE ROAD to END

Turn around & travel FORDBRIDGE ROAD

Turn left & GRIT
Turn left & GRIT
MARSTON DRIVE
Turn right & GRIT
OVERGREEN DRIVE
SILVERBIRCH ROAD
Circuit & GRIT
Ahead & GRIT
SILVERBIRCH ROAD to BDRY

Turn Around & <u>travel</u>

Turn left & <u>GRIT</u>

Turn right & <u>travel</u>

SILVER BIRCH ROAD

OVERGREEN DRIVE

CHESTER ROAD

Turn left & **GRIT** ACCESS ROAD TO WINDWARD WAY

Turn left & GRIT

Turn right & GRIT

ARRAN WAY

Turn right & GRIT

AUCKLAND DRIVE

Turn left & GRIT ACCESS ROAD TO A452 RBT

Turn around at Rbt & GRIT ACCESS ROAD TO WINDWARD WAY

Turn left & **GRIT** WINDWARD WAY

Turn left & GRIT ACCESS ROAD to CHESTER ROAD

Turn around & travel ACCESS ROAD TO WINDWARD WAY

Turn left & <u>travel</u> WINDWARD WAY
Turn right & <u>travel</u> ARRAN WAY

2 CIRCUITS

Turn left & GRIT AUCKLAND DRIVE
Ahead & GRIT GREEN LANE

Turn left & GRIT HURST LANE NORTH Ahead & GRIT HURST LANE to BDRY

Turn around & travel HURST LANE (BROWNFIELD ROAD)

Turn right & travel CHESTER ROAD

Turn left & **GRIT** BUCKINGHAM ROAD to RBT

GRITBUCKINGHAM ROADTurn left & GRITWINDWARD WAY

Turn left & **travel**GREEN LANE

Turn right & GRIT LANCHESTER WAY (INC BUS TERMINAL)

Turn right & travel AUCKLAND DRIVE

Ahead & travel GREEN LANE to HURST LANE NORTH

Ahead & GRIT GREEN LANE

Turn left & GRIT WATER ORTON ROAD

Turn left & GRIT OLD CROFT LANE

Turn right & travel BRADFORD ROAD

Turn right & GRIT THE GREEN

Turn right & <u>travel</u> WATER ORTON ROAD
Turn right & **GRIT** CHESTER ROAD

Turn left & travel

Turn left & GRIT

SPRINGFIELD ROAD

Turn left & **GRIT** MARLBOROUGH ROAD to HURST LANE NORTH

Turn left & travel

Turn left & GRIT

Turn right & GRIT

HURST LANE NORTH

SPRINGFIELD ROAD

MARLBOROUGH ROAD

Turn left & travel WATER ORTON ROAD to THE GREEN RBT

Turn right & GRIT

Turn right & travel

Turn left & GRIT

Turn left & GRIT

Turn left & GRIT

CHESTER ROAD

BEECHCROFT ROAD

KINGSLEIGH DRIVE

OLD CHESTER ROAD

Ahead & GRIT
Turn around & travel
Turn right & GRIT
Turn left & GRIT

Turn left & GRIT

Turn left & GRIT

HALL ROAD
CHESTER ROAD
BEECHCROFT ROAD

Turn left & **GRIT** PARKFIELD DRIVE to COLLECTOR ROAD

Turn left & travel COLLECTOR ROAD to RBT

Turn right & travel

Turn right & GRIT

COLLECTOR ROAD

PARKFIELD DRIVE

Turn left & GRIT WATER ORTON ROAD to BDRY

Turn Around & **GRIT** WATER ORTON ROAD

Turn left & travel GREEN LANE

Ahead & travel
Turn right & GRIT
Ahead & GRIT
Ahead & GRIT
BURTONS WAY
Turn right & travel
Turn right & GRIT
Turn right & TAMAR DRIVE

Turn left & travel
Ahead & GRIT
Ahead & travel
Turn right & travel
Turn right & travel
Ahead & GRIT

WINDWARD WAY to BUCKINGHAM ROAD
WINDWARD WAY TO ARRAN WAY
WINDWARD WAY
COLLECTOR ROAD to ISLAND
COLLECTOR ROAD
MOOREND AVENUE TO CHELMSLEY ROAD



N.B Ensure that ALL Roundabout are gritted.

Traffic calmed roads must NOT be ploughed.

START: MOAT LANE DEPOT

MOAT LANE Turn right & travel Turn left & travel **LODE LANE** Ahead at Rbt & travel **LODE LANE**

Turn right & travel STREETSBROOK ROAD Ahead at Rbt & travel STREETSBROOK ROAD

OLTON ROAD to STRATFORD ROAD Turn left & GRIT

HASLUCKS GREEN ROAD Ahead & GRIT

Circuit & GRIT Rbt HASLUCKS GREEN ROAD/COLEBROOKROAD

Ahead at Rbt & GRIT HASLUCKS GREEN ROAD to BDRY

Turn around & travel HASLUCKS GREEN ROAD

Turn left & GRIT **GREEN LANE** AQUEDUCT ROAD Turn left & GRIT

Turn right & GRIT PETERBROOK ROAD Turn right & travel HIGH STREET

Ahead & travel **COLEBROOK ROAD** Turn left & GRIT PRIORY ROAD

Turn right & GRIT Turn around & GRIT PRIORY ROAD & WINDMILL ROAD

Ahead & GRIT AQUEDUCT ROAD Ahead & GRIT **GREEN LANE**

Turn left & GRIT HASLUCKS GREEN ROAD

Turn left & GRIT SHIRLEY STATION

Turn left & travel HASLUCKS GREEN ROAD

Turn left & GRIT **COLEBROOK ROAD**

HIGH STREET to BDRY PRINCE OF WALES LANE Ahead & GRIT

PRIORY ROAD to BDRY

Turn around & travel **HIGH STREET**

Turn left & GRIT YARDLEY WOOD ROAD to BDRY

Turn around & travel YARDLEY WOOD ROAD

Turn left & travel **HIGH STREET**

Ahead & travel COLEBROOK ROAD

Ahead at Rbt & GRIT HASLUCKS GREEN ROAD to STRATFORD ROAD

Turn left & travel STRATFORD ROAD Turn left & GRIT SANDYHILL ROAD

Turn right & GRIT SKELCHER ROAD to BDRY

Turn around & **GRIT** SKELCHER ROAD

NEWBOROUGH ROAD to BDRY Turn right & GRIT Turn around & travel NEWBOROUGH ROAD to SKELCHER

Ahead & GRIT **NEWBOROUGH ROAD**

Turn right & travel HASLUCKS GREEN ROAD Turn left & GRIT **HURDIS ROAD** Turn right & travel **BILLS LANE** Turn right & travel **BURMAN ROAD** Turn right & GRIT HAZELOAK ROAD Turn right & travel **HURDIS ROAD** Turn left & GRIT **BILLS LANE** Turn right & GRIT SCHOOL ROAD Turn left & travel STRATFORD ROAD Turn left & GRIT CHURCH ROAD Ahead & GRIT BILLS LANE to HASLUCKS GREEN ROAD Turn right & travel HASLUCKS GREEN ROAD Turn right & GRIT **BURMAN ROAD** Turn left & travel BILLS LANE Turn right & GRIT SHAKESPEARE DRIVE Circuit Rbt & GRIT SHAKESPEARE DRIVE Rbt Ahead Rbt & GRIT SHAKESPEARE DRIVE Turn right & GRIT HATHAWAY ROAD Ahead & GRIT STRETTON ROAD Turn left & **GRIT** TANWORTH LANE Turn left & travel STRATFORD ROAD Turn left & GRIT SHAKESPEARE DRIVE Turn left & travel HATHAWAY ROAD Turn left & GRIT **WOODLANDS LANE** Turn right & GRIT TANWORTH LANE Turn left & GRIT BLACKFORD ROAD to STRATFORD ROAD Turn around & GRIT **BLACKFORD ROAD** Turn left & GRIT DOG KENNEL LANE to STRATFORD ROAD Turn around & **GRIT** DOG KENNEL LANE Circuit & GRIT Rbt DOG KENNEL LANE Rbt Turn left & GRIT TANWORTH LANE Circuit & GRIT Rbt **TANWORTH LANE Rbt** Turnaround & GRIT TANWORTH LANE Circuit & travel DOG KENNEL LANE Rbt Ahead & GRIT TANWORTH LANE Ahead & GRIT SALTER STREET Ahead & GRIT SHUTT LANE to BDRY **TRAVEL** SHUTT LANE Turn right & travel VALLEY ROAD Ahead & GRIT NORTON LANE to BDRY Turn around & GRIT **NORTON LANE** Turn left & GRIT LOWBROOK LANE Turn left & GRIT TILEHOUSE LANE to BDRY (OVER RAILWAY) Turn around & GRIT TILEHOUSE LANE Turn left & GRIT TYTHE BARN LANE (THROUGH ESTATE)

NEW DICKENS HEATH ROAD

DICKENS HEATH ROAD at NEW SQUAREABOUT

DICKENS HEATH ROAD to TANWORTH LANE

Turn left & GRIT

Turn left & GRIT

Circuit & GRIT

Circuit & **GRIT** Rbt DICKENS HEATH ROAD /TANWORTH LANE

GRIT DICKENS HEATH ROAD

Turn left & GRIT RUMBUSH LANE at NEW SQUAREABOUT

GRITTurn around at Rbt HIRDEMONS WAY & **GRIT**RUMBUSH LANE
RUMBUSH LANE

Ahead at squareabout and **GRIT** DICKENS HEATH ROAD at SQUAREABOUT **GRIT** following signs for Tidbury Green DICKENS HEATH ROAD THROUGH ESTATE

Circuit & GRIT Squareabout at Meadow Pleck Lane
Ahead & GRIT
Circuit & GRIT 'Kidney bean' Rbt

DICKENS HEATH ROAD
DICKENS HEATH ROAD

Ahead & GRIT DICKENS HEATH ROAD
Circuit & GRIT Rbt DICKENS HEATH ROAD
Turn right & GRIT DICKENS HEATH ROAD

Turn left & **GRIT** CLEOBURY LANE
Turn left & **GRIT** RUMBUSH LANE

Turn right & **GRIT** RUMBUSH LANE to Rbt HIRDEMONS WAY (INC RBT)

Turn around at Rbt HIRDEMONS WAY & <u>travel</u> RUMBUSH LANE
Turn left & <u>travel</u> RUMBUSH LANE
Turn left & <u>GRIT</u> CLEOBURY LANE

Turn right & **GRIT** LADY LANE Ahead & **GRIT** WOOD LANE

Turn left & **GRIT** RUMBUSH LANE to BDRY (TANNERS GREEN)

Turn around & GRIT

Ahead & GRIT

Turn left & travel

Turn left & GRIT

RUMBUSH LANE

CLEOBURY LANE

DICKENS HEATH ROAD

Turn left & GRIT FULFORD HALL ROAD

Ahead & GRIT FULFORD HALL ROAD

Turn left & <u>travel</u> RUMBUSH LANE
Turn right & <u>GRIT</u> NORTON LANE

Turn left & **GRIT** LADY LANE (INC CIRCUIT OF JUNCTION)

Turn right & <u>travel</u>
Turn left & <u>GRIT</u>
TANWORTH LANE
WATERY LANE

Turn right & **GRIT** VICARGE ROAD (INC CIRCUIT OF JUNCTION)

Turn around & travel

Ahead & GRIT

Turn left & travel

Turn around at RBT& travel

Ahead & travel

Turn around at RBT& travel

Ahead & travel

Ahead & travel STRATFORD ROAD Turn right & GRIT CREYNOLDS LANE Turn Right & GRIT **CHESWICK WAY** Turn Right & GRIT **CREYNOLDS LANE** Turn Right & travel WATERY LANE Turn Right & GRIT **COPPICE WALK** Turn Right & GRIT **CHESWICK WAY** Turn Right & travel **CREYNOLDS LANE** Turn left & GRIT ILLSHAW HEATH ROAD

Turn right & **GRIT** WARINGS GREEN ROAD to BLUEBELL PUB

Turn around & <u>travel</u>
Turn right & <u>GRIT</u>
Turn left & <u>GRIT</u>

Turn around & <u>travel</u>

Turn left & **GRIT**Turn right & **GRIT**

<u>GRIT</u>

Turn left & **GRIT**Turn left & **GRIT**Turn right & **travel**Turn right & **GRIT**

Turn around & <u>travel</u>

Turn left & travel
Turn left & GRIT
Turn left & GRIT
Turn left & GRIT

WARINGS GREEN ROAD
ILLSHAW HEATH ROAD

KINETON LANE to STRATFORD ROAD

KINETON LANE

DYERS LANE (TRIANGLE)

ILLSHAW HEATH ROAD (TRIANGLE)

KINETON LANE (TRIANGLE) DYERS LANE (TRIANGLE)

SCHOOL ROAD to STRATFORD ROAD

STRATFORD ROAD

SPRING LANE TO BDRY

SPRING LANE TO STRATFORD ROAD

STRATFORD ROAD to Rbt BOX TREES ROAD

BOX TREES ROAD FOUR ASHES ROAD

GATE LANE



N.B Ensure that <u>ALL</u> Roundabout are gritted.

Traffic calmed roads must NOT be ploughed.

START: MOAT LANE DEPOT

Turn right & <u>travel</u> MOAT LANE
Turn right & <u>travel</u> LODE LANE

Turn right & **GRIT** OLD LODE LANE
Turn right & **GRIT** VALLEY ROAD

Ahead & <u>GRIT</u> RANGOON ROAD to RBT Turn left & <u>GRIT</u> GOODWAY ROAD to A45

Turn left & travel

Turn left & GRIT

Ahead & GRIT

BUEN ROAD

Turn left & **GRIT** WALFORD DRIVE

Circuit & GRIT rbt WALFORD DRIVE/VICTOR ROAD

Turn right & GRIT VICTOR ROAD
Turn Right & GRIT IRVING ROAD
Turn left & GRIT GOODWAY ROAD
Turn left & travel RANGOON ROAD
Ahead & travel VALLEY ROAD
Turn right & GRIT OLD LODE LANE

Turn right & **travel** HOBS MOAT ROAD to A45

Turn left & <u>travel</u> COVENTRY ROAD
Turn left & <u>GRIT</u> WAGON LANE
Turn right & GRIT BARN LANE

Turn left & travel LINCOLN ROAD NORTH

Turn left & **GRIT** PIERCE AVENUE

Turn right & **GRIT** RICHMOND ROAD to JUNCTION OF LYNDON ROAD

Turn left & GRIT LYNDON ROAD

Turn right & GRIT ULLERIES ROAD

Turn right & GRIT MOORDOWN AVENUE
Circuit & travel rbt MOORDOWN AVENUE
TRAVEL MOORDOWN AVENUE

Turn right & GRIT

Turn right at Rbt & travel

Filter left and travel

Turn left & GRIT

ULLERIES ROAD

HOBS MOAT ROAD

MELTON AVENUE

LYNDON ROAD

Turn right & **GRIT** COVERDALE ROAD (ALL OF LENGTH)

Turn right & GRIT LYNDON ROAD
Turn right & GRIT BARN LANE
Turn right & travel WAGON LANE

Turn right & **GRIT** THURSLTON AVENUE

Turn right & <u>travel</u> COVERDALE ROAD
Turn left & <u>travel</u> LYNDON ROAD

Turn right & **GRIT** DAYLESFORD ROAD
Turn right & **GRIT** COLESBOURNE ROAD

Turn right & <u>travel</u>

Turn right & <u>GRIT</u>

Turn left & <u>travel</u>

ULLERIES ROAD

LYNDON ROAD

BARN LANE

Turn left & GRIT RICHMOND ROAD
Ahead & GRIT RICHMOND ROAD
Turn left & GRIT STATION DRIVE

Turn left & **GRIT** ULVERLEY GREEN ROAD

Turn left & **GRIT** CASTLE LANE

Turn right & GRIT
Turn right & GRIT
HIGHWOOD AVENUE
Turn right & GRIT
KNIGHTSBRIDGE ROAD
Turn right & GRIT
CASTLE LANE to RBT
Turn right & GRIT
HIGHWOOD AVENUE
Ahead & GRIT
HIGHWOOD AVENUE

Turn left & GRIT DOVEHOUSE LANE to LODE LANE
Turn right & travel LODE LANE to END OF DUAL C/WAY

Turn around & <u>travel</u> LODE LANE

Turn left & **GRIT** DOVEHOUSE LANE to WARWICK ROAD

Turn left & <u>travel</u> WARWICK ROAD
Turn right & <u>GRIT</u> GRANGE ROAD

Turn right & **GRIT** ST BERNERDS ROAD to TRAFFIC LIGHTS

Ahead & **GRIT** ULVERLEY GREEN ROAD

Turn left & GRIT

Turn left & GRIT

RICHMOND ROAD

Ahead & GRIT

ST MARGARETS ROAD

Turn right & GRIT

OLD WARWICK ROAD

Turn right & travel

WARWICK ROAD

Turn right & <u>travel</u> ST MARGARETS ROAD
Ahead & <u>GRIT</u> KINETON GREEN ROAD

Turn right & **GRIT** BROOK LANE
Turn around & **travel** BROOK LANE

Turn right & **GRIT** KINETON GREEN ROAD to RBT Turn right & **GRIT** ST BERNERDS ROAD to RBT

Ahead & **GRIT** PROSPECT LANE

Ahead & GRIT DANFORD LANE to RBT

Turn around & **GRIT** DANFORD LANE

Turn right & <u>GRIT</u> SHARMANS CROSS ROAD (PART OF TRIANGLE)
Turn right & <u>GRIT</u> STREETSBROOK ROAD (PART OF TRIANGLE)

Turn right & travel SHARMANS CROSS ROAD

Turn right & <u>travel</u> PROSPECT LANE
Turn left & **GRIT** RALPH ROAD

GRIT RALPH ROAD/JACEY ROAD RBT

Turn left & GRIT JACEY ROAD

Turn left & <u>travel</u> STRATFORD ROAD

Turn left & GRIT STANWAY ROAD
Turn right & GRIT CROPTHORNE ROAD
Turn left & GRIT STANWAY ROAD to RBT

Turn right & **GRIT** WELFORD ROAD

Ahead & GRIT STANWAY ROAD to SOLIHULL ROAD

Ahead & **GRIT** RADBOURNE ROAD

Turn left & **GRIT** YOXHALL ROAD to DANFORD LANE

Turn left & travel DANFORD LANE to RBT

Turn left & GRIT SOLIHULL ROAD to STRATFORD ROAD

Turn left & <u>travel</u> STRATFORD ROAD

Turn left & <u>GRIT</u> LONGMORE ROAD

Filter left & <u>GRIT</u> LONGMORE ROAD

Ahead & **GRIT** WIDNEY LANE to RBT

Turn around & GRIT WIDNEY LANE

Ahead & **GRIT** LONGMORE ROAD

Turn left & GRIT UNION ROAD to STRATFORD ROAD

Turn around & **GRIT** UNION ROAD

Turn left & <u>travel</u> LONGMORE ROAD
Turn right & <u>GRIT</u> YOXHALL ROAD
Turn right & <u>travel</u> DANFORD LANE

Turn right & travel BLOSSOMFIELD ROAD
Ahead & travel MARSHALL LAKE ROAD
Turn left & travel STRATFORD ROAD
Ahead & travel STRATFORD ROAD
Ahead & travel STRATFORD ROAD

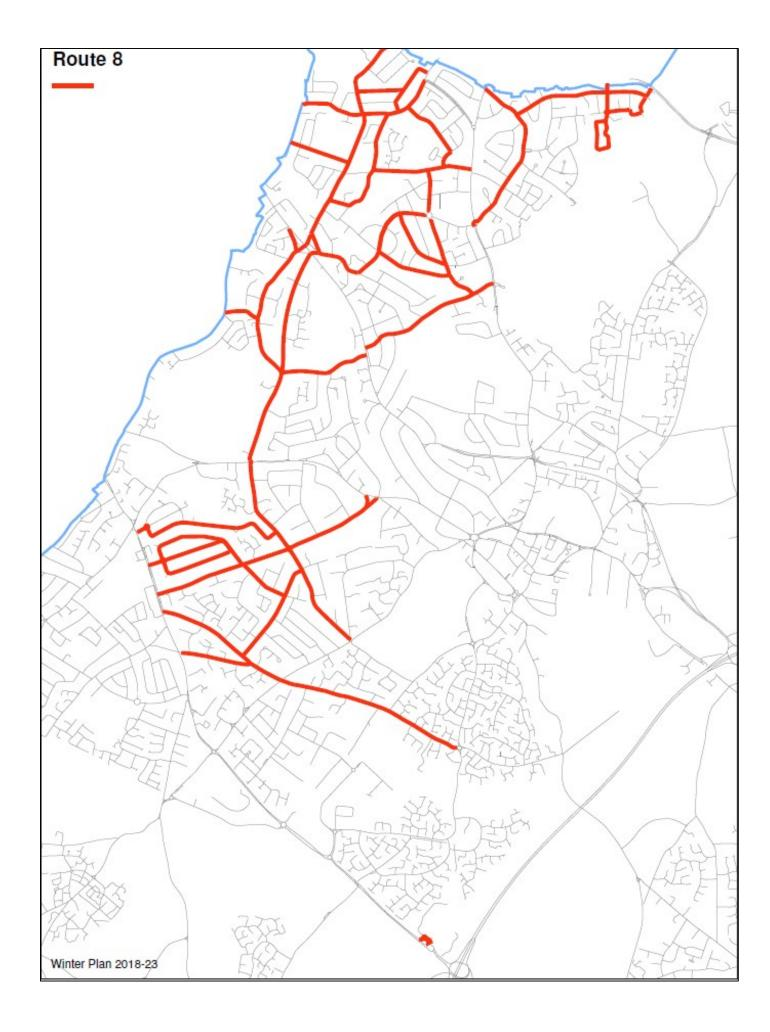
Turn left & **GRIT** 2nd SERVICE ROAD to MINI ISLAND
Turn around & **GRIT** MINI ISLAND to SERVICE ROAD EXIT

Turn right & <u>travel</u> STRATFORD ROAD to MONKSPATH HALL Rbt
Turn around & <u>travel</u> STRATFORD RD TO 1st SERVICE RD FOR TESCO

Turn left & **GRIT** 1ST SERVICE ROAD to ISLAND

Turn right & <u>travel</u> SERVICE ROAD
Ahead & <u>travel</u> STRATFORD ROAD

Turn left & **travel** M42 MWAY to JUNCTION 4



N.B Ensure that <u>ALL</u> Roundabout are gritted. Traffic calmed roads must <u>NOT</u> be ploughed.

START: MOAT LANE DEPOT

Turn right & GRIT MOAT LANE
Turn left & GRIT LODE LANE

Turn left & **GRIT** A41 SOLIHULL BY PASS

Circuit & GRIT M42 RBT / A4141 WARWICK ROAD

GRIT A4141 WARWICK ROAD

Circuit & GRIT Rbt A4141 WARWICK ROAD/ WYCHWOOD AVENUE

GRIT HIGH STREET, KNOWLE

GRIT WARWICK ROAD to RISING LANE

Turn around RISING LANE JNCT

GRIT A4141 WARWICK ROAD

Turn right & **GRIT** OLDWICH LANE WEST / EAST

Turn right & <u>travel</u> HONILEY ROAD

Turn left & <u>GRIT</u> BREE'S LANE

Turn left & GRIT TABLE OAK LANE

Ahead & travel OLDWICH LANE WEST / EAST

Turn right & **GRIT** WARWICK ROAD

Turn left & **GRIT** B4101 STATION ROAD

Ahead & <u>GRIT</u> GRANGE ROAD
Turn left & <u>GRIT</u> WINDMILL LANE

GRIT JUNCTION WINDMILL LANE & VICARAGE ROAD

Turn right & **GRIT** VICARAGE ROAD

Turn **around** VICARAGE ROAD (JNC GLASSHOUSE LANE)

GRIT VICARAGE ROAD
Turn right & GRIT PACKWOOD ROAD

Turn <u>around</u> PACKWOOD ROAD (JNC GROVE LANE)

GRIT PACKWOOD ROAD

Ahead & GRIT DARLEY GREEN ROAD

Ahead & GRIT NORTON GREEN LANE

Turn left & **GRIT** GROVE ROAD

Circuit & GRIT Rbt KNOWLE WOOD ROAD/GROVE ROAD

GRIT GROVE ROAD

Circuit & **GRIT** Rbt GROVE ROAD/WIDNEY ROAD

TRAVEL GROVE ROAD
Turn right & GRIT AVENUE ROAD

Turn right & **GRIT** STATION APPROACH

Turn right & GRIT

Turn right & GRIT

Turn right & travel

Turn left & GRIT

Turn left & GRIT

Turn left & GRIT

Turn left & GRIT

STATION ROAD

AVENUE ROAD

DORRIDGE ROAD

BLUE LAKE ROAD Turn right & **GRIT**

BLUE LAKE ROAD/NORTON GREEN LANE Turn **around**

BLUE LAKE ROAD GRIT

Turn right & GRIT KNOWLE WOOD ROAD

GROVE ROAD Turn left & travel WIDNEY ROAD Ahead & GRIT

WIDNEY ROAD/WIDNEY MANOR ROAD Circuit & GRIT Rbt

FOUR ASHES ROAD Turn left & GRIT CHADWORTH AVENUE Turn left & GRIT

GLENDON WAY Turn right & GRIT MANOR ROAD Turn left & GRIT

MANOR ROAD/GRANGE ROAD Circuit & GRIT Jnc

GRANGE ROAD Turn right & travel EARLSWOOD ROAD Turn right & GRIT FOUR ASHES ROAD Turn right & **GRIT** CHADWORTH AVENUE Turn right & travel

MILL LANE Turn left & GRIT

Turn right & travel

DO NOT GRIT ACROSS THE LEVEL CROSSING

MILL LANE Ahead & GRIT POPLAR ROAD Turn right & GRIT STATION ROAD Turn left & travel FOREST ROAD Turn right & travel **AVENUE ROAD**

STATION APPROACH Turn right & travel

STATION ROAD Turn right & travel Turn left & travel POPLAR ROAD HANBURY ROAD Turn right & GRIT POPLAR ROAD Turn right & travel MILL LANE Turn right & **GRIT**

WIDNEY ROAD Turn left & travel

TILEHOUSE GREEN LANE Turn right & **GRIT**

LADY BYRON LANE Ahead & GRIT A4141 WARWICK ROAD Turn left & GRIT

M42 RBT / A4141 WARWICK ROAD Circuit & GRIT

A4141 WARWICK ROAD TOWARDS KNOWLE TRAVEL

LADY BYRON LANE Turn right & travel **BROWNS LANE** Turn right & GRIT WIDNEY ROAD Turn left & travel

TILEHOUSE GREEN LANE Turn left & travel

LONGDON ROAD Turn right & GRIT LODGE ROAD Turn right & travel ST JOHNS CLOSE Turn left & GRIT STATION ROAD Turn left & GRIT

A4141 WARWICK ROAD Turn left & travel

LODGE ROAD Turn left & GRIT STATION ROAD Turn right & travel **PURNELLS WAY** Turn right & **GRIT** BARCHESTON ROAD Turn left & GRIT

Turn left & **travel** STATION ROAD
Turn left & **GRIT** PURNELLS WAY

Turn left & travel TILEHOUSE GREEN LANE

Turn left & travel WIDNEY ROAD
Turn right & travel MILL LANE
Turn right & GRIT SLATER ROAD
Turn left & travel WIDNEY ROAD

TRAVEL WIDNEY MANOR ROAD

Turn right & GRIT SMITHS LANE
Turn right & travel BROWNS LANE
Turn right & travel WIDNEY ROAD

Turn right & GRIT WIDNEY MANOR ROAD

Turn left & GRIT WIDNEY LANE

Turn left & **GRIT** WIDNEY LANE (BUS TERMINAL)

Turn left & GRIT WIDNEY LANE

Circuit & GRIT Rbt MONKSPATH HALL RD / WIDNEY LANE RBT

Return & GRIT WIDNEY LANE TOWARDS WIDNEY MANOR ROAD

Turn left & <u>GRIT</u> WIDNEY MANOR ROAD
Ahead & <u>GRIT</u> CHURCH HILL ROAD

Turn left & **GRIT** PRINCES WAY

Turn left & **GRIT** MONKSPATH HALL ROAD

Circuit & <u>GRIT</u> Rbt MONKSPATH HALL ROAD / MONKSPATH HALL CARPARK

GRIT MONKSPATH HALL ROAD TOWARDS WHITEFIELDS ROAD

Circuit & <u>GRIT</u> Rbt MONKSPATH HALL ROAD / WHITEFIELDS ROAD

GRIT MONKSPATH HALL ROAD TOWARDS WIDNEY LANE

Turn left & travel WIDNEY LANE

Turn left & GRIT ALDERMINISTER DRIVE
Turn right & travel MONKSPATH HALL ROAD
Turn left & GRIT CHELVESTON CRESCENT

Turn right & travel MONKSPATH HALL ROAD TO WIDNEY LANE

Ahead & **GRIT** MONKSPATH HALL ROAD

Circuit & GRIT Rbt MONKSPATH HALL ROAD/HIGHLANDS ROAD

GRIT MONKSPATH HALL ROAD TOWARDS STRATFORD ROAD

Circuit & **GRIT** Rbt MONKSPATH HALL ROAD/STRATFORD ROAD

GRIT MONKSPATH HALL ROAD TOWARDS HIGHLANDS ROAD

Circuit & travel Rbt MONKSPATH HALL ROAD/HIGHLANDS ROAD

TRAVEL MONKSPATH HALL ROAD

Turn right & **GRIT** THORTON ROAD

Ahead & <u>GRIT</u> FRANKHOLMES DRIVE
Turn right & travel MONKSPATH HALL ROAD

Turn right & GRIT

Turn right & travel

Turn left & travel

SHELLY CRESCENT

FRANKHOLMES DRIVE

MONKSPATH HALL ROAD

Ahead & GRIT HIGHLANDS ROAD
Circuit & GRIT Rbt HIGHLANDS ROAD

GRIT HIGHLANDS ROAD TOWARDS CRANMORE BOULEVARD

Left & <u>GRIT</u> RADWAY ROAD
Turn <u>around & travel</u> RADWAY ROAD

Left & **GRIT** HIGHLANDS ROAD

Left & **GRIT** CRANMORE BOULEVARD

Circuit & travel Rbt CRANMORE BOULEVARD/STRATFORD ROAD

GRIT CRANMORE BOULEVARD

Turn right & travel WIDNEY LANE

Turn left & **GRIT** WHITEFIELDS ROAD

Turn left & GRIT DINGLE LANE

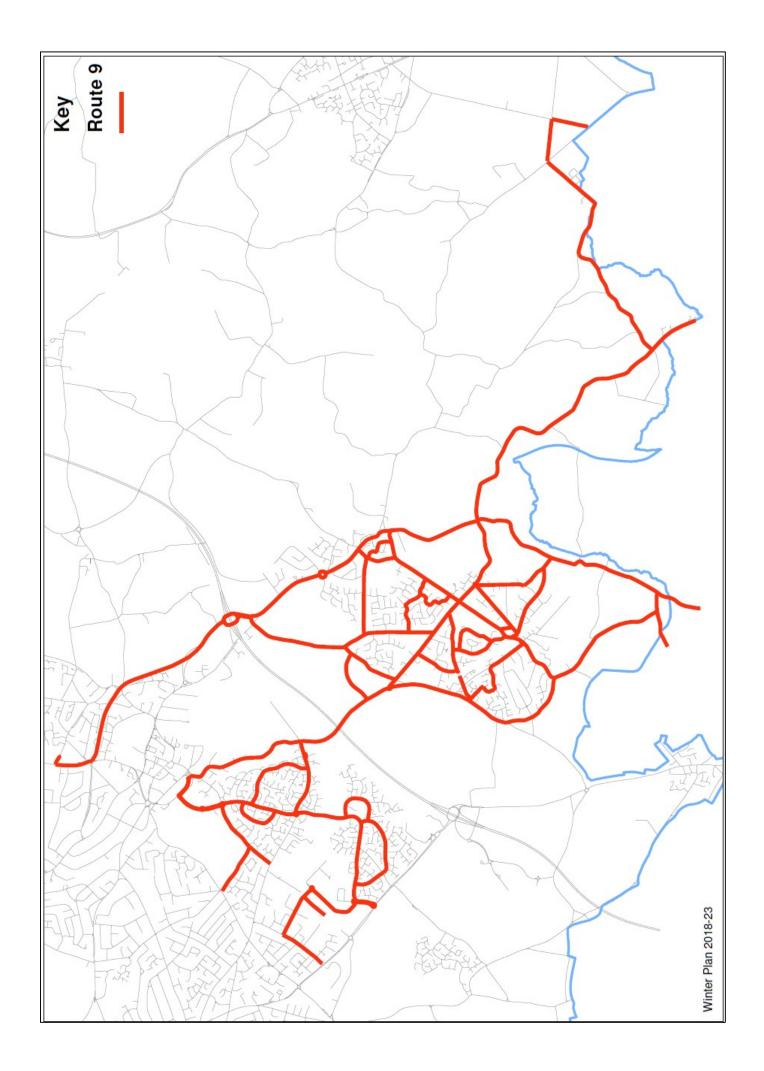
Circuit & travel Rbt BLOSSOMFIELD ROAD / DINGLE LANE

Return & travel DINGLE LANE

Turn left & **GRIT** WHITEFIELDS ROAD

Turn left & **GRIT** MONKSPATH HALL ROAD Ahead & **GRIT** MONKSPATH HALL ROAD

Turn right & **GRIT** PRINCES WAY



GRIT BIN LOCATIONS

Appendix 3

Location

ALDER DRIVE - Outside No. 35 by Hedge	BICKENHILL
BELLE VUE - Adj #25	BICKENHILL
CAMBRIDGE DRIVE JNC LIVERPOOL CROFT	BICKENHILL
CHELMSLEY LANE - Adj #2	BICKENHILL
CHURCH LANE JNC ST PETERS LANE	BICKENHILL
ELM FARM AVENUE - Junc with Station Road	BICKENHILL
ELM FARM AVENUE o/s Marston Green Infant School	BICKENHILL
ELM TREE RISE - adj 2 on bend	BICKENHILL
FENTHAM ROAD O/S SHOPS OPP LIBRARY	BICKENHILL
HOLBROOK GROVE JNC LUDWORTH AVE	BICKENHILL
LAPWING DRIVE On verge left hand side before no 11	BICKENHILL
MAPLE LEAF DRIVE OPP JUNC BYFORD WAY	BICKENHILL
MARSTON GREEN Footbridge (Elmdon Lane Side)	BICKENHILL
MARSTON GREEN Station Bridge(Station Road Side)	BICKENHILL
MEADOW DRIVE - End of Meadow Drive by garages	BICKENHILL
MOSELEY DRIVE O/S 33	BICKENHILL
MOSELEY DRIVE opp 20 next to cable box	BICKENHILL
OAK LANE NR TELEPHONE BOX ON VERGE	BICKENHILL
RADLOW CRESCENT OPP No 16	BICKENHILL
SOMERTON DRIVE OPP JNC WOLVERTON ROAD	BICKENHILL
WELLMEADOW GROVE ON VERGE AT FAR END	BICKENHILL
WILLOW WAY SPUR OPP FLATS 59-63	BICKENHILL
ALDERSHAWS- OPP No29 ON THE GRASS	BLYTHE
BESFORD GROVE O/S 6	BLYTHE
BURNASTON CRESCENT O/S 5 ON THE BEND	BLYTHE
FARMHOUSE WAY o/s Monkspath Junior & Infant School	BLYTHE
GLENWOOD DRIVE JNC CHESWICK WAY	BLYTHE
HENSBOROUGH - Adj to Library	BLYTHE
HIRDEMONSWAY Adj #2	BLYTHE
HOUNDSFIELD LANE - Before Railway Bridge	BLYTHE
HOUNDSFIELD LANE - Junc of Tilehouse Lane	BLYTHE
KETTLEBROOK ROAD JNC COTHERIDGE CLOSE	BLYTHE
KNOLL CROFT - O/S No15	BLYTHE
KNOLL CROFT -jnc Saxonwood Road o/s 1	BLYTHE
OLD DICKENS HEATH RD OPP No 20	BLYTHE
SAXON WOOD ROAD JNC WATERDALE	BLYTHE

SPINNEY DRIVE junc Appian Way **BLYTHE** STANBROOK ROAD OPP JNC WELHAM CROFT **BLYTHE** STAPENHALL ROAD NR JNC KERSWELL DRIVE **BLYTHE** THE DINGLE R/o 10/turning area **BLYTHE** Three Acres Lane o/s School **BLYTHE** WHITEMOOR DRIVE JNC CRYERSOAK CLOSE **BLYTHE** WHITFORD DRIVE OPP No30 **BLYTHE** WILLOW DRIVE JNC CHESWICK WAY **BLYTHE** CASTLEHILLS DRIVE - Adj 7 CASTLE BROMWICH DANZEY GREEN ROAD - Opp 28 CASTLE BROMWICH DANZEY GREEN ROAD -o/s #44 CASTLE BROMWICH HURST RD NORTH JNC CHESTER RD O/S SHOPS **CASTLE BROMWICH** LANGWOOD COURT - Adj to Flat 45 - 50 CASTLE BROMWICH LISTELOW CLOSE - o/s 1 CASTLE BROMWICH PARK HALL CRESCENT ADJ No 2 BEECHCROFT RD CASTLE BROMWICH SOUTHFIELD AVENUE o/s St Mary & St Margarets Jun & Inf School CASTLE BROMWICH WHITTLEFORD GROVE O/S 39 NEXT TO LAMP POST CASTLE BROMWICH CLOPTON CRESCENT JNC NEWBY GROVE CHELMSLEY WOOD CORNFIELD CROFT REAR OF 142 YORKMINISTER DRIVE CHELMSLEY WOOD LARCH CROFT - SIDE OF WOODBROOK HOUSE CHELMSLEY WOOD LARCH CROFT OPP No 18 **CHELMSLEY WOOD** LUMLEY GROVE OPP No 59 **CHELMSLEY WOOD** MARLENE CROFT o/s Coleshill Heath School CHELMSLEY WOOD RYECLOSE CROFT JNC YORKMINSTER DRIVE CHELMSLEY WOOD WATERSON CROFT OPP No 21 CHELMSLEY WOOD **CHELMSLEY WOOD** WOODBINE WALK - At Entrance to Subway FENNIS CLOSE JUNC POPLAR ROAD DORRIDGE & H /HEATH ARDEN ROAD - Opp #1 DORRIDGE & HOCKLEY HEATH **DORRIDGE & HOCKLEY HEATH** BECONSFIELD CLOSE on end of f/path os No. 23 **DORRIDGE & HOCKLEY HEATH** GARDEN CLOSE O/S No 12 DORRIDGE & HOCKLEY HEATH HAWKSHEAD DRIVE - Opp exit to 19 DORRIDGE & HOCKLEY HEATH MILL POOL LANE - Right hand side before the bend MOORFIELD AVENUE opp 27 entry to Bentley Heath Jun & Inf School **DORRIDGE & HOCKLEY HEATH** ROTHERHAMS OAK - Junc with School Road **DORRIDGE & HOCKLEY HEATH** SCHOOL ROAD - Junc with Tinkers Lane **DORRIDGE & HOCKLEY HEATH** STATION APPROACH - Dorridge o/s Bank DORRIDGE & HOCKLEY HEATH STATION ROAD - O/S BARCLAYS BANK **DORRIDGE & HOCKLEY HEATH** DORRIDGE & HOCKLEY HEATH WIDNEY CLOSE O/S BENTLEY HEATH CofE J & I SCHOOL **DORRIDGE & HOCKLEY HEATH** WILLOWBANK ROAD BY STREAM ADJ 33 ON GRASS BANBROOK CLOSE JNC THELSFORD WAY **ELMDON BRADBURY ROAD ON CORNER BY 17 ELMDON** CHARINGWORTH ROAD - Jnc Windsor Drive o/s 2 **ELMDON**

COPPICE ROAD O/S COPPICE JUNIOR SCHOOL	ELMDON
COVENTRY ROAD S/RD ADJ 2535	ELMDON
COVENTRY ROAD S/RD OPP 2511 ON GRASS	ELMDON
EDEN ROAD - ADJ No 2	ELMDON
EDEN ROAD - O/s 116	ELMDON
EDEN ROAD - O/s 65	ELMDON
FALLOWFIELD ROAD o/s Valley Infants School	ELMDON
GAYDON ROAD O/S CHURCH CENTRE	ELMDON
HATCHFORD BROOK ROAD - Junc with Old Lode Lane	ELMDON
KITWOOD DRIVE o/s Damson Wood Infant School	ELMDON
LANGLEY RISE - O/s 4/6	ELMDON
MAYSWOOD ROAD - On Green Opp #33	ELMDON
MILHOLME GREEN JUNC THELSFORD WAY	ELMDON
ODENSIL GREEN - Entrance to Footpath	ELMDON
ROWOOD DRIVE CORNER OF BILLSMORE GREEN	ELMDON
SPRINGFIELD CRESCENT - OS No1	ELMDON
STOCKWELL RISE O/S DAMSONWOOD I SCHOOL	ELMDON
TANHOUSE FARM ROAD - Junc with Old Lode Lane	ELMDON
VICTOR ROAD - end of cul de sac by lamp column	ELMDON
VICTOR ROAD RBT - On Green	ELMDON
BANNERLEA ROAD NR FOXWOOD GROVE	KINGSHURST & FORDBRIDGE
CONWAY ROAD BTW 232 - 234	KINGSHURST & FORDBRIDGE
CONWAY ROAD BTW 232 - 234 EILEEN GARDENS -adj 21	KINGSHURST & FORDBRIDGE KINGSHURST & FORDBRIDGE
EILEEN GARDENS -adj 21	KINGSHURST & FORDBRIDGE
EILEEN GARDENS -adj 21 GILSON WAY O/S KINGSHURST I & J SCHOOL	KINGSHURST & FORDBRIDGE KINGSHURST & FORDBRIDGE
EILEEN GARDENS -adj 21 GILSON WAY O/S KINGSHURST I & J SCHOOL GRANTLEY DRIVE - By No 15 for footbridge use	KINGSHURST & FORDBRIDGE KINGSHURST & FORDBRIDGE KINGSHURST & FORDBRIDGE
EILEEN GARDENS -adj 21 GILSON WAY O/S KINGSHURST I & J SCHOOL GRANTLEY DRIVE - By No 15 for footbridge use HILLSIDE DRIVE - side of 6 by I/column	KINGSHURST & FORDBRIDGE KINGSHURST & FORDBRIDGE KINGSHURST & FORDBRIDGE KINGSHURST & FORDBRIDGE
EILEEN GARDENS -adj 21 GILSON WAY O/S KINGSHURST I & J SCHOOL GRANTLEY DRIVE - By No 15 for footbridge use HILLSIDE DRIVE - side of 6 by I/column KEW CLOSE o/s Archbishop Grimshaw Comp School	KINGSHURST & FORDBRIDGE KINGSHURST & FORDBRIDGE KINGSHURST & FORDBRIDGE KINGSHURST & FORDBRIDGE KINGSHURST & FORDBRIDGE
EILEEN GARDENS -adj 21 GILSON WAY O/S KINGSHURST I & J SCHOOL GRANTLEY DRIVE - By No 15 for footbridge use HILLSIDE DRIVE - side of 6 by I/column KEW CLOSE o/s Archbishop Grimshaw Comp School KINGSHURST WAY o/s Yorkswood Inf & Jun School	KINGSHURST & FORDBRIDGE KINGSHURST & FORDBRIDGE KINGSHURST & FORDBRIDGE KINGSHURST & FORDBRIDGE KINGSHURST & FORDBRIDGE KINGSHURST & FORDBRIDGE
EILEEN GARDENS -adj 21 GILSON WAY O/S KINGSHURST I & J SCHOOL GRANTLEY DRIVE - By No 15 for footbridge use HILLSIDE DRIVE - side of 6 by I/column KEW CLOSE o/s Archbishop Grimshaw Comp School KINGSHURST WAY o/s Yorkswood Inf & Jun School LARK MEADOW DRIVE JNC FOXGLOVE CRESCENT	KINGSHURST & FORDBRIDGE
EILEEN GARDENS -adj 21 GILSON WAY O/S KINGSHURST I & J SCHOOL GRANTLEY DRIVE - By No 15 for footbridge use HILLSIDE DRIVE - side of 6 by I/column KEW CLOSE o/s Archbishop Grimshaw Comp School KINGSHURST WAY o/s Yorkswood Inf & Jun School LARK MEADOW DRIVE JNC FOXGLOVE CRESCENT YORKLEA CROFT o/s Hatchford Primary School	KINGSHURST & FORDBRIDGE
EILEEN GARDENS -adj 21 GILSON WAY O/S KINGSHURST I & J SCHOOL GRANTLEY DRIVE - By No 15 for footbridge use HILLSIDE DRIVE - side of 6 by I/column KEW CLOSE o/s Archbishop Grimshaw Comp School KINGSHURST WAY o/s Yorkswood Inf & Jun School LARK MEADOW DRIVE JNC FOXGLOVE CRESCENT YORKLEA CROFT o/s Hatchford Primary School ABBOTS CLOSE ADJ No 60	KINGSHURST & FORDBRIDGE
EILEEN GARDENS -adj 21 GILSON WAY O/S KINGSHURST I & J SCHOOL GRANTLEY DRIVE - By No 15 for footbridge use HILLSIDE DRIVE - side of 6 by I/column KEW CLOSE o/s Archbishop Grimshaw Comp School KINGSHURST WAY o/s Yorkswood Inf & Jun School LARK MEADOW DRIVE JNC FOXGLOVE CRESCENT YORKLEA CROFT o/s Hatchford Primary School ABBOTS CLOSE ADJ No 60 BARSTON LANE JNC HENWOOD LANE	KINGSHURST & FORDBRIDGE KINGSHURST & KINGSHURST & FORDBRIDGE KINGSHURST & FORDBRIDGE KNOWLE KNOWLE
EILEEN GARDENS -adj 21 GILSON WAY O/S KINGSHURST I & J SCHOOL GRANTLEY DRIVE - By No 15 for footbridge use HILLSIDE DRIVE - side of 6 by I/column KEW CLOSE o/s Archbishop Grimshaw Comp School KINGSHURST WAY o/s Yorkswood Inf & Jun School LARK MEADOW DRIVE JNC FOXGLOVE CRESCENT YORKLEA CROFT o/s Hatchford Primary School ABBOTS CLOSE ADJ No 60 BARSTON LANE JNC HENWOOD LANE CHANTRY HEATH CRESCENT - Adj #21	KINGSHURST & FORDBRIDGE KNOWLE KNOWLE KNOWLE
EILEEN GARDENS -adj 21 GILSON WAY O/S KINGSHURST I & J SCHOOL GRANTLEY DRIVE - By No 15 for footbridge use HILLSIDE DRIVE - side of 6 by I/column KEW CLOSE o/s Archbishop Grimshaw Comp School KINGSHURST WAY o/s Yorkswood Inf & Jun School LARK MEADOW DRIVE JNC FOXGLOVE CRESCENT YORKLEA CROFT o/s Hatchford Primary School ABBOTS CLOSE ADJ No 60 BARSTON LANE JNC HENWOOD LANE CHANTRY HEATH CRESCENT - Adj #21 CHANTRY HEATH CRESCENT - JNC ALVESTON GROVE	KINGSHURST & FORDBRIDGE KNOWLE KNOWLE KNOWLE KNOWLE
EILEEN GARDENS -adj 21 GILSON WAY O/S KINGSHURST I & J SCHOOL GRANTLEY DRIVE - By No 15 for footbridge use HILLSIDE DRIVE - side of 6 by I/column KEW CLOSE o/s Archbishop Grimshaw Comp School KINGSHURST WAY o/s Yorkswood Inf & Jun School LARK MEADOW DRIVE JNC FOXGLOVE CRESCENT YORKLEA CROFT o/s Hatchford Primary School ABBOTS CLOSE ADJ No 60 BARSTON LANE JNC HENWOOD LANE CHANTRY HEATH CRESCENT - Adj #21 CHANTRY HEATH CRESCENT - JNC ALVESTON GROVE COPT HEATH DRIVE by L/Post opp Whiteslade Close HIGH STREET S/RD REAR ENTRANCE TO SCHOOL HOLLAND AVENUE JNC WYCHWOOD ADJ No 31	KINGSHURST & FORDBRIDGE KNOWLE KNOWLE KNOWLE KNOWLE KNOWLE KNOWLE KNOWLE KNOWLE
EILEEN GARDENS -adj 21 GILSON WAY O/S KINGSHURST I & J SCHOOL GRANTLEY DRIVE - By No 15 for footbridge use HILLSIDE DRIVE - side of 6 by I/column KEW CLOSE o/s Archbishop Grimshaw Comp School KINGSHURST WAY o/s Yorkswood Inf & Jun School LARK MEADOW DRIVE JNC FOXGLOVE CRESCENT YORKLEA CROFT o/s Hatchford Primary School ABBOTS CLOSE ADJ No 60 BARSTON LANE JNC HENWOOD LANE CHANTRY HEATH CRESCENT - Adj #21 CHANTRY HEATH CRESCENT - JNC ALVESTON GROVE COPT HEATH DRIVE by L/Post opp Whiteslade Close HIGH STREET S/RD REAR ENTRANCE TO SCHOOL HOLLAND AVENUE JNC WYCHWOOD ADJ No 31 KIXLEY LANE entrance to Knowle Primary School	KINGSHURST & FORDBRIDGE KNOWLE KNOWLE KNOWLE KNOWLE KNOWLE KNOWLE KNOWLE KNOWLE KNOWLE
EILEEN GARDENS -adj 21 GILSON WAY O/S KINGSHURST I & J SCHOOL GRANTLEY DRIVE - By No 15 for footbridge use HILLSIDE DRIVE - side of 6 by I/column KEW CLOSE o/s Archbishop Grimshaw Comp School KINGSHURST WAY o/s Yorkswood Inf & Jun School LARK MEADOW DRIVE JNC FOXGLOVE CRESCENT YORKLEA CROFT o/s Hatchford Primary School ABBOTS CLOSE ADJ No 60 BARSTON LANE JNC HENWOOD LANE CHANTRY HEATH CRESCENT - Adj #21 CHANTRY HEATH CRESCENT - JNC ALVESTON GROVE COPT HEATH DRIVE by L/Post opp Whiteslade Close HIGH STREET S/RD REAR ENTRANCE TO SCHOOL HOLLAND AVENUE JNC WYCHWOOD ADJ No 31 KIXLEY LANE entrance to Knowle Primary School LANDOR ROAD ADJ No6	KINGSHURST & FORDBRIDGE KNOWLE
EILEEN GARDENS -adj 21 GILSON WAY O/S KINGSHURST I & J SCHOOL GRANTLEY DRIVE - By No 15 for footbridge use HILLSIDE DRIVE - side of 6 by I/column KEW CLOSE o/s Archbishop Grimshaw Comp School KINGSHURST WAY o/s Yorkswood Inf & Jun School LARK MEADOW DRIVE JNC FOXGLOVE CRESCENT YORKLEA CROFT o/s Hatchford Primary School ABBOTS CLOSE ADJ No 60 BARSTON LANE JNC HENWOOD LANE CHANTRY HEATH CRESCENT - Adj #21 CHANTRY HEATH CRESCENT - JNC ALVESTON GROVE COPT HEATH DRIVE by L/Post opp Whiteslade Close HIGH STREET S/RD REAR ENTRANCE TO SCHOOL HOLLAND AVENUE JNC WYCHWOOD ADJ No 31 KIXLEY LANE entrance to Knowle Primary School LANDOR ROAD ADJ No6 LANGFIELD ROAD - Junc with Barnbrook Road	KINGSHURST & FORDBRIDGE KNOWLE
EILEEN GARDENS -adj 21 GILSON WAY O/S KINGSHURST I & J SCHOOL GRANTLEY DRIVE - By No 15 for footbridge use HILLSIDE DRIVE - side of 6 by I/column KEW CLOSE o/s Archbishop Grimshaw Comp School KINGSHURST WAY o/s Yorkswood Inf & Jun School LARK MEADOW DRIVE JNC FOXGLOVE CRESCENT YORKLEA CROFT o/s Hatchford Primary School ABBOTS CLOSE ADJ No 60 BARSTON LANE JNC HENWOOD LANE CHANTRY HEATH CRESCENT - Adj #21 CHANTRY HEATH CRESCENT - JNC ALVESTON GROVE COPT HEATH DRIVE by L/Post opp Whiteslade Close HIGH STREET S/RD REAR ENTRANCE TO SCHOOL HOLLAND AVENUE JNC WYCHWOOD ADJ No 31 KIXLEY LANE entrance to Knowle Primary School LANDOR ROAD ADJ No6	KINGSHURST & FORDBRIDGE KNOWLE

OLDWAY DRIVE - OPP No 15 BY L/POST	KNOWLE
STARBOLD CRESCENT - opp 88	KNOWLE
TREHERN CLOSE ON BEND O/S 2	KNOWLE
WARWICK ROAD - Junc with Blythewood Close	KNOWLE
WARWICK ROAD - Opp #976 Before Footbridge	KNOWLE
WHATELEY HALL ROAD JNC ALVESTON GROVE	KNOWLE
WHEELER CLOSE - Adj No19 entrance to garages	KNOWLE
WYCHWOOD AVE O/S No55 BY CABLE BOX	KNOWLE
WYCHWOOD AVENUE JUNC BROADFERN ROAD	KNOWLE
CHAPEL FIELDS ROAD - Adj #95 Lyndon Road	LYNDON
DENE COURT RD JNC GREYFORT CRESCENT	LYNDON
DOVECOTE CLOSE JNC DOVEHOUSE LANE	LYNDON
HARDWICK RD JNC SHALFORD (OPP 61 HARDWICK)	LYNDON
HOBS MOAT RD - S/ Road Adj # 85 by phone box	LYNDON
KIMBERLEY RD O/S No 100	LYNDON
LYNDON ROAD - Adj #33 at Junc Bartley Close	LYNDON
LYNDON ROAD JNC COVERDALE ROAD	LYNDON
LYNDON ROAD O/S SHOPS	LYNDON
MARCOT ROAD JNC WAGON LANE	LYNDON
ROCK GROVE - Adj #1	LYNDON
RODNEY ROAD o/s Ulverley School	LYNDON
WENTWORTH ROAD Hammerhead - Adj No27	LYNDON
WINDRUSH CLOSE O/S ST ANDREWS RC I & J	LYNDON
ALBERT ROAD JUNC OF BIRMINGHAM ROAD	MERIDEN
ALSPATH ROAD ADJ TO HALL	MERIDEN
ALSPATH ROAD LOOP - Adj #15	MERIDEN
ASBURY ROAD O/S BALSALL COMMON PRIMARY SCHOOL	MERIDEN
BONNEVILLE CLOSE - Junc with Birmingham Road	MERIDEN
BRICKYARD CLOSE O/S 10 BY NAME PLATE	MERIDEN
CHURCH LANE - Junc with Birmingham Road	MERIDEN
CHURCH LANE -side of school	MERIDEN
DENGATE DRIVE - By L/post No. 5	MERIDEN
EAVES GREEN LANE JNC OLD ROAD- Adj to 221	MERIDEN
EAVES GREEN LANE JNC LODGE GREEN LANE - Adj Fairfield	MERIDEN
FAIRFIELD RISE JNC MAIN ROAD	MERIDEN
FERNDALE RD NXT TO DISABLED BAY BY NO9	MERIDEN
FERNDALE ROAD - Junc with Needlers End Lane	MERIDEN
FERNHILL LANE O/S FERNHILL COTTAGE	MERIDEN
FROG LANE - Junc with Holly Lane	MERIDEN
GLOVERS CLOSE JNC MAIN RD ADJ 95 NAGS HEAD COTTAGE	MERIDEN
GROVEFIELD CRESCENT - Junc with Hallmeadow Road	MERIDEN
HARVEST HILL LANE SHARP BEND	MERIDEN

HUDDESFORD DRIVE -opp #1	MERIDEN
JAMES DAWSON DRIVE JNC BIRMINGHAM ROAD	MERIDEN
LEYS LANE JNC MAIN ROAD	MERIDEN
POUND CLOSE - o/s 6	MERIDEN
RIDDINGS HILL - Junc with Hall meadow Road	MERIDEN
RIDDINGS HILL - Opp Junc of Watson Way	MERIDEN
SHENSTONE DRIVE JNC BALSALL STREET	MERIDEN
SPEEDWELL DRIVE - BETWEEN 19 & 20	MERIDEN
STATION ROAD - O/S No 299(BANK)	MERIDEN
STATION ROAD - Outside The Railway	MERIDEN
STONETON CRESCENT - Junc with Tidmarsh Close	MERIDEN
STRAWBERRY FIELDS - side of 37	MERIDEN
THE GREEN Service Road - In front of #41	MERIDEN
WALSH LANE - jnc Eaves Green Lane	MERIDEN
WATERFALL CLOSE -opp 2	MERIDEN
WHICHCOTE AVENUE - Junc with Leys Lane	MERIDEN
BROOKVALE ADJ 84 BY BRIDGE	OLTON
CHADWELL DRIVE OPP SCORERS CLOSE	OLTON
GRESWOLD ROAD o/s Oak Cottage Primary School	OLTON
GRESWOLDE ROAD - Adj #5 jnc Bryanston Road	OLTON
GRESWOLDE ROAD ACCESS Spur - on grass triangle	OLTON
MASONS WAY - Adj #107	OLTON
MERESIDE WAY Spur - opp 249 nxt to cabinet box	OLTON
MICKLETON ROAD - Opp #30	OLTON
MONASTRY DRIVE OPP No 54	OLTON
RADDINGTON DRIVE - Opp No 9	OLTON
RICHMOND ROAD O/S SHOPS	OLTON
ST BERNARDS ROAD o/s Langley Junior & Infant School	OLTON
ST FRANCIS AVENUE - Adj #2 Doveridge Close	OLTON
ULVERLEY CRESCENT / jnc Ulverley Green Rd	OLTON
WARWICK GROVE - Next to #1 on grass	OLTON
WELLINGTON GROVE OPP 6 ON GRASS ISLAND	OLTON
WESTHILL CLOSE O/S No 1	OLTON
WOODSHIRES ROAD - opp #8 near verge	OLTON
WROXALL ROAD BTWN 15 & 17	OLTON
EASTCOTE CLOSE o/s Blossomfield Infant School	SHIRLEY EAST
ELIZABETH GROVE - O/S Elizabeth House	SHIRLEY EAST
ELIZABETH GROVE - O/S No 12	SHIRLEY EAST
MOORLANDS DRIVE OPP JNC FIELDON CLOSE	SHIRLEY EAST
CLIFTON CRESCENT o/s Widney Junior School	SHIRLEY SOUTH
COOMBE ROAD o/s Shirley Heath Junior School	SHIRLEY SOUTH
DRAYTON ROAD - Opp Drayton House	SHIRLEY SOUTH

FALSTAFF ROAD O/S 16-18 ON BEND	SHIRLEY SOUTH
HASLUCKS GREEN LANE / SANSOME ROAD	SHIRLEY SOUTH
HAWKESBURY ROAD JUNC NEVILLE ROAD O/S 2	SHIRLEY SOUTH
HUNSCOTE CLOSE JNC HASLUCKS GREEN ROAD MADAMS HILL ROAD JNC BROWLEY ROAD	SHIRLEY SOUTH SHIRLEY SOUTH
NEVILLE ROAD Spur - Opp #81	SHIRLEY SOUTH
NORTHLAND ROAD O/S CRANMORE INFANT SCHOOL	SHIRLEY SOUTH
RAVENSWOOD DRIVE -On footpath/grass by No 23	SHIRLEY SOUTH
WOODLOES ROAD - Entrance to path opp #49	SHIRLEY SOUTH
BROOK CLOSE JUNC GREEN LANE	SHIRLEY WEST
COLEBROOK ROAD -near shops by fence	SHIRLEY WEST
CORLEY CLOSE JUNC MAPPLEBOROUGH ROAD	SHIRLEY WEST
COTON GROVE - Adj #20	SHIRLEY WEST
COTON GROVE - o/s#47	SHIRLEY WEST
DELRENE RD JNC DUNARD RD	SHIRLEY WEST
HALIFAX ROAD o/s St James Junior School	SHIRLEY WEST
HASLUCKS GREEN ROAD JNC NEWBOROUGH ROAD	SHIRLEY WEST
MAPPLEBOROUGH RD END OF CUL DE SAC ADJ No 46	SHIRLEY WEST
MAPPLEBOROUGH ROAD O/S No 1 JNC GREEN LANE	SHIRLEY WEST
MIDDLETON ROAD - Adj #88	SHIRLEY WEST
MOUNTFORD ROAD - Adj #16	SHIRLEY WEST
MYTON DRIVE - Adj #94 & 96	SHIRLEY WEST
NAVENBY CLOSE JNC PEARTREE CRESCENT	SHIRLEY WEST
NETHERCOTE GARDENS - Junc with Priory Road	SHIRLEY WEST
PETERBROOK ROAD on cul de sac by 298	SHIRLEY WEST
STONEFORD ROAD O/S HASLUCKS GREEN SCHOOL	SHIRLEY WEST
STRATFORD ROAD/STANTON ROAD	SHIRLEY WEST
WISEACRE CROFT OPP No 47	SHIRLEY WEST
WISHAW CLOSE - On Hammer Head	SHIRLEY WEST
ALSTON CLOSE ADJ No 1	SILHILL
AVENBURY DRIVE JNC MARSH LANE- In front of #2	SILHILL
HERMITAGE ROAD S/r- Adj #18 by phone	SILHILL
LINKS DRIVE – Adj #46	SILHILL
LINKS DRIVE – In front of #53	SILHILL
LODE LANE O/S LEARNING & DEVELOPMENT CENTRE	SILHILL
MANOR RD JNC WARWICK RD	SILHILL
MARSH LANE JNC WARWICK ROAD ON SPLITTER I'LND	SILHILL
MOAT LANE – Entrance Lode Heath Allotments	SILHILL
RATCLIFFE ROAD -Adj No.269 Lode Lane	SILHILL
SIDE OF ENTRANCE TO TOUCHWOOD/LIBRARY	SILHILL
SILHALL ROAD - Jnc Warwick Road next to cable box	SILHILL
YEW TREE LANE - In front of No49	SILHILL
SCHOOL CLOSE o/s Kingshurst Junior School BURTONS WAY OS SMITHSWOOD COMMUNITY PRIMARY SCHOOL	SMITHS WOOD SMITHSWOOD
23 3.13 33 3 1101100B 00WW01411111WW1111 00H00E	J 11 10 VV 00 D

AUSTCLIFF DRIVE RBT - Adj #32	ST ALPHEGE
CHELTONDALE ROAD RBT - In front of #32	ST ALPHEGE
CHERRYWOOD CRESCENT - Junc with Libbards Way	ST ALPHEGE
CHURCH HILL ROAD - Footpath Adj to Council Offices	ST ALPHEGE
COUNCIL OFFICES COMPLEX - Access Road	ST ALPHEGE
GOLDEN JUBILEE GARDENS - Footpath to Touchwood	ST ALPHEGE
HALSTEAD GROVE Nr No 9	ST ALPHEGE
HOLLYBERRY AVENUE JNC SPILLSBURY CROFT	ST ALPHEGE
HOMER ROAD - Opp Junc of Herbert Road	ST ALPHEGE
KINSHAM DRIVE ADJ 40	ST ALPHEGE
MAYTHORN GROVE ADJ NO 2	ST ALPHEGE
PROSPECT LANE O/S SHOPS	ST ALPHEGE
SAND HILLS CRESCENT JNC MARTLEY CROFT	ST ALPHEGE
SEVINGTON CLOSE OPP 21	ST ALPHEGE
STREETSBROOK RD Service Rd - Outside Sub Station	ST ALPHEGE
THE SPINNEY - adj 1	ST ALPHEGE
WHITEFIELDS ROAD JNC CHURCH HILL ROAD	ST ALPHEGE
WILLOUGHBY DRIVE OPP No 4	ST ALPHEGE

Total = 266 Bins

